MINUTES OF MEETING OF BOARD OF DIRECTORS JUNE 16, 2021

50 00 00

THE STATE OF TEXAS COUNTY OF HARRIS HARRIS COUNTY MUNICIPAL UTILITY DISTRICT NO. 132

The Board of Directors (the "*Board*") of Harris County Municipal Utility District No. 132 (the "*District*") convened for its special session on June 16, 2021 at 3:00 p.m. via videoconference and teleconference in compliance with guidelines promulgated by the Texas Attorney General for use during the COVID-19 statewide disaster in connection with the temporary suspension of certain provisions of the Open Meetings Laws approved by the Office of the Governor of Texas. The President conducted a roll call of the directors named below:

Tim Stine, President Don House, Vice President Jerrel Holder, Secretary Michael Whitaker, Assistant Secretary Gregg Mielke, Assistant Secretary

All directors were present except Director Holder, thus constituting a quorum. The President determined the following additional persons were present: Mr. Nick Bailey of BGE, Inc. ("BGE"), engineers for the District; Ms. Lina Loaiza of Bob Leared Interests, Tax Assessor and Collector for the District; Ms. Wendi Devita of Myrtle Cruz, Inc.("MCI"), bookkeepers for the District; Mr. Allen Jenkins and Mr. Robert Miller of Inframark ("Inframark"), operator of the District's facilities; and Ms. Kathleen Ellison and Ms. Jane Maher of Norton Rose Fulbright US LLP ("NRF"), attorneys for the District.

Pursuant to Section 551.054, Texas Gov't Code, as modified by the temporary suspension of certain provisions thereof, notice of the meeting was posted on the District's website within the time limits prescribed by law. A certificate of such posting is attached hereto as *Exhibit A*. The agenda packet was posted on the website as items became available in compliance with the guidelines issued by the Texas Attorney General.

Call to Order. The President called the meeting to order. He noted that the meeting was being held by videoconference and teleconference in accordance with federal, state and county directives to slow the spread of COVID-19 by avoiding meetings that bring people together. He said the notice of the meeting included a toll-free dial-in number for members of the public to call so they can hear the meeting and address the Board. He noted that the meeting was being recorded and a recording would be available upon public request. The President then set out guidelines for the conduct of the meeting. He asked each speaker to identify themselves before speaking. He then proceeded with the meeting business:

1. **Public Comments**. There were no public comments.

2. **Minutes.** Proposed minutes of the meeting of May 20, 2021, previously distributed to the Board, were presented for approval. Upon motion by Director Mielke, seconded by Director

House, after full discussion and the question being put to the Board, the Board voted unanimously to approve the minutes of the meeting of May 20, 2021, as presented.

3. **Review Tax Collector's Report and authorize payment of certain bills.** The President recognized Ms. Loaiza, who presented the Tax Assessor and Collector's Report, previously distributed to the Board, a copy of which is attached hereto as *Exhibit B*. She reported that 99.47% of the District's 2019 taxes and 98.40% of the District's 2020 taxes had been collected as of May 31, 2021.

Upon motion by Director House, seconded by Director Whitaker, after full discussion and the question being put to the Board, the Board voted unanimously to approve the Tax Assessor and Collector's Report and to authorize payment of check numbers 1661 through 1672 from the Tax Account to the persons, in the amounts, for the purposes stated in the report.

4. **Review Bookkeeper's Report, authorize payment of bills and approve Investment Report.** The President recognized Ms. Devita, who presented the Bookkeeper's Report, the Investment Report, and the Deposit Collateral Report, a copy of which is attached hereto as *Exhibit C.*

Upon motion by Director House, seconded by Director Mielke, after full discussion and the question being put to the Board, the Board voted unanimously to accept the Bookkeeper's Report and to authorize payment of check numbers 11100 through 11139 from the Operating Account to the persons, in the amounts, and for the purposes stated therein.

5. **Review Operations Report and authorize District maintenance and termination of delinquent account.** The President recognized Mr. Jenkins, who reviewed the Operations Report for May 2021, a copy of which is attached as *Exhibit D*. He reported a 90.30% accountability for the period April 29, 2021 through May 28, 2021.

Mr. Jenkins reviewed the Major Maintenance Summary for May 2021.

Mr. Jenkins reported on the motor rebuild for the generator at Lift Station No. 1. He stated that the pistons for the Cummins generator were shipped and should arrive by next week.

Mr. Jenkins reviewed the Water Accountability Historical Report and stated that he would verify if 4,000,000 gallons of water were used in the FM 1960 water main relocation project by the State's contractors. Discussion ensued.

Mr. Jenkins reviewed the delinquent statistics. He reported that 81 letters were mailed, 33 delinquent tags were hung, and that four accounts were disconnected for non-payment. He requested authorization to turn three accounts totaling \$519.21 over to Collections Unlimited of Texas.

Discussion ensued regarding the waterline replacement along Atascocita Shores Drive. Upon inquiry from Director Mielke, Mr. Bailey stated that the contractor has to pile dirt in people's yards because under new Harris County regulations he can no longer use the street. Mr. Bailey said the BGE field inspector was talking to residents.

Upon motion by Director Mielke, seconded by Director Whitaker, after full discussion and the question being put to the Board, the Board voted unanimously to approve the Operations Report, approve termination of the delinquent accounts in accordance with the Rate Order, and to turn three accounts totaling \$519.21 over to Collections Unlimited of Texas.

6. **Review Engineer's Report, authorize necessary capital projects and authorize capacity commitments.** The President recognized Mr. Bailey, who presented to and reviewed with the Board the Engineer's Report, a copy of which is attached hereto as *Exhibit E*.

Mr. Bailey stated that BGE will begin performing the annual tank inspections this summer. He also stated that BGE is moving forward on the design of the rehabilitation of the Water Plant No. 2 Welded Ground Storage Tank and Water Plant No. 1 Hydropneumatic Tank No. 2.

Mr. Bailey reported on the Waterline Replacement, Phase 2 and stated that the contractor, Android Construction Services, LLC, continues the waterline installation on Atascocita Shores Drive. He presented Pay Estimate No. 2 in the amount of \$66,228.20 for the Board's approval.

Mr. Baily reported on the Waterline Replacement, Phase 3 and stated that BGE submitted the construction plans to Harris County and the City of Houston for review.

Mr. Bailey stated that the contractor for the Rehabilitation of Lift Station Nos. 2 and 3, T. Gray Utility & Rehab, has started the bypass pumping at Lift Station No. 3 and is moving forward with the rehabilitation work, including replacement of the control panel.

Mr. Bailey reported on the Auxiliary Generator at Lift Station No. 1 and stated that BGE is still holding the bids received on March 31, 2021, with the lowest bid submitted by C.F. McDonald Electric in the amount of \$278,469. He noted that the scope includes a new natural gas generator and automatic transfer switch, as well as removal and replacement of the concrete pad.

Mr. Bailey reviewed the list of areas for potential drainage improvements. He stated that BGE is moving forward with the advertising for bids for the drainage improvements involving swales across Point Holes 8 and 9, which will help take flow out of the Sunny Shores drainage system. He noted that the improvements would require removal of trees at a couple of locations, and that BGE would need to coordinate with the golf course. He stated that the Board can also consider making improvements to the downstream areas, including cleaning out and mowing the channel east of Point Hole 2, and upsizing the culvert pipe at the golf cart crossing to its south.

Mr. Bailey reported on the Storm Sewer on Kings River Point and stated that WadeCon, LLC performed their investigation last month on the outfall pipe into the lake. He stated that WadeCon's opinion is that the bottom of the corrugated metal outfall pipe has eroded and should be replaced. He stated that BGE will confirm that this would cause the issue being reported, which mostly consists of sinkholes above the outfall pipe near the manhole.

Mr. Bailey reported on the golf course at Spoonwood Drive and Atascocita Shores and stated that Stuckey's mobilized last week to start the work on the east side, Pinehurst Hole 6, and the west side, Pinehurst Hole 7, of Spoonwood as previously approved. He stated that the golf course has removed the dead trees along the berm behind the Pinehurst Hole 6 green.

Mr. Bailey reported on Shores Hole Nos. 4 & 5 and stated that Stuckey's previously provided a proposal in the amount of \$3,176.24 for the removal of a line of trees and vegetation along both sides of Shores Hole No. 5, behind the houses on the east side of Kings Crown Ct. He noted that Director House has expressed concern about the drainage around the pond and existing inlet to its east during heavy rainfall events. He noted that the inlet drains to the east, to Tamarron Drive, through a 30-inch storm sewer pipe, which has limited capacity. Discussion ensued. He stated that he can coordinate with Inframark to televise the storm sewer pipe.

The President said that he is not satisfied with Stuckey's maintenance of the water plant and lift station. Mr. Bailey said he would follow up.

Mr. Bailey discussed the American Water Infrastructure Act ("AWIA"). He stated that BGE will certify to the Environmental Protection Agency completion of the Risk and Resilience Assessment by the June 30th deadline.

Upon motion by Director House, seconded by Director Whitaker, after full discussion and the question being put to the Board, the Board voted unanimously to: (1) approve the Engineer's Report and (2) approve Pay Estimate No. 2 to Android Construction Services, LLC in the amount of \$66,228.20.

7. **Consider FM 1960 Widening issues, including hook up of new meters.** Mr. Bailey provided an update on the FM 1960 widening. He stated that BGE and Inframark met with Wendy's and Taco Bell on the South side of FM 1960 to discuss extending the District's line to a median with new meters with the line then splitting into two, with one line going to Wendy's and one to Taco Bell. He noted that the lines from the meter to the buildings are the responsibility of Taco Bell and Wendy's. He noted that Taco Bell is moving forward with the relocation and that Wendy's is coordinating with the property owner.

Mr. Bailey discussed the other meters that need to be moved for Burger King, McDonalds and Panda Express. He stated that McDonalds has their own contractor and might reroute their line from the new 16-inch line. He also stated that BGE will place new meters outside of the Texas Department of Transportation right-of-way off of Town Center, which Burger King will tie into. He noted that Panda Express will be more complicated, as the building is further away from Town Center Boulevard. He noted that BGE and Inframark are coordinating a site meeting with Panda Express.

Mr. Bailey said there were some unidentified lines tied into the water line on FM 1960 which are probably fire lines. He said fire lines are not required to be metered. Discussion ensued regarding the District's accountability and the need to identify what those lines serve. The Board directed Mr. Bailey and Mr. Jenkins to work on identifying the lines.

8. Discuss and take action in connection with District communications and website. There was no report.

9. **Other director and consultant reports.** There was no report.

10. **Discuss meeting location and take appropriate action.** It was the consensus of the Board to hold the next meeting on July 15, 2021 via videoconference.

THERE BEING NO FURTHER BUSINESS TO COME BEFORE THE BOARD, the meeting was adjourned.

* * *

The above and foregoing minutes were passed and approved by the Board of Directors on July 15, 2021.

President, Board of Directors

ATTEST:

Secretary, Board of Directors



51185953.2

6

HARRIS COUNTY MUNICIPAL UTILITY DISTRICT NO. 132 <u>NOTICE</u>

In light of the Office of the Governor's statewide disaster declaration related to the spread of the COVID-19 virus, and the temporary suspension by the Texas Attorney General of certain provisions of the Texas Open Meetings Act to allow telephonic or videoconference meetings without requiring a physical meeting location open to the public, take notice that the Board of Directors of Harris County Municipal Utility District No. 132 will meet in special session, <u>via videoconference at 3:00 p.m. on Wednesday, June 16, 2021</u>. Meeting documents can be found at <u>https://www.hcmud132.com/.</u>

VIDEOCONFERENCE MEETING. You can join by computer or any smart device with the Zoom app. Join Zoom Meeting:

https://nortonrosefulbright.zoom.us/j/99587469855

If you decide not to use the Zoom app you can use the dial-in information below to connect by voice with any phone.

At such meeting, the Board will consider and act on the following matters:

- 1. Receive comments from the public (3 minutes maximum per person);
- 2. Approve minutes of meeting of May 20, 2021;
- 3. Approve Tax Assessor and Collector's Report and authorize payment of bills;
- 4. Approve Bookkeeper's Report, authorize payment of bills, review investment report and any necessary changes;
- 5. Approve Operations Report and authorize District maintenance and termination of delinquent accounts;
- 6. Approve Engineer's Report, authorize necessary capital projects, and authorize capacity commitments;
- 7. Consider FM 1960 Widening issues, including hook up of new meters;
- 8. Discuss and take action in connection with District communications and website;
- 9. Other director and consultant reports;
- 10. Discuss meeting location and time and take appropriate action, and such other matters as may properly come before it.



If, during the course of the meeting covered by this Notice, the Board should determine that a closed or executive session of the Board should be held or is required in relation to any agenda item included in this Notice, then such closed or executive meeting or session, as authorized by the Texas Open Meetings Act, will be held by the Board at the date, hour, and place given in this Notice concerning any and all subjects for any and all purposes permitted by Sections 551.071-551.084 of the Texas Government Code and the Texas Open Meetings Act, including, but not limited to, Section 551.071 - for the purpose of a private consultation with the Board's attorney on any or all subjects or matters authorized by law.

Persons with disabilities who plan to attend this meeting and would like to request auxiliary aids or services are requested to contact the District's paralegal at (713) 651-5589 at least three business days prior to the meeting so that appropriate arrangements can be made.

Exhibit A

Maher, Jane

From: Sent: To: Cc: Subject: The Texas Network <support@texasnetwork.com> Thursday, June 10, 2021 8:50 PM Maher, Jane Russell Lambert RE: HCMUD No. 132 June Posting

Updated. https://www.hcmud132.com/meetings/index.html

--Thank you!

The Texas Network support@texasnetwork.com <u>https://texasnetwork.com</u>

From: Maher, Jane <jane.maher@nortonrosefulbright.com>
Sent: Thursday, June 10, 2021 11:37 AM
To: The Texas Network <support@texasnetwork.com>
Cc: Russell Lambert <russ@texasnetwork.com>
Subject: HCMUD No. 132 June Posting

Hi Russ,

Please post the attached documents to the website and return the COP at your earliest convenience.

Thanks,

Jane Maher | Senior Paralegal Norton Rose Fulbright US LLP 1301 McKinney, Suite 5100, Houston, Texas 77010-3095, United States Tel +1 713 651 5589 | Fax +1 713 651 5246 jane.maher@nortonrosefulbright.com

NORTON ROSE FULBRIGHT

Law around the world nortonrosefulbright.com

CONFIDENTIALITY NOTICE: This email, including any attachments, is confidential and may be privileged. If you are not the intended recipient please notify the sender immediately, and please delete it; you should not copy it or use it for any purpose or disclose its contents to any other person. Norton Rose Fulbright entities reserve the right to monitor all email communications through their networks.

Norton Rose Fulbright Australia, Norton Rose Fulbright LLP, Norton Rose Fulbright Canada LLP, Norton Rose Fulbright South Africa Inc and Norton Rose Fulbright US LLP are separate legal entities and all of them are members of Norton Rose Fulbright Verein, a Swiss verein. Norton Rose Fulbright Verein helps coordinate the activities of the members but

does not itself provide legal services to clients. Details of each entity, with certain regulatory information, are available at nortonrosefulbright.com.

HARRIS COUNTY M.U.D. #132 TAX ASSESSOR/COLLECTOR'S REPORT

5/31/2021

Taxes Receivable: 8/31/2020	\$	54,487.60		
Reserve for Uncollectable	s (33,280.48)	
Adjustments	-	97.93	\$	21,305.05
Original 2020 Tax Levy	\$	492,333.63		
Adjustments	-	85,347.65		577,681.28
Total Taxes Receivable			\$	598,986.33
Prior Years Taxes Collect	ed \$	5,694.43		
2020 Taxes Collected (9	8.4%)	568,883.33		574,577.76
Taxes Receivable at:5/31/2021			\$	24,408.57
2020 Receivables:				
Debt Service				
Maintenance		8,786.25		
bob l	eared int	erests		
11111 Katy Freeway, Suite 7 Houston, Texas 77079-2197	25			932-9011 932-1150

	:	Month of 5/2021	Fiscal to Date 6/01/2020 - 5/31/2021
Beginning Cash Balance	\$	68,022.99	33,636.22
Receipts:			
Current & Prior Years Taxes Penalty & Interest Additional Collection Penalty Stale Dated Checks Bankruptcy Interest Tax Certificates Overpayments NSF Fee Collected Funds Pending Certification Erroneous Payment		514.76 212.63 90.14	566,509.08 2,999.17 1,858.63 786.51 5.81 10.00 1,399.32 30.00 2.09 116.09
Refund - due to adjustments Unpaid Account		1,165.72	16,634.94 184.85
Rendition Penalty Refund Rendition Penalty		.30	145.13 5.29
TOTAL RECEIPTS	\$	1,983.55	590,686.91
Disbursements:			
Atty's Fees, Delq. collection CAD Quarterly Assessment Publications, Legal Notice		233.02	1,669.76 4,213.00 850.90
Refund - due to adjustments Refund - due to overpayments Refund - erroneous payments Tax A/C Bond Premium		491.38	19,631.08 1,397.52 116.09 400.00
Transfer to General Fund Tax Assessor/Collector Fee Unpaid Account		2,245.45	495,000.00 26,865.60 184.85
Bank Charge Rendition Penalty CAD Portion Computer Cost		25.90	684.35 10.05 70.25
Postage Tax Certificates		325.06 10.00	3,535.66 40.00
Audit Preparation NSF Fee to BLI Additional Services - BLI Records Maintenance Copies Envelopes - Original Stmts Duplicate Statements Supp/Corr/Name Chgs Envelopes		30.00	200.00 30.00 325.00 120.00 448.69 371.70 10.00 207.30
Envelopes - Feb Delinq Stmts Envelopes - May Del Stmts Tax Lien Transfers Check Cost Delinquent Report Assistance Exemption Assistance Positive Pay SB 2 Compliance		155.00 150.00 25.00	88.20 54.30 25.00 128.10 620.00 150.00 300.00 260.00
TOTAL DISBURSEMENTS	(\$	3,690.81)	(558,007.40)
CASH BALANCE AT: 5/31/2021	\$	66,315.73	66,315.73

Disbursements for month of June, 2021

Check@	Payee	Description	Amount
1661	PBFCM	Atty's Fees, Delq. collection	\$ 153.07
1662	HCAD	CAD Quarterly Assessment	1,034.00
1663	Chick Fil A Inc	Refund - due to adjustments	166.90
1664	Thompson Sean	Refund - due to adjustments	130.04
1665	Michel Thomas Joseph & Megan	Refund - due to adjustments	60.79
1666	Evans Russell Duane	Refund - due to adjustments	35.20
1667	Fecsko Michael	Refund - due to adjustments	73.98
1668	Brown Michele Lynn	Refund - due to adjustments	35.20
1669	McCoy Jennifer M & Ricky	Refund - due to adjustments	47.37
1670	Kohl's Store #1236	Refund - due to adjustments	616.24
1671	HCAD	Rendition Penalty CAD Portion	7.24
1672	Bob Leared	Tax Assessor/Collector Fee	 2,690.85
TOTAL DIS	BURSEMENTS		\$ 5,050.88
Remaining	g Cash Balance		\$ 61,264.85

Wells Fargo Bank, N.A.

HISTORICAL COLLECTIONS DATA

Year	Collections Month Of 5/2021	Adjustments To Collections 5/2021	Total Tax Collections at 5/31/2021	Total Taxes Receivable at 5/31/2021	Collection Percentage
2020 2019 2018 2017 2016 2015 2014 2013 2012 2010 2008 2007 2006 2005 2004 2003 2000 2000 2000 2000 2000 2000	1,213.51 334.48 3.36 3.91 9.13	566.15- 599.57-	568, 883. 33 559, 735. 41 531, 147. 94 566, 387. 77 567, 730. 82 577, 186. 33 596, 268. 19 592, 701. 33 698, 937. 26 987, 519. 33 1, 454, 093. 59 1, 522, 906. 66 1, 474, 164. 14 1, 439, 191. 03 1, 280, 418. 91 1, 774, 756. 21 2, 007, 456. 15 1, 898, 821. 26 1, 765, 848. 46 1, 702, 889. 94 1, 606, 559. 30 1, 508, 261. 67 1, 418, 394. 68 1, 439, 047. 38 1, 404, 559. 60 1, 351, 231. 35 1, 272, 691. 77 1, 18, 809. 31 1, 064, 724. 10 1, 010, 235. 99 1, 084, 280. 96 1, 084, 794. 90 1, 157, 367. 54 1, 158, 289. 16 970, 629. 19		98.479 99.469 99.745 99.850 99.850 99.915 99.943 99.945 99.943 99.945 99.945 99.947 99.946 99.947 99.946 99.957 99.952 99.959 99.959 99.959 99.988 99.980 90.990 90.900 90.9
	(Percentage o	of collections same	period last year	98.064)

HISTORICAL TAX DATA

Year	Taxable Value	SR/CR	Tax Rate	Adjustments	Reserve for Uncollectibles	Adjusted Levy
2020	656,456,151	09/09	.088000	85,347.65	11.70	577,669.58
2019	625,250,301	21/21	.090000	71,935.87		562,725.12
2018	591,674,872	32/32	.090000	36,134.64	3.24	532,504.30
2017	601,656,888	36/36	.094300	21,464.44	122.08	567,240.29
2016	591,750,572	49 / 49	.096100	23,871.57	304.60	568,367.82
2015	564,467,611	45 / 45	.102400	50,466.59	336.75	577,677.97
2014	523,571,842	51/51	.114000	68,403.31	266.62	596,605.30
2013	474,682,503	63/63	.125000	44,328.86	324.17	593,030.14
2012	451,286,318	56/56	.155000	40,300.52	274.77	699,219.14
2011	449,659,888	78 / 78	.220000	131,465.45	1,166.21	988,085.81
2010	434,510,941	01/56	.335000	114,475.12	655.83	1,454,956.19
2009	454,980,097	01/51	.335000	132,656.05	464.49	1,523,719.08
2008	440,463,925	02/67	.335000	165,583.65	595.67	1,474,958.67
2007	411,626,399	01/10	.350000	137,381.75	882.02	1,439,810.98
2006	366,374,335	01/82	.350000	186,042.05	1,273.32	1,281,037.50
2005	386,345,294	01/73	.460000	149,733.52	1,744.16	1,775,444.49
2004	358,713,310	01/39	.560000	196,911.56	1,173.77	2,007,620.79
2003	339,570,610	04/35	.560000	257,924.17	1,987.94	1,899,607.50
2002	304,739,010	07/35	.580000	238,424.45	1,467.17	1,766,018.98
2001	284,211,440	16/39	.600000	137,823.36	2,202.30	1,703,066.34
2000	247,644,090	15/40	.650000	137,047.67	2,936.99	1,606,750.40
1999	223,008,520	11/34	.677500	157,458.98	2,457.95	1,508,460.86
1998	206,110,430	32 / 32	.690000	111,247.62	3,564.55	1,418,597.54
1997	199,883,920	00 / 00	.720520	68,339.32	944.39	1,439,259.21
1996	188,360,160	00 / 00	.746000	99,171.01	387.62	1,404,778.92
1995	177,642,980	00 / 00	.761000	66,551.99	408.58	1,351,455.08
1994	174,220,060	00 / 00	.731000	18,255.63	634.49	1,272,906.68
1993	165,026,400	00 / 00	.722400	1,074.65	1,261.79	1,190,839.97
1992	155,553,340	00 / 00	.720000	197.21	962.10	1,119,020.99
1991	157,621,010	00 / 00	.679000	199.63	1,608.93	1,064,923.73
1990	155,659,125	00/00	.650000	100 (1	1,547.84	1,010,235.99
1989	159,958,894	16/16	.650000	498.61-	952.63	1,038,281.57
1988	155,029,730	18/18	.700000	620.55-	306.60	1,084,280.96
1987	155,113,920	00 / 00	.700000	953.33-	49.21	1,084,794.90
1986	165,338,220	00 / 00	.700000			1,157,367.54
1985	165,469,880	00 / 00	.700000			1,158,289.16
1984	138,661,313	00/00	.700000			970,629.19

TAX RATE COMPONENTS

Year	Debt Service Rate	Debt Service Levy	Maintenance Rate	Maintenance Levy
2020			.088000	577,669.58
2019			.090000	562,725.12
2018			.090000	532,504.30
2017	.009100	54,738.97	.085200	512,501.32
2016	.009600	56,777.61	.086500	511,590.21
2015	.015900	89,698.02	.086500	487,979.95
2014	.027500	143,917.96	.086500	452,687.34
2013	.030000	142,327.23	.095000	450,702.91
2012	.060000	270,665.49	.095000	428,553.65
2011	.125000	561,412.37	.095000	426,673.44
2010	.240000	1,042,356.66	.095000	412,599.53
2009	.240000	1,091,619.62	.095000	432,099.46
2008	.240000	1,056,686.79	.095000	418,271.88
2007	.250000	1,028,436.39	.100000	411,374.59
2006	.250000	915,026.77	.100000	366,010.73
2005	.360000	1,389,478.30	.100000	385,966.19
2004	.400000	1,434,014.82	.160000	573,605.97
2003	.400000	1,356,862.47	.160000	542,745.03
2002	.400000	1,217,944.17	.180000	548,074.81
2001	.510000	1,447,606.39	.090000	255,459.95
2000	.610000	1,507,873.39	.040000	98,877.01
1999	.637500	1,419,400.43	.040000	89,060.43
1998	.650000	1,336,360.02	.040000	82,237.52
1997	.680000	1,358,319.30	.040520	80,939.91
1996	.710000	1,336,987.94	.036000	67,790.98
1995	.727000	1,291,074.63	.034000	60,380.45
1994	.697000	1,213,701.75	.034000	59,204.93
1993	.690000	1,137,430.20	.032400	53,409.77
1992	.690000	1,072,395.08	.030000	46,625.91
1991	.649000	1,017,872.63	.030000	47,051.10
1990	.620000	963,609.76	.030000	46,626.23
1989	.620000	990,360.93	.030000	47,920.64
1988	.670000	1,037,811.82	.030000	46,469.14
1987	.670000	1,038,303.74	.030000	46,491.16
1986	.670000	1,107,766.12	.030000	49,601.42
1985	.670000	1,108,648.25	.030000	49,640.91
1984	.670000	929,030.84	.030000	41,598.35

Notes:

- \$1165.72 REPORTED AS TAXES COLLECTED ON PREVIOUS REPORTS. TRANSFERRED TO REFUND OF ADJUSTMENTS DUE TO CAD C/R #21, 9. MULTIPLE ACCOUNTS 2019 599.57 2020 566.15
- \$ 116.09 REPORTED AS AN ERRONEOUS PAYMENT ISSUED LAST MONTH. ADDED TO TAXES COLLECTED IN RECEIPTS THIS MONTH.

Tax Exemptions:	2020	2019	2018
Homestead	.200	.200	.200
Over 65	40,000	40,000	40,000
Disabled	100,000	100,000	40,000

Last Bond Premium Paid:

Payee	Date of Check	Amount
McDonald & Wessendorff	12/17/2020	400.00
01/24/2021 - 01/24/2022		

Adjustment Summary:		2020		
10/2020	/	CORR	001	41,849.28
11/2020	/	CORR	003	37,288.73
12/2020	/	CORR	004	6,068.60
1/2021	/	CORR	005	4,025.67
2/2021	/	CORR	006	27.67-
3/2021	/	CORR	007	3,342.60-
4/2021	/	CORR	008	50.90
5/2021	/	CORR	009	565.26-
TOTAL				85,347.65

HARRIS COUNTY M.U.D. #132 Homestead Payment Plans

Account no.	Tax <u>Year</u>	Last Payment <u>Amount</u>	Last Payment <u>Date</u>	Balance <u>Due</u>
*Total Count	= 0			
(I) - BLI Contr	act (A) -	- Delinquent	Attorney	Contract

Standard Payment Plans

		Last	Last	
	Tax	Payment	Payment	Balance
Account no.	Year	Amount	Date	Due

*Total Count 0



3401 Louisiana St, STE 400 .Houston, Tx 77002-9552 . (713)759-1368 . fax 759-1264 . email first_last@mcruz.com

HARRIS CO. MUD # 132

Cash Report for Meeting of June 16th, 2021

GENERAL OPERATING FUND (1620P) : BBVA BANK XXX3314 (:

Previous cash balance, May 20th, 2021	138,317.99
<pre>plus: 1150: water & sewer revenue. plus: 2161: customer meter deposits. plus: 4120: reconnection fees. plus: 4202: inspection fees. plus: 4300: reg wtr auth revenue. plus: 4330: penalties & interest-svc accts. plus: 05/01 interest. plus: 05/07 City of Houston Feb. sales tax. plus: 05/07 void ck #11083-Stuckey's already paid. plus: 05/25 webber ck #115753. plus: 06/02 HC MUD #153 ck #9414 Mar. LS Exp. plus: 06/15 transfer from TexStar.</pre>	2,435.60 83,157.11 1,847.51 9.11
Total Deposits :	444,758.92
less: 04/16 deposit correction less: 05/15 service charge less: 05/31 4 returned payments	0.02 9.11 548.50
less checks completed at or after last meeting : 11071 Hudson; @ 5 locations 11096 WHCRWA; May billing 6328 19441 W Lake Hous 45,491.70 6328 8502 Rebawood 62,200.05	7,122.31 107,691.75
11097 CenterPoint Energy; 4/23-5/24 @ 5 locations 6352 7603 Kings River 26.12 6352 8502 Rebawood 34.20 6352 8411 FM 1960 22.01 6352 19441 W Lake Hous 20.33 6352 19441 W Lake Hous 20.33	126.46
11098 Hudson Energy; @ 5 locations 11099 Wadecon, LLC; Est #1 Drainage Imp	16,820.41 4,000.00
Beginning cash balance, June 16th, 2021	446,758.35
less checks to be presented at this meeting : 11100 Tim Stine; 05/20,5/18,4/16 director fees 6310 regular meeting 150.00 6310 AJOB mtg 5/18 150.00 6514 payroll taxes 34.42- 6310 4/16 AWBD 150.00	415.58
0 0 0 0 0 0 0 0 0 0 0 0 0 0 0	138.53
11101 Don House, 03/20 diffector fees	138.53
11103 Michael Whitaker; 05/20 director fees 6310 regular meeting 150.00 6514 payroll taxes 11.47-	138.53
11104 Norton Rose Fulbright US LLP; 9495283005/008 thr 5/31 6320 legal fees 4,752.50 6320 FM1960 condemnation 1,950.00	6,702.50
11105 Myrtle Cruz, Inc.; May 2021 bookkeeping/exp 6333 bookkeeping fees 1,935.00 6340 office expenses 292.60	2,227.60
11106 Inframark LLC; 64607 Oper. May 2021	15,119.41

-1-

Exhibit C

HARRIS CO. MUD # 132

HARRIS CO. MOD # 152	
Cash Report for Meeting of June 16th, 2021	
6332 residen eq 2880 7,200.00 6332 commerl eq 528 1,487.50 6340 office expenses 1,946.91 6332 WT plants 1,500.00 6332 Lift stations 750.00 6340 delinquent notices 1,215.00 6340 confidential letters 510.00 6180 service transfers 510.00	
6235 r&m-lift station1 39,454.91 6235 r&m-lift stations 1,658.68 6235 r&m - sewer 2,398.34 6135 r&m - water 60,026.91 6135 r&m - water plant 6,111.98 6342 chemicals WP 3,126.86 6324 laboratory fees 346.50	113,124.18
6201 schedule B cost 21,374.63	37,000137
6201 schedule C cost 16,511.71 11109 BGE Inc; 210503/499/498/496/494/492/488/487/1048/1234 6322 210503 gen eng f 5,390.51 6322 210494 weir/slope 351.56 6322 210494 weir/slope 351.56 6322 210488 FM 1960 wss A 4,590.61 6322 210487 FM 1960 wss B 29,250.00 6322 210487 FM 1960 wss B 29,250.00 6322 210487 FM 1960 wss B 29,250.00 6322 210408 LS 2&3 rehab 9,600.00 6322 210496 holes 8&9 1,184.34 6322 210498 RRA/ERA AWIA 887.49 6322 21034 LS 1 generat 504.21 11110 Stuckey's LLC; 2472/2521	83,258.72
11110 Stuckey's LLC; 2472/2521 11111 AWBD; act-23600 193655 6354 stine-Smmr conf 299.00	4,798.00 299.00
11112 Texas State Comptroller; unclaimed property11113 Android Construction Services LLC; PayEst 2 wtrln rpl ph211114 Myrtle Cruz, Inc; #037 check order11115 Atascocita Lake Houston Florist, LLC; #1981 arrangement11116 Jared/Courtney Miller; 19710 Hurst Wood Dr, dep. ref2161 customer meter depos1150 less final bill43.25-	10,486.70 66,228.20 37.50 246.81 21.75
11117 KRLDS Properties LLC; 20103 Eighteenth Faireway Dr, dep ref. 2161 customer meter depos 75.00 1150 less final bill 26.00-	49.00
2161 customer meter depos 65.00 1150 less final bill 56.00-	9.00
11119 Rebecca May; 20119 Atascocita Shores Dr, dep. ref 2161 customer meter depos 65.00 1150 less final bill 56.00-	9.00
11120 Yvonne Holbrook; 20232 Sunny Shores Dr, dep. ref 2161 customer meter depos 65.00 1150 less final bill 56.00-	9.00
11121 Evelyn Patton; 20519 Riverside Pines Dr, dep. ref 2161 customer meter depos 75.00 1150 less final bill 56.00-	19.00
11122 Hermann Haas; 20522 Atascocita Shores Dr, dep. ref 2161 customer meter depos 65.00 1150 less final bill 59.45-	5.55
11123 Stephen Cernik; 20206 Atascocita Lake Dr, overpay ref 11124 Kevin King; 8406 Atascocita Lake Way, dep. ref 2161 customer meter depos 75.00 1150 less final bill 69.80-	52.00 5.20
11125 Darla Dubose; 20511 Atascocita Shores Dr, dep. ref 2161 customer meter depos 65.00 1150 less final bill 56.00-	9.00
11126 Thomas Long; 20511 Spoonwood Dr, dep. ref2161 customer meter depos75.001150 less final bill59.45-	15.55
11127 Stephens Fowler; 8735 Summit Pines Dr, dep. ref2161 customer meter depos75.00	573.50

HARRIS CO. MUD # 132

Cash Report for Meeting of June 16th, 2021	
1150 overpay 498.50	
11128 Lauren Ofarrell; 8731 Summit Pines Dr, dep. ref 2161 customer meter depos 75.00 1150 less final bill 56.00-	19.00
11129 Leonel Romero; 19602 Pine Cluster Ln, dep. ref 2161 customer meter depos 65.00 1150 less final bill 56.00-	9.00
11130 Home SFR Borrower, LLC; 19511 Atascocita ShoresDr, overpay 11131 Bridget Bundick; 8610 Pine Shores Dr, dep. ref 11132 Jen Yi Huang; 2 Kings River Ct, dep. ref 2161 customer meter depos 65.00 1150 less final bill 56.00-	14.08 75.00 9.00
11133 Jason Alford; 6815 Kingwood Glen Dr, dep. ref 2161 customer meter depos 65.00 1150 less final bill 59.45-	5.55
11134 Leslie Sample; 6819 Kingwood Glen Dr, dep. ref 2161 customer meter depos 65.00 1150 less final bill 62.90-	2.10
11135 American Homes 4 Rent; 18718 Atasca Oaks Dr, dep. ref 2161 customer meter depos 65.00 1150 less final bill 59.45-	5.55
11136 Thomas Nelson; 20615 Sunny Shores Dr, dep. ref 2161 customer meter depos 65.00 1150 overpay refund 15.59	80.59
11137 West Harris County Regional Water Authority; billing 11138 CenterPoint Energy; act @ 5 locations 11139 Hudson Energy; 5 acts	
previous cash balance 138,317.99 05/03-05/28 124 receipts 444,758.92 40 current checks < 342,243.55 > other disbursements < 136,318.56 > ending cash balance	104,514.80
TIME DEPOSIT INVESTMENTS: Texan Bank; 7/8/20 due 7/8/21 @ .65% Veritex Bank; 2/20/2021 due 8/20/2021 @0.30% Spirit of Texas; 2/22/21 due 8/22/2021 @ .20% Independent Bank; 1/6/2021 due 1/6/2022 @ .35% Austin Capital Bank; 1/6/2021 due 1/6/2022 @ .30% Allegiance Bank; 1/08/21 due 1/08/22 @.25% Wallis State Bank; 3/8/21 due 3/8/22 @ .25%	240,000.00 244,308.16 244,343.38 240,000.00 240,000.00 246,066.99 240,000.00
DEMAND DEPOSIT INVESTMENTS: BBVA Bank; MMS xxxxx0486 previous balance 30,495.11	30,495.11
Logic (Texstar); xxxxxx20016,369,776.19 previous balance 6,369,776.19 6/15 trf to check 100,000.00-	6,269,776.19
previous investments 8,094,989.83 transfers 100,000.00- ending investments	7,994,989.83
GENERAL OPERATING FUNDS AVAILABLE June 16th, 2021	\$8,099,504.63

\$8,099,504.63

Operating Budget for Fiscal Year Ending 5/31/2021 Comparison as of 6/16/2021 Recap of Revenues and Expenditures

· · · · · · · · · · · · · · · · · · ·	M	ay 2021		54110 10, 201			
						12 months	
		rrent Period		Annual		Year-to-Date	
REVENUES	Actual	Budget	Variance	Budget	Actual	Budget	Variance
Operating Revenue	317,462.77	309,500	7,963	4,320,000	4,650,066.22	4,320,000	330,066
Water Revenue	50,442.42	55,000	(4,558)	700,000	638,723.62	700,000	(61,276)
Sewer Revenue	52,016.23	55,000	(2,984)	650,000	622,987.66	650,000	(27,012)
Surface Water Conversion	83,157.11	74,500	8,657	990,000	986,611.02	990,000	(3,389)
Shared LS(#1)	1,496.15	6,500	(5,004)	78,000	83,212.89	78,000	5,213
Penalty & Interest	1,847.51	5,000	(3,152)	40,000	40,642.40	40,000	642
Maintenance Taxes	0.00	0	0	545,000	495,000.00	545,000	(50,000)
Strategic Partnership Rev	128,503.35	113,500	15,003	1,317,000	1,782,888.63	1,317,000	465,889
Miscellaneous	0.00	0	0	0	0.00	0	0
Non-Operating Revenue	2,444.71	8,500	(6,055)	111,000	150,819.36	111,000	39,819
Taps & Inspections	2,435.60	2,500	(64)	30,000	96,939.24	30,000	66,939
Interest Income	9.11	6,000	(5,991)	81,000	53,880.12	81,000	(27,120)
Miscellaneous	0.00	. 0	Ó	0	0.00	0	0
TOTAL REVENUES	319,907.48	318,000	1,907	4,431,000	4,800,885.58	4,431,000	369,886
		rrent Period		Annual	Fiend	Year-to-Date	
				Annual			
EXPENDITURES	Actual	Budget	Variance	Budget	Actual	Budget	Variance
Operating	308,691.10	257,661	(51,030)	3,302,949	3,216,086.49	3,302,949	86,863
District Management	1,130.17	2,632	1,502	62,551	51,301.45	62,551	11,250
District Consultants	27,541.55	27,505	(37)	347,560	351,318.53	347,560	(3,759)
District Operations	280,019.38	227,524	(52,495)	2,892,838	2,813,466.51	2,892,838	79,37]
Non-Operating	145,520.37	429,444	283,924	3,245,814	2,713,624.66	3,245,814	532,189
TOTAL EXPENDITURES	454,211.47	687,105	232,894	6,548,763	5,929,711.15	6,548,763	619,052
SURPLUS OR (DEFICIT)	(134,303.99)	(369,105)	234,801	(2,117,763)	(1,128,825.57)	(2,117,763)	988,937
Net Operating Income	8,771.67	51,839	(43,067)	1,017,051	1,433,979.73	1,017,051	416,929
Net Non-Operating Income	(143,075.66)	(420,944)		(3,134,814)	(2,562,805.30)	(3,134,814)	572,009
		0	indicates an unfa	worable variance			
Beginning Balance	8,233,307.82				9,207,047.20		
Net Surplus or (Deficit)	(134,303.99)				(1,128,825.57)		
Demostin Dessived					······		

June 16, 2021 report

Net Surplus or (Deficit)	(134,303.99)	(1,128,825.57)
Deposits Received	1,805.80	30,808.00
Deposits Refunded	(1,305.00)	(9,525.00)
Annual Escheat Funds	0.00	0.00
Correct fees/exp to 2020	0.00	0.00
Ending Balance	8,099,504.63	8,099,504.63
Cash Report Balance	8,099,504.63	
Customer Deposits	206,032.54	0.00
Operating Reserve	2,000,000.00	
Capital Projects Reserve	4,500,000.00	
Debt Service Reserve	0.00	
Net Funds Available	1,393,472.09	

Operating Budget for Fiscal Year Ending 5/31/2021 Comparison as of 6/16/2021 Breakout of Expenditures

						12 months	
		rrent Period		Annual		I Year-to-Date	-
	Actual	Budget	Variance	Budget	Actual	Budget	Variance
EXPENDITURES DISTRICT MANAGEMENT	1,130.17	2,632.00	1,502	62,551	51,301.45	62,551	11 250
Director Fees	900.00	1,500.00	600	17,250	12,900.00	17,250	<u> </u>
Payroll Tax	-68.83	-68.00	1	1,621	436.10	1,621	1,185
Election Expense	0.00	0.00	0	0	0.00	0	0
Travel Expenses/Registration	299.00	1,200.00	901	8,000	1,622.35	8,000	6,378
Membership Dues Insurance & Bonds	0.00 0.00	0.00 0.00	0 0	680 35,000	675.00 35,668.00	680 35,000	5
insurance & bonds	0.00	0.00	U	35,000	33,000.00	33,000	(668)
DISTRICT CONSULTANTS	27,541.55	27,505.00	(37)	347,560	351,318.53	347,560	(3,759)
Legal Fees	6,702.50	7,070.00	368	84,840	58,660.95	84,840	26,179
Auditing Fees	0.00	0.00	0	17,500	17,000.00	17,500	500
Engineering - General Financial Advisor Fees	7,966.55 0.00	7,000.00 0.00	(967) 0	84,000 0	115,444.03 0.00	84,000 0	(31,444) 0
Accounting Fees	1,935.00	1,935.00	0	23,220	23,220.00	23,220	0
Operator	10,937.50	11,500.00	563	138,000	136,993.55	138,000.00	1,006
Operator Fees - General	10,937.50	11,500.00	563	138,000	136,993.55	138,000	1,006
Operator Fees - Special	0.00	0.00	0	0	0.00	0	0
DISTRICT OPERATIONS	280,019.38	227,524.00	(52,495)	2,892,838	2,813,466.51	2,892,838	79,371
Repairs and Maintenance	69,027.23	80,000.00	10,973	960,000	678,081.25	960,000	281,919
R&M - Water Plant	6,111.98	15,000.00	8,888	180,000	94,497.76	180,000	85,502
R&M - Water Distribution	60,026.91	25,000.00	(35,027)	300,000	354,158.70	300,000	(54,159)
R&M - Sanitary Wastewater Collection R&M - Storm Water Collection General	2,398.34	30,000.00	27,602	360,000	227,767.16	360,000	132,233
R&M - General	0.00 490.00	10,000.00 0.00	10,000 (490)	120,000 0	1,148.95 508.68	120,000 0	118,851 (S09)
Atascocita Central Plant	37,886.34	37,324.00	(562)	462,888	463,540.37	462,888	(652)
Purchased Sewer Service "B"	21,374.63	19,679.00	(1,696)	236,148	237,987.07	236,148	(1,839)
Purchased Sewer Service "C"	16,511.71	17,645.00	1,133	211,740	208,055.71	211,740	3,684
Major Repairs / Adjustments	0.00	0.00	0	15,000	17,497.59	15,000	(2,498)
Shared Lift Stations LS 3,4 Bulk Water Purchased (HC153)	41,113.59 0.00	1,500.00 0.00	(39,614) 0	18,000 0	66,528.47 0.00	18,000 0	(48,528) 0
Laboratory Fees	346.50	400.00	54	4,800	6,809.60	4,800	(2,010)
Chemicals	3,126.86	3,000.00	(127)	36,000	37,437.64	36,000	(1,438)
Permits & Assessments	0.00	0.00	0	13,400	13,303.04	13,400	97
WHCRWA	107,691.75	86,500.00	(21,192)	1,163,000	1,312,826.40	1,163,000	(149,826)
Utilities Office Expense, Postage	24,069.18 4,011.12	7,800.00 4,500.00	(16,269) 489	101,000 54,000	123,754.67 47,737.82	101,000 54,000	(22,755)
District Communications	4,011.12	4,500.00	489 0	1,750	572.00	1,750	6,262 1,178
Drainage Channel Maintenenace(Stuckey)	-7,500.00	6,500.00	14,000	78,000	62,628.44	78,000	15,372
Miscellaneous	246.81	0.00	(247)	0	246.81	0	(247)
NON-OPERATING	145,520.37	429,444		3,245,814	2,713,625	3,245,814	633 100
Cost of Taps and Inspections	0.00	1,500.00	79,444	19,000	36,327.66	19,000	532,189 (17,328)
Major Projects	70,228.20	391,944.00	(4,000)	2,764,214	2,076,825.60	2,764,214	(160,824)
Weir and Slope Rebuild	4,000.00	0.00	(4,000)	0	55,900.00	0	(55,900)
132-151 Interconnects	0.00	0.00	0	0	1,682.75	0	(1,683)
WP#2 West Discharge Line	0.00	0.00	0	0	0.00 24,260.00	0 0	0
WP#2 HPT Addition Waterline Replacement Ph. 1	0.00 0.00	0.00 0.00	0 0	160,000	238,981.25	160,000	(24,260) (78,981)
Waterline Replacement Ph. 2	66,228.20	250,000.00	183,772	1,150,000	396,052.20	1,150,000	753,948
Lift Station Nos. 2 & 3 Rehab	0.00	0.00	0	320,000	0.00	320,000	320,000
WP#2 Partial Replat	0.00	0.00	0	0	0.00	0	0
FM 1960 Utility Relocation	0.00	60,000.00	60,000	472,270	904,391.10	472,270	(432,121)
Smart Meters Engineering on Major Projects	0.00 75,292.17	81,944.00 36,000.00	<i>81,944</i> (15,292)	661,944 462,600	455,558.30 600,471.40	661,944 462,600	206,386 (137,871)
Weir and Slope Rebuild	351.56	0.00	(13,292) (352)	402,000	22,838.09	402,000	(22,838)
132-151 Interconnects	0.00	0.00	0	Ō	0.00	Ō	(==,===) 0
WP#2 West Discharge Line	0.00	0.00	0	0	0.00	0	0
WP#2 HPT Addition	0.00	0.00	0	0	5,186.42	0	(5,186)
Waterline Replacement Ph. 1 Waterline Replacement Ph. 2	0.00 6,500.00	0.00 10,000.00	0 3 500	30,000 179,000	33,873.26 114,384.54	30,000 179,000	(3,873)
Lift Station Nos. 2 & 3 Rehab	9,600.00	0.00	3,500 (9,600)	58,600	41,508.51	58,600	64,615 17,091
WP#2 Partial Replat	0.00	0.00	(2,000)	3,000	3,002.40	3,000	(2)
FM 1960 Utility Relocation	33,840.61	25,000.00	(8,841)	180,000	96,279.80	180,000	83,720
Legal-FM 1960 Utility Reloc	0.00	1,000.00	0	12,000	128,288.38	12,000	0
Waterline Replacement PH 3	25,000.00	0.00	0	0	155,110.00	0	0
TOTAL EXPENDITURES	454,211.47	687,105.00	28,414	6,548,763	5,929,711.15	6,548,763	619,052

HARRIS COUNTY M.U.D. # 132 Total Actuals for year end 5/31/2021 Recap of Revenues and Expenditures

REVENUES	Actuals June	Actuals July	Actuals August	Actuals September	Actuals October	Actuals November	Actuals December	Actuals January	Actuals February	Actuals March	Actuals April	Forecast May	Total Actuals
Operating Revenue	360.465	322.565	379,049	459,131	298,683	343,185	400.096	515.628	539,912	398,672	315,219	317,463	4,650,066
Water Revenue	58,183	57,188	56,122	129,793	(1,656)	53,350	52,430	49,787	34,452	52,733	44,659	50,442	637,483
Sewer Revenue	53,004	51,287	54,573	54,014	52,774	52,141	52,292	51,083	49,165	51,279	50,598	52,016	624,228
Surface Water Conversion	87,420	87,707	103,948	99,127	91,835	92,539	81,833	68,109	57,485	72,783	60,667	83,157	986,611
Shared Lift Station (#1)	14,068	4,377	15,279	1,312	11,065	0	2,058	10,008	0	5,249	18,300	1,496	83,213
Penalty & Interest	99	0	1,097	4,947	6,414	6,456	7,244	5,159	6,018	922	440	1,848	40,642
Maintenance Taxes	0	0	0	0	0	0	40,000	190,000	245,000	10,000	10,000	0	495,000
Strategic Partnership Rev	147,691	122,006	148,030	169,938	138,251	138,698	164,239	141,481	147,791	205,706	130,555	128,503	1,782,889
Miscellaneous	0	0	0	0	0	0	0	0	0	0	0	0	0
Non-Operating Revenue	18,250	4,973	18,656	10,227	69,805	6,174	-4,618	4,684	13,607	3,177	3,439	2,445	150,819
Taps & Inspections	2,263	2,450	2,554	10,147	69,735	2,549	(5,588)	3,294	2,175	2,573	2,350	2,436	96,939
Interest Income	15,987	2,523.02	16,102	80	69	3,625	970	1,390	11,432	604	1,089	9 0	53,880
Miscellaneous	0	0	0	0	0	0	0	0	0	00	0	0	<u> </u>
TOTAL REVENUES	378,715	327,538	397,705	469,358	368,488	349,359	395,478	520,312	553.519	401,849	318,658	319,907	4,800,886
		572,703	411,829	403,330	1,044,267	324,283	309,498	143,161	273,050	636,482	, 975,630	454,211	5,929,711
TOTAL EXPENDITURES	587,411	572,703	411,029	137,104	1,044,207	524,200	000,100	,		,	,		
Beginning Balance	9.207.047	8,999,584	8,755,024	8,741,404	9,014,062	8,345,354	8,371,845	8,459,212	8,838,498	9,119,721	8,886,818	8,233,308	9,207,047
SURPLUS OR (DEFICIT)	(208,696)	(245,165)	(14,125)	272,174	(675,780)	25,076	85,980	377,151	280,468	(234,633)	(656,971)	(134,304)	(1,128,826)
Deposits Received	1,871	1,025	1,520	1,350	7,841	2.505	3,029	2,490	755	2,605	4,011	1,806	30,808
Deposits Refunded	-638	-420	-1,015	-866	-770	-1,090	-1,641	-355	0	-875	-550	-1,305	-9,525
Annual Escheat Funds	-000	0	1,010	0	0	0	0	0	0	0	0	0	0
Correct fees/exp to 2020	0	0	0	0	0	0	0	0	0	0	0	0	0
FM 1960 Utility Relocation Escrow	v	0	0	0	0	0	0	0	0	0	0	0	0
Ending Cash Report Balance	8,999,584	8,755,024	8,741,404	9,014,062	8,345,354	8,371,845	8,459,212	8,838,498	9,119,721	8,886,818	8,233,308	8,099,505	8,099,505
Ending Cash Report Balance	0,999,004	0,700,024	0,741,104	0,014,002	0,010,001	0,011,010	•,,		-,-,				
Cash Report Balance	8,999,584	8,755,024	8,741,404	9,014,062	8,345,354	8,371,845	8,459,212	8,838,498	9,119,721	8,886,818	8,233,308	8,099,505	8,099,505
Customer Deposits On File	190,083	190,083	190,083	190,083	190,083	190,083	190,083	203,800	202,420	203,395	205,485	206,033	202,420
Operating Reserve	2,000,000	2,000,000	2,000,000	2,000,000	2,000,000	2,000,000	2,000,000	2,000,000	2,000,000	2,000,000	2,000,000	2,000,000	2,000,000
Capital Projects Reserve	4,500,000	4,500,000	4,500,000	4,500,000	4,500,000	4,500,000	4,500,000	4,500,000	4,500,000	4,500,000	4,500,000	4,500,000	4,500,000
Debt Service Reserve	0	0	.,,	0	0	0	0	0	0	0	0	0	0
Net Funds Available	2,309,501	2,064,941	2,051,321	2,323,979	1,655,271	1,681,762	1,769,129	2,134,698	2,417,301	2,183,423	1,527,823	1,393,472	1,397,084
NELT UNUS AVAIIADIE	2,303,301	2,007,041	2,001,021	m,020,070	.,000,271	1,001,102	.,,	,,	,,	. ,			

HARRIS COUNTY M.U.D. # 132 Total Actuals for year end 5/31/2021 Breakout of Expenditures

	Actuals	Actuals	Actuals	Actuals	Actuals	Actuals	Actuals	Actuals	Actuals	Actuals	Actuals	Forecast	Total
EXPENDITURES	June	July	August	September	October	November	December	January	February	March	April	May	Actuals
DISTRICT MANAGEMENT	1,074	918	831	1,706	36,791	1,506	1,267	970	970	2,565	1,574	1,130	51,301
Director Fees	1,350	1,200	900	1,050	1,050	900	900	1,050	1,050	900 390	1,650 (126)	900 (69)	12,900 436
Payroll Tax Election Expense	(131) 0	(92) 0	(69) 0	476 0	(80) 0	(69) 0	367 0	(80) 0	(80) 0	390	(120)	09)	430
Travel Expenses/Registration	(145)	(190)	ő	180	153	õ	o	ō	õ	1,275	50	299	1,622
Membership Dues	o	Ó	0	0	0	675	0	0	0	0	0	0	675
Insurance & Bonds	0	0	0	0	35,668	0	0	0	0	0	0	0	35,668
DISTRICT CONSULTANTS	28,555	42,803	25,356	32,126	27,876	25,797	27,087	28,851	24,834	28,110	32,382	27,542	351,319
Legal Fees	3,863	5,062	3,675	6,051	6,141	4,007	4,007	4,663	4,227	8,148	2,113	6,703	58,661
Auditing Fees	0	14,000	0	0	0	0	3,000	0	0	0	0	0	17,000
Engineering Fees	11,097 0	10,604 0	7,731 0	13,002 0	6,808 0	8,814 0	7,200 0	11,700 0	7,902 0	7,405 0	15,214 0	7,967 0	115,444
Financial Advisor Fees Accounting Fees	1,935	1,935	1,935	1,935	1,935	1,935	1.935	1,935	1.935	1,935	1,935	1,935	23,220
Operator	11,659	11,202	12,016	11,138	12,992	11,040	10,945	10,553	10,770	10,623	13,120	10,938	136,994
Operator Fees - General	11,659	11,202	12,016	11,138	12,992	11,040	10,945	10,553	10,770	10,623	13,120	10,938	136,994
Operator Fees - Special	0	0	0	0	0	0	0	0	0	0	0	0	0
DISTRICT OPERATIONS	238,364	207,028	253,406	110,370	479,281	146,518	268,568	105,830	204,865	200,980	318,238	280,019	2,813,467
Repairs and Maintenance	78,600	32,221	62,800	48,492	54,858	74,098	39,135	51,822	57,467	44,339	65,222	69,027	678,081
R&M - Water Plant	5,963	3,624	4,926	6,202	6,794	11,544	5,773	5,644	7,523	13,158	17,234	6,112	94,498
R&M - Water Distribution	33,650 38,987	23,407 5,190	23,825 34,049	24,693 17,597	35,765 12,299	44,057 18,497	17,143 16,220	18,934 27,243	23,765 25,030	24,077 7,104	24,816 23,153	60,027 2,398	354,159 227,767
R&M - Wastewater Collection R&M - Storm Water Collection	30,907	5,190	34,049	0	12,299	10,437	10,220	21,240	1,149	7,104	20,100	2,000	1,149
R&M - General	ő	Ő	õ	0	ō	Ō	Ō	ō	0	Ō	19	490	509
Atascocita Central Plant	36,459	37,442	37,102	37,102	54,741	37,029	37,400	37,202	37,301	36,668	37,207	37,886	463,540
Purchased Sewer Service "B"	19,692	19,692	19,692	19,692	19,692	19,692	19,692	19,692	19,692	19,692	19,692	21,375	237,987
Purchased Sewer Service "C" Maior Repairs / Adjustments	16,767 0	17,750 0	17,410 0	17,410 0	17,551 17,498	17,337 0	17,708 0	17,510 0	17,609 0	16,976 0	17,515 0	16,512 0	208,056 17,498
Shared Lift Stations Operations	0	1,369	3,130	11,611	4,302	5,002	0	0	. 0	0	o	41,114	66,528
Bulk Water Purchased	õ	0	0,100	0	0	0,002	ō	Ō	0	Ō	Ō	0	0
Laboratory Fees	441	366	347	2,600	441	441	441	347	347	347	347	347	6,810
Chemicals	0	6,242	418	2,203	0	4,325	10,033	3,268	0	0	7,822	3,127	37,438
Permits & Assessments	0 97.952	0 112,486	0 128,205	0	0 331,843	7,308 0	0 167,344	0	5,995 78,405	0 96,107	0 192,793	0 107,692	13,303 1,312,826
WHCRWA Utilities	97,952 9,375	10,401	9,970	0	21.094	9.079	9,392	0	19,997	10,203	176	24.069	123,755
Office Expense, Postage	4,063	4,438	5,245	3,424	4,318	3,684	4,823	4,054	3,536	3,767	2,375	4,011	47,738
District Communications	(228)	0	0	. 0	°.	0	0	0	750	50	0	0	572
Drainage Channel Maintenenace	11,701	2,063	6,189	4,937	7,683	5,551	0	9,138	1,069	9,499	12,298	(7,500)	62,628
Miscellaneous*	0	0	0	0	0	0	0	0	. 0	0	0	247	247 0
NON-OPERATING	319,419	321,954	132,236	52,982	500,320	150,463	12,576	7,511	42,381	404,827	623,436	145,520	2,713,625
Cost of Taps and Inspections	1,772	300	0	1,483	25,265	150	1,789	435	870	3,149	1,115	0	36,328
Major Repairs	231,742 0	235,352 0	91,995 0	15,336 0	411,850 0	125,445 0	1,473 0	0	87 0	329,824 0	563,495 51,900	70,228 4,000	2,076,826 55,900
Weir and Slope Rebuild 132-151 Interconnects	1.683	0	0	0	0	0	. 0	Ő	. 0	õ	0,000	4,000	1,683
WP#2 West Discharge Line	0	ō	Ō	Ō	Ō	0	٥	0	0	0	0	0	0
WP#2 HPT Addition	0	0	24,260	0	0	0	0	0	0	0	0	0	24,260
Waterline Replacement Ph. 1	95,131	33,420	1,687 0	0	0	108,744 0	0	0	0	0 329.824	0	0 66.228	238,981 396,052
Waterline Replacement Ph. 2 Lift Station Nos. 2 & 3 Rehab	0 0	0 0	0	0	0	0	0	0	0	329,024 0	0	00,220	330,032
WP#2 Partial Replat	ŏ	ő	Ő	õ	Ő	õ	ŏ	õ	Ō	0	Ō	ō	Ō
FM 1960 Utility Relocation	0	19,615	0	0	373,181	0	0	0	0	0	0	0	392,796
Smart Meters	134,929	182,317	66,048	15,336	38,669	16,701	1,473	0	87	0	511,595	0	967,153
Engineering on Major Repairs	85,905 O	86,302	40,241 0	36,164	63,206 5,630	24,868 3,459	9,314 3,036	7,076 1,027	41,424 684	71,854 4,497	58,826 2,830	7 5,292 352	600,471 22,838
Weir and Slope Rebuild 132-151 Interconnects	0	0	0	1,324 0	5,630	3,409	3,030	1,027	004	4,437	2,000	0	22,030
WP#2 West Discharge Line	õ	õ	0	õ	õ	ō	ō	ō	0	0	0	ō	Ó
WP#2 HPT Addition	1,691	1,237	1,134	1,124	0	Ō	Ō	0	0	0	0	0	5,186
Waterline Replacement Ph. 1	11,379	6,165	4,812	4,576	3,346	3,596	0	0	0	0	0	0	33,873
Waterline Replacement Ph. 2	48,710	6,475	16,617	6,475 0	0	6,475 3,529	1,500 1,313	2,300 1,440	3,711 1,260	9,783 1,260	0 5,838	6,500 9,600	108,546 47,347
Lift Station Nos. 2 & 3 Rehab WP#2 Partial Replat	0 1,966	6,720 1,037	8,730 0	0	7,656 0	3,529	1,313	1,440	1,260	1,260	5,636 0	9,000 0	3,002
FM 1960 Utility Relocation	4,020	22,809	3,783	6,205	5,098	5,516	2,548	1,889	989	6,677	0	33,841	93,373
Legal-FM 1960 Utility Reloc	18,140	41,860	5,165	16,460	41,477	2,294	916	420	420	1,138	2,907	0	131,195
Waterline Replacement PH 3									34,360	48,500	47,250	25,000	155,110
TOTAL EXPENDITURES	587,411	572,703	411,829	197,184	1,044,267	324,283	309,498	143,161	273,050	636,482	975,630	454,211	5,929,711

HARRIS COUNTY M.U.D. # 132 APPROVED Cash Flow Budget for year end 5/31/2022 Recap of Revenues and Expenditures

June June June June June June February March April May 2022 2021	REVENUES	Budget	Budget	Budget	Budget	Budget	Budget	Budget	Budget	Budget	Budget	Budget	Budget	APPROVED Budget	Actuals	2022 Bud vs	
Optimizing Contraction Optimizing Contraction<		June	July	August	September	October	November	December	January	February	March	April	May	2022	2021	2021 Exp	% Change
Nucle Revenue 55,000	Operating Revenue	362,900	371,100	389,500	425,500	377,800	364,700	417,000	526,500	575,300	392,500	319,000	314,500				
Surface B3,400 103,600 107,000 122,000 108,300 96,200 84,500 74,000 63,800 65,000 72,000 1,051,300 968,454 82,846 8,6% Shared Lift Station (#1) 6,500 6,500 6,500 6,500 6,500 6,500 6,500 6,500 84,501 74,000 84,217 -6,217 -7,4% Penalty & Interest 6,000 6,000 6,000 6,000 6,000 6,000 50,000 105,000 100,000 34,217 -6,217 -7,4% Maintenance Taxes 0 0 0 0 0 0 50,000 140,000 149,000 250,000 10,000 150,000 1765,000 1,765,000 1,765,000 1,765,000 1,765,000 1,765,000 1,765,000 1,765,000 1,765,000 1,765,000 1,765,000 1,765,000 1,765,000 1,765,000 1,66,503 -66,503 -66,503 -66,503 -66,503 -66,503 -66,503 -66,503 -66,503 -66,503 <td>Water Revenue</td> <td>60,000</td> <td>70,000</td> <td>70,000</td> <td>70,000</td> <td>65,000</td> <td>65,000</td> <td>55,000</td> <td></td> <td></td> <td></td> <td></td> <td></td> <td></td> <td></td> <td></td> <td></td>	Water Revenue	60,000	70,000	70,000	70,000	65,000	65,000	55,000									
Shared United Value Conduction (#1) 6,500 6,500 6,500 6,500 6,500 78,000 84,217 -6,217 -7,4% Shared Lift Station (#1) 6,500 6,000 6,000 6,000 6,000 6,000 6,000 6,000 6,000 6,000 6,000 50,000 10,000 39,795 32,205 80.9% Maintenance Taxes 0 0 0 0 0 0 0 160,000 149,000 250,000 120,000 1,765,000 1,764,386 614 0.0% Miscellaneous 0	Sewer Revenue	55,000	55,000	55,000										,			
Drady & Interest Maintenance 6,000 5,000 10,000 135,000 135,000 130,000 145,000 130,000 145,000 130,000 145,000 130,000 145,000 130,000 140,000 149,000 225,000 128,000 128,000 128,000 150,000 150,007 30,795 32,205 80.9% Non-Operating Revenue 4,500 4,500 4,500 4,500 4,500 4,500 4,500 4,500 4,500 4,500 4,500 4,500 4,500 2,500 2,500 2,500 2,500 2,500 2,500 2,500 2,500 2,500 2,500 2,500 2,500 2,500 2,500 2,500 2,500 2,000 2,000																	
Maintenance Taxes 0,000 15,000 145,000 165,000 137,000 136,000 145,000 145,000 150,000 145,000 150,000 145,000 150,000 145,000 150,000 145,000 150,000 145,000 150,000 145,000 150,000 145,000 150,000 145,000 150,000 145,000 150,000 145,000 150,000 145,000 150,000 1764,386 614 0.0% Maintenance Taxes 0																	
Market facts Market facts<	-															•	
Outlegic and give and tegin and teg		0	0	v	0	•	•						Ũ				
Miscellareous 0 <			130,000		•					· · · ·						614	0.0%
Taps & Inspections 2,500 </td <td>Miscellaneous</td> <td>0</td> <td>0</td> <td>0</td> <td>0</td> <td>0</td> <td>U</td> <td>U</td> <td>U</td> <td>U</td> <td>U</td> <td>U</td> <td>U</td> <td>U</td> <td>U</td> <td></td> <td></td>	Miscellaneous	0	0	0	0	0	U	U	U	U	U	U	U	U	U		
Taps & Inspections 2,500 2,000 </td <td>Non-Operating Revenue</td> <td>4,500</td> <td>4,500</td> <td>4.500</td> <td>4,500</td> <td>4.500</td> <td>4.500</td> <td>4,500</td> <td>4,500</td> <td>4,500</td> <td>4,500</td> <td>4,500</td> <td>4,500</td> <td>54,000</td> <td>150,974</td> <td>-96,974</td> <td>-64.2%</td>	Non-Operating Revenue	4,500	4,500	4.500	4,500	4.500	4.500	4,500	4,500	4,500	4,500	4,500	4,500	54,000	150,974	-96,974	-64.2%
Interest income Miscellaneous 2,000							2,500	2,500	2,500	2,500	2,500	2,500	2,500	30,000	96,503	-66,503	-68.9%
Misocial lexus 0				2,000	2,000	2,000	2,000	2,000	2,000	2,000	2,000	2,000	2,000	24,000	54,471	-30,471	-55.9%
TOTAL REVENUES 367,400 375,600 394,000 430,000 382,300 369,200 421,500 531,000 579,800 397,000 323,500 319,000 4,890,300 4,767,077 123,223 2.6% 7 TOTAL EXPENDITURES 584,863 608,498 617,283 486,883 609,183 558,863 580,415 309,743 439,783 445,903 451,865 450,957 6,144,239 5,948,307 195,932 3.3% Beginning Balance 8,043,139 7,825,676 7,592,778 7,369,495 7,312,612 7,085,729 6,896,066 6,737,151 6,958,408 7,098,425 7,048,022 6,919,657 8,043,139 9,207,047 -1,163,908 -12.6%	Miscellaneous	0	0	0	0	0	0	0	0	0	0	0	0	0	0		
COME REVENDE Solution	_																
Beginning Balance 8,043,139 7,825,676 7,592,778 7,369,495 7,312,612 7,085,729 6,896,066 6,737,151 6,958,408 7,098,425 7,048,022 6,919,657 8,043,139 9,207,047 -1,163,908 -12.6%	TOTAL REVENUES	367,400	375,600	394,000	430,000	382,300	369,200	421,500	531,000	579,800	397,000		-		• •		
	TOTAL EXPENDITURES	584,863	608,498	617,283	486,883	609,183	558,863	580,415	309,743	439,783	445,903	451,865	450,957	6,144,239	5,948,307	195,932	3.3%
SURPLUS OR (DEFICIT) (217 463) (222 888) (223 283) (256 883) (226 883) -189 663 -158 915 221 257 140 017 -48 903 -128 365 -131 957 -1.253 939 -1.181 230 -72.709 6.2%	Beginning Balance	8,043,139	7,825,676	7,592,778	7,369,495	7,312,612	7,085,729	6,896,066	6,737,151	6,958,408	7,098,425	7,048,022	6,919,657	8,043,139		• •	
AANT PAA AN (BPUIALL) (FULLAR) (FRAMARA) (ARAMARA)	SURPLUS OR (DEFICIT)	(217,463)	(232,898)	(223,283)	(56,883)	(226,883)	-189,663	-158,915	221,257	140,017	-48,903	-128,365	-131,957	-1,253,939	-1,181,230	-72,709	6.2%
Deposits Received 1,275	Deposits Received	1,275	1,275	1,275	1,275	1,275	1,275	1,275	1,275	1,275	1,275	1,275	1,275	15,300	27,541	-12,241	-44.4%
Deposits Refunded -1.275 -1.27	Deposits Refunded	-1.275	-1.275	-1.275	-1.275	-1.275	-1,275	-1,275	-1,275	-1,275	-1,275	-1,275	-1,275	-15,300	-10,220	-5,080	49.7%
Annual Escheat funds 0 0 0 0 0 0 0 0 0 0 0 -1,500 0 -1,500 0 -1,500	Annual Escheat funds	. 0	. 0	. 0	0	0	0	0	0	0	-1,500	0	0	-1,500	0	-1,500	
TxDQT Reimbursement 0 0 0 0 0 0 0 0 0 0 0 0 0 0 0 0 0 0 0	TxDOT Reimbursement	0	0	0	0	0	0	0	0	0	0	0	1,657,640	1,657,640	0	1,657,640	
Ending Cash Report Balance 7,825,676 7,592,778 7,369,495 7,312,612 7,085,729 6,896,066 6,737,151 6,958,408 7,098,425 7,048,022 6,919,657 8,445,340 8,445,340 8,043,139 402,201 5.0%		7 825 676	7 592 778	7.369.495	7.312.612	7.085.729	6.896.066	6.737.151	6.958.408	7.098.425	7.048.022	6,919,657	8,445,340	8,445,340	8,043,139	402,201	5.0%
		. 102010.0		.,,		. ()										-	
Cash Report Balance 7,825,676 7,592,778 7,369,495 7,312,612 7,085,729 6,896,066 6,737,151 6,958,408 7,098,425 7,048,022 6,919,657 8,445,340 8,445,340 8,043,139 402,201 5.0%	Cash Report Balance	7.825.676	7.592.778	7,369,495	7,312,612	7,085,729	6,896,066	6,737,151	6,958,408	7,098,425	7,048,022	6,919,657	8,445,340	8,445,340	8,043,139	402,201	5.0%
Customer Deposits On File 202,420 202,420 202,420 202,420 202,420 202,420 202,420 202,420 202,420 202,420 202,420 202,420 202,420 202,420 202,420 202,420 202,420	•			202,420	202,420	202,420	202,420	202,420	202,420	202,420	202,420	202,420	202,420	202,420	202,420		
Operating Reserve 2,000,000 2,000,000 2,000,000 2,000,000	•	•	•			•		2,000,000	2,000,000	2,000,000	2,000,000	2,000,000	2,000,000	2,000,000	2,000,000		
Capital Projects Reserve 4,000,000 4,000,000 4,000,000 4,000,000	• •									4.000.000	• •			4,000,000	4,500,000	-500,000	-11.1%
	=	-1,000,000	-1,000,000	1,000,000	.,000,000	.,											
Net Funds Available 1,623,255 1,390,357 1,167,074 1,110,191 883,308 693,645 534,730 755,987 896,004 845,601 717,236 2,242,919 2,242,919 1,340,718 902,201 67.3%	Not Funds Available	1 693 955	1 390 357	1 167 074	1 110 101	883 308	693 645	534 730	755 987	896 004	845 601	717 236	2,242,919	2,242,919	1.340.718	902.201	67.3%
	Net Funda Available	1,023,233	1,000,007	1,107,074	1,110,151	000,000	000,040	004,100	, 33, 361	000,004	0.10,001	,200		-1- /2/010	-,0,7 10		

May 20, 2021

HARRIS COUNTY M.U.D. # 132 APPROVED Cash Flow Budget for year end 5/31/2022 Breakout of Expenditures

					.		.		Dutat	Dudaat	Desident	Durate	APPROVED	Actuals	2022 Bud vs	
	Budget	Budget	Budget	Budget	Budget	Budget	Budget	Budget	Budget	Budget March	Budget April	Budget May	Budget 2022	2021	2022 Bud VS 2021 Exp	% Change
EXPENDITURES	June 1,280	July 1,615	August 1,200	September 800	October 1,100	November 38,780	December 832	January 1,260	February 1,450	820	3,982	2,064	55,183	51,001	4,182	8%
DISTRICT MANAGEMENT Director Fees	1,500	1,500	900	900	1,200	900	900	1,500	1,050	900	1,050	1,050	13,350	12,900	450	3%
Payroll Tax	(220)	115	300	(100)	(100)	200	(68)	(240)	400	(80)	(68)	364	503	435	68	16%
Election Expense	, o	0	0	0	0	0	0	0	0	0	3,000	0	3,000	0	3,000	
Travel Expenses/Registration	0	0	0	0	0	0	0	0	0	0	0	650	650 680	1,323 675	-673 5	1%
Membership Dues	0	0	0	0	0	680 37,000	0	0	0	0	0	0	37,000	35,668	5 1,332	4%
Insurance & Bonds	0	U	U	0	U	37,000	0	U	0	5	Ū	0	01,000		.,	
DISTRICT CONSULTANTS	26,435	39,935	26,935	26,935	30,435	25,435	25,935	25,935	25,435	25,935	25,435	25,935	330,720	368,868	-38,148	-10%
Legal Fees	4,000	5,000	4,500	4,500	5,000	5,000	5,500	5,500	5,000	5,500	5,000	5,500	60,000	56,459	3,541	6%
Auditing Fees	0	12,500	0	0	5,000	0	0	0	0	0	0	0	17,500	17,000	500	3% -32%
Engineering - General	9,000	9,000	9,000	9,000	7,000	7,000 0	7,000 0	7,000	7,000 D	7,000 0	7,000 0	7,000 0	92,000 0	135,133 0	-43,133 0	-32%
Financial Advisor Fees Accounting Fees	0 1,935	0 1,935	0 1,935	0 1,935	1,935	1,935	1,935	1,935	1,935	1,935	1,935	1,935	23,220	23,220	ō	0%
Operator	11,500	11,500	11,500	11,500	11,500	11,500	11,500	11,500	11,500	11,500	11,500	11,500	138,000	137,057	943	1%
Operator Fees - General	11,500	11,500	11,500	11,500	11,500	11,500	11,500	11,500	11,500	11,500	11,500	11,500	138,000	137,057	943	1%
Operator Fees - Special	. 0	0	0	0	0	0	0	0	0	0	0	0	0	0		
														0 755 504	92,245	3%
DISTRICT OPERATIONS	243,648	254,448	271,648	204,148	262,648	244,648	225,148	229,048	220,398	221,648	224,948	245,458 70,000	2,847,836 840,000	2,755,591 660,054	179,946	27%
Repairs and Maintenance	70,000	70,000	70,000 15,000	7 0,000 15,000	15,000	180,000	94,385	85,615	91%							
R&M - Water Plant R&M - Water Distribution	15,000 25,000	15,000 25,000	25,000	25,000	25,000	25,000	25,000	25,000	25,000	25,000	25,000	25,000	300,000	319,132	-19,132	-6%
R&M - Water Distribution R&M - Wastewater Collection	25,000	25,000	25,000	25,000	25,000	25,000	25,000	25,000	25,000	25,000	25,000	25,000	300,000	245,369	54,631	22%
R&M - Storm Water Collection General	5,000	5,000	5,000	5,000	5,000	5,000	5,000	5,000	5,000	5,000	5,000	5,000	60,000	1,149	58,851	
R&M - General	0	0	0	0	0	0	0	0	0	0	0	0	0	19	-19	
Atascocita Central Plant	38,698	38,698	38,698	(28,802)	38,698	38,698	38,698	38,698	38,698	38,698	38,698	38,708	396,886	462,946	-66,060	-14% 8%
Purchased Sewer Service "B"	21,360	21,360	21,360	21,360	21,360	21,360 17,338	21,360 17,338	21,360 17,338	21,360 17,338	21,360 17,338	21,360 17,338	21,370 17,338	256,330 208,056	236,304 209,144	20,026 -1,088	-1%
Purchased Sewer Service "C"	17,338 0	17,338 0	17,338 0	17,338 (67,500)	17,338 0	17,336	17,336	0	17,338	0	0	0	-67,500	17,498	-84,998	-486%
Major Repairs / Adjustments Shared Lift Stations Operations	2,500	2,500	2,500	2,500	2,500	2,500	2,500	2,500	2,500	2,500	2,500	2,500	30,000	25,415	4,585	18%
Bulk Water Purchased	2,000	2,000	2,000	_,0	0	0	0	0	Ó	0	0	0	0	0	0	1
Laboratory Fees	500	500	500	500	500	500	500	500	500	500	500	500	6,000	6,814	-814	- ^{12%} တ
Chemicals	3,000	3,000	3,000	3,000	3,000	3,000	3,000	3,000	3,000	3,000	3,000	3,000	36,000	38,811 13,303	-2,811 97	-7% I 1% I
Permits & Assessments	0	0	0	0	0	7,000	0 89,500	6,400 87,500	0 84,000	0 86,500	0 89,000	110,000	13,400 1,274,500	1,300,135	-25,635	-2%
WHCRWA Utilities	107,000 10,700	119,000 10,000	136,000 9,700	136,500 9,700	127,000 9,700	102,500 9,700	9,700	9,700	9,700	9,700	10,000	10,000	118,300	109,686	8,614	8%
Office Expense, Postage	4,500	4,000	4,500	4,000	4,500	4,000	4,500	4,000	4,500	4,000	4,500	4,000	51,000	47,726	3,274	7%
District Communications	250	250	250	250	250	250	250	250	1,000	250	250	250	3,750	572	3,178	556%
Drainage Chan Maint - Mowing	6,500	6,500	6,500	6,500	6,500	6,500	6,500	6,500	6,500	6,500	6,500	6,500	78,000	90,128	-12,128	-13%
Miscellaneous	0	0	0	0	0	0	0	0	0	0	0	0	0	0	0	0%
	242 500	240 500	317,500	255.000	315,000	250,000	328,500	53,500	192,500	197,500	197,500	177,500	2,910,500	2,772,847	137,653	-50%
NON-OPERATING Cost of Taps and Inspections Total Proj	<u>313,500</u> 2,500	312,500 1,500	1,500	1,500	1,500	1,500	1,500	1,500	1,500	1,500	1,500	1,500	19,000	37,328	-18,328	-49%
Major Projects Cost w/En		270,000	270,000	210,000	275,000	210,000	300,000	40,000	140,000	150,000	150,000	150,000	2,435,000	2,200,497	286,403	13%
132-151 Interconnects	0	0	0	0	0	0	. 0	0	0	0	0	0	0	53,583	-53,583	
WP#2 HPT Addition	0	0	0	0	. 0	0	0	0	0	0	0	0	0	24,260	-24,260	
Waterline Replacement Ph. 1	0	0	0	0	0	0	0	0	0	0	0	0	0	238,981 379,824	-238,981 1,090,176	287%
Waterline Replacement Ph. 2 2,200,00		210,000	210,000	210,000 0	210,000 0	210,000 0	210,000 0	0	0 100,000	0 150,000	0 150,000	150,000	1,470,000 550,000	3/9,824	550,000	201 /0
Waterline Replacement Ph. 3 2,200,00 Lift Station Nos. 2 & 3 Rehab 310,00		0 60,000	0 60,000	0	0	0	0	0	100,000	100,000	100,000	100,000	180,000	60,000	120,000	200%
Water Plant Rehabilitation 150,00		00,000	000,000	0	ő	õ	40,000	40,000	40,000	ō	õ	ō	120,000	Ó 0	120,000	
FM 1960 Utility Relocation 800,00		õ	ō	ō	Ō	Ō	0	0	° o	0	0	0	0	934,391	-934,391	
Smart Meters 915,00	0 0	0	0	0	65,000	0	50,000	0	0	0	0	0	115,000	457,558	-342,558	-75%
Weir & Slope Rebuild 80,00									54 000	40.000	40.000	20.000	450 500	51,900 535,022	-51,900 -75,692	-14%
Engineering on Major Projects	41,000	41,000 0	46,000 0	43,500 0	38,500 0	38,500 0	27,000 0	12,000 0	51,000 0	46,000 0	46,000 0	26,000 0	456,500 0	535,022 5,186	-75,692 -5,186	- 1-1-70
WP#2 HPT Addition	0	0	0	0	0	0	0	0	0	0	0	ő	õ	33,873	-33,873	
Waterline Replacement Ph. 1 Waterline Replacement Ph. 2	10,000	10,000	10,000	10,000	10,000	5,000	5,000	0	õ	ō	ō	Ō	60,000	112,045	-52,045	-46%
Waterline Replacement Ph. 3	12,500	12,500	12,500	12,500	12,500	12,500	6,000	6,000	10,000	10,000	10,000	10,000	127,000	130,110	-3,110	-2%
Waterline Replacement Ph. 4	0	0	0	0	0	0	0	0	35,000	35,000	35,000	15,000	120,000		120,000	220/
Lift Station Nos. 2 & 3 Rehab	2,500	2,500	2,500	0	0	0	0	0	0	0	0	0	7,500	41,247	-33,747 30,000	-82%
Water Plant Rehabilitation	0	0	5,000 0	5,000 0	0	5,000 0	5,000 0	5,000 0	5,000	0	0	0	30,000 0	3,002	-3,002	
WP#2 Partial Replat FM 1960 Utility Relocation	0 15,000	0 15,000	15,000	15,000	15,000	15,000	10,000	0	0	0	0	0 0	100,000	77,439	22,561	
Legal-FM 1960 Utility Reloc	1,000	1,000	1,000	1,000	1,000	1,000	1,000	1,000	1,000	1,000 .	1,000	1,000	12,000	129,289	-117,289	
Weir & Slope Rebuild	.,	.,					•	-	•					2,830	-2,830	
															408 000	201
TOTAL EXPENDITURES	584,863	608,498	617,283	486,883	609,183	558,863	580,415	309,743	439,783	445,903	451,865	450,957	6,144,239	5,948,307	195,932	3%

HC MUD 132 - City of Houston SPA Revenue

2013-2014	\$1,474,848.66
2014-2015	\$1,371,303.15
2015-2016	\$1,662,643.30
2016-2017	\$1,689,937.27

2017-2018			
Report date	Chck date	SPA date	Amount
7/20/2017	6/8/17	Mar 2017	152,294.51
8/17/2017	7/7/17	Apr 2017	123,242.98
9/21/2017	8/11/17	May 2017	132,056.36
10/19/2017	9/15/17	June 2017	156,096.53
11/16/2017	10/9/17	July 2017	116,929.97
12/20/2017	11/14/17	Aug 2017	119,006.13
1/18/2018	12/12/17	Sept 2017	189,003.42
2/15/2018	1/8/18	Oct 2017	148,148.07
3/15/2018	1/31/18	Nov 2017	164,394.60
4/19/2018	3/9/18	Dec 2017	227,333.88
5/17/2018	4/9/18	Jan 2018	131,206.03
6/14/2018	5/10/18	Feb 2018	129,615.83
	Total		\$1,789,328.31

2019-2020			
Report date	Chck date	SPA date	<u>Amount</u>
7/18/2019	6/7/19	Mar 2019	152,017.84
8/15/2019	7/15/19	Apr 2019	139,490.52
9/19/2019	8/8/19	May 2019	138,741.56
10/17/2019	9/16/19	June 2019	161,104.01
11/21/2019	10/10/19	July 2019	136,418.68
12/19/2019	11/13/19	Aug 2019	133,792.89
1/16/2020	12/6/19	Sep 2019	155,461.86
2/20/2020	1/13/20	Oct 2019	137,557.60
3/19/2020	2/7/20	Nov 2019	149,539.09
4/16/2020	3/7/20	Dec 2019	205,115.59
5/21/2020	4/14/20	Jan 2020	125,736.55
6/18/2020	5/8/20	Feb 2020	113,811.76
	Total		\$1,748,787.95

2018-2019				2020-2021			
Report date	Chck date	SPA date	Amount	Report date	Chck date	SPA date	<u>Amount</u>
7/19/2018	6/7/18	Mar 2018	177,157.32	7/16/2020	7/10/20	Mar 2020	147,691.11
8/16/2018	7/6/18	Apr 2018	132,507.43	8/20/2020	7/10/20	Apr 2020	122,005.57
9/20/2018	8/14/18	May 2018	144,374.99	9/17/2020	8/7/20	May 2020	148,029.99
10/18/2018	9/7/18	Jun 2018	158,981.06	10/15/2020	9/10/20	Jun 2020	169,937.67
11/15/2018	10/10/18	Jul 2018	132,991.92	11/19/2020	10/14/20	Jul 2020	138,251.12
12/13/2018	11/9/18	Aug 2018	132,986.54	12/17/2020	11/6/20	Aug 2020	138,697.72
1/17/2019	12/10/18	Sept 2018	147,739.96	1/21/2021	12/7/20	Sept 2020	164,238.83
2/21/2019	1/9/19	Oct 2018	145,314.89	2/18/2021	1/8/21	Oct 2020	141,481.17
3/21/2019	2/7/19	Nov 2018	129,390.52	3/18/2021	2/5/21	Nov 2020	147,791.40
4/18/2019	3/7/19	Dec 2018	196,350.53	4/15/2021	3/5/21	Dec 2020	205,706.02
5/16/2019	4/4/19	Jan 2019	113,547.83	5/20/2021	4/8/21	Jan 2021	130,554.68
6/20/2019	5/10/19	Feb 2019	132,871.83	6/16/2021	5/7/21	Feb 2021	128,503.35
	Total		\$1,744,214.82		Total		\$1,782,888.63

Total Collected

\$13,263,952.09



Water District Bookkeeping

6/30/2021

Billing MAY 2021

HARRIS COUNTY MUNICIPAL UTILITY DISTRICT # 132 PRORATA SHARE OF COSTS FOR 8411 FM 1960 E LIFT STATION #1

Billing for invoices p	paid through cash reports for:	HC #132	HC #151	HC #153	Total]
April 2021 End of Fiscal Year	5/31/21	2,058	380	1,292	3,729	Connections
		55.18%	10.18%	34.64%	100.00%	j
	UTILITIES					- CK#
may	Hudson Energy @8411 FM1960E	748.49	138.09	469.88	1,356.46	
june	Hudson Energy @8411 FM1960E	2,088.60	385.32	1,311.14	3,785.06	
4/23-5/24	CenterPoint @8411 FM1960E 6989363-4	12.15	2.24	7.62	22.01	11070
	CenterPoint @8411 FM1960E 6989363-4	0.00	0.00	0.00	0.00	
	OPERATIONS					
4/1-4/30	Repairs and Maintenance LS1/ST	21,771.22	4,016.51	13,667.18	39,454.91	11080
5/1/2021	Mowing LS1 Stuckeys inv	66.22	12.22	41.57	120.00	11083
	Mowing LS1 Stuckeys inv	0.00	0.00	0.00	0.00	
	CURRENT BALANCE DUE	24,686.67	4,554.37	15,497.40	44,738.44	-
	PRIOR BALANCE DUE	10,046.11	1,853.38	6,306.59		
	TOTAL BALANCE DUE		6,407.75	21,803.99		
Please make your	check payable to:					

Please make your check payable to: Harris County MUD #132 c/o Myrtle Cruz, Inc 3401 Louisiana Street Ste 400 Houston, TX 77002-9552

If you have any questions, please don't hesitate to call or email: Karrie Kay, bookkeeper for the district 713-759-1368 x125 <u>karrie_kay@mcruz.com</u>

HC MUD 132 TexStar Logic Rate Sheet

LOGIC.ORG							
Report date	<u>Rate</u>	Net.Asset.Value.	<u>Deposits</u>	Withdrawals	Account Balance	Market Balance	
2016 AVG/Total	0.6951	1.000280	\$2,157,027.62	-\$377,981.89	\$1,779,045.73	\$1,779,492.27	
2017 AVG/Total	1.1643	1.020593	\$1,544,156.21	\$0.00	\$3,323,201.94	\$3,908,750.12	
2018 AVG/Total	2.0575	1.275583	\$2,303,394.52	\$0.00	\$5,626,596.46	\$7,314,575.40	
2019 AVG/Total	2.3387	1.150061	\$1,149,687.06	\$1,546,381.64	\$8,322,665.16	\$8,323,214.46	
2020 AVG/Total	0.7475	1.000779	\$569,625.62	-\$2,524,678.87	\$6,367,611.91	\$6,369,719.59	
Current Year							
1/31/2021	0.1289	1.000160	\$705.63	\$0.00	\$6,368,317.54	\$6,369,336.47	
2/28/2021	0.1007	1.000150	\$0.00	\$0.00	\$6,368,317.54	\$6,369,272.79	
3/31/2021	0.0964	1.000145	\$491.79	\$0.00	\$6,368,809.33	\$6,369,732.81	
4/30/2021	0.0113	1.00013	\$966.86	\$0.00	\$6,369,776.19	\$6,370,604.26	
5/31/2021	0.01	1.00011	\$0.00	-\$100,000.00	\$6,269,776.19	\$6,270,591.26	

INVESTMENT REPORT, AUTHORIZATION AND REVIEW

Report for Harris County MUD #132		Prepared for the	reporting pe	riod ("Period") fro	m	5/1/2021	to	5/31/2021	
AAAm Investment Pools	Rate	Reginn	ing Value for	r Period	Gain (Loss) to	Deposits or	Endi	ng Value for Pe	riod
fund	1 Adio	Book	N.A.V.	Market	Market Value	(Withdrawals)	Book	N.A.V.	Market
OP Logic (TexStar)	0.0100%	6,369,776.19	1.00013	6,370,604.26	and the second se	(100,000.00)	6,269,776.19	1.00013	6,270,591.26
	0.0100%	6,369,776.19		6,370,604.26	0.00	(100,000.00)	6,269,776.19		6,270,591.26
Certificates of Deposits		Purchase	Term in	Begin Value	Interest accrued	Deposits or	Ending Value	Date of	Date of
fund		Value	Days	for Period	this period	(Withdrawals)	for Period	Purchase	Maturity
OA Spirit of Texas	0.20%	244,343.38	181	244,434.42	41.50	0.00	244,475.93	2/22/2021	8/22/2021
OA Veritex Bank	0.30%	244,308.16	181	244,448.72	62.25	0.00	244,510.97	2/20/2021	8/20/2021
OA Wallis State Bank	0.25%	240,000.00	365	240,088.77	50.96	0.00	240,139.73	3/8/2021	3/8/2022
OA Texan Bank	0.65%	240,000.00	365	241,269.37	135.07	0.00	241,404.44	7/8/2020	7/8/2021
OA Allegiance Bank	0.25%	240,000.00	365	240,185.75	50.96	0.00	240,236.71	1/8/2021	1/8/2022
	0.3294%	1,208,651.54	365	1,210,427.03	340.74	0.00	1,210,767.78		140
total investments	0.0616%	7,578,427.73	365	7,581,031.30	340.74	(100,000.00)	7,480,543.97	wam:	24
Compliance Statement.	The investmer	nts (reported on abo	ove) for the Pe	eriod are in complia	nce with the investme	ent strategy expressed			1
	in the District's	Investment Policy	and the Publi	ic Funds Investmen	t Act.				÷ T
Review.	This report and the District's Investment Policy are submitted to the Board for its review and to make any changes thereto as determined by the Board to be necessary and prudent for the management of District funds.								
Signatures. Myrtle Cruz, Inc. Vinvest.xls version 2.4	Investment C	Officer		(please sign & date)		Bookkeeper (Myrtle Karrie Kay	Cruz, Inc.)	<u>_</u> _	

Mary Jarmon - Recent PFIA Training Date: 10/2019

Karrie Kay

Deposit / Collateral Report by District



HARRIS COUNTY MUD 132

Fax ID - Pledge:	746246462-20158
1st. Consultant:	MCI-MYRTLE CRUZ, INC.
2nd. Consultant:	


BBVA	i interimente
Pledge Date:	06/01/2021
Accounts Through:	5/28/2021 10:00 PM
Memo Posts Through:	NO MEMO POSTS

Deposits

nterest Account

Acct No Funds Type Class 0000053314 Interest Account 2516150486 Interest Account	\$718	,	<u>erest</u> 60.00 60.00	<u>Total</u> \$718,048.59 \$30,495.11	nantasing communications to special dispersion
Subtotal Interest Account	\$748,	543.70 \$0	0.00	\$748,543.70	
Total Deposits	\$748,	.543.70 \$(0.00	\$748,543.70	
Securities					
Agency <u>Custodian</u> <u>CUSIP</u> FHLB-A-LO CH 154899	<u>Maturity Date</u> 06/24/2021	<u>Date Pledged</u> 06/24/2020 03:09 PM		nits Pledged 1,700,000	<u>Market Value</u> \$1,700,000.00
Total Securities Pledged				1,700,000	\$1,700,000.00
Subtotal Non-Interest Deposits Subtotal Bond Fund Deposits		\$0.00			
Subtotal Interest Deposits Subtotal Non-Interest Deposits		\$748,543.70 \$0.00			
TOTAL DEPOSITS		\$748,543.70			
LESS APPLICABLE FDIC Subtotal Interest Deposits		\$250,000.00			
Subtotal Non-Interest Deposits Subtotal Bond Fund Deposits		\$0.00 \$0.00			
Deposits Requiring Collateral		\$498,543.70			
TOTAL SECURITIES PLEDGED DEPOSIT COLLATERAL POSITION - 1009		\$1,700,000.00 \$1,201,456.30			
DEPOSIT COLLATERAL POSITION - 1059		\$1,176,529.12			
		341%			





Harris County MUD 132 Operations Report for the month of May 6/16/2021

alla Jakis

Allen Jenkins Senior Account Manager

Executive Summary

Previous Meeting Action Item Status

ltem	Location	Description	Status
Generator	LS #1	Motor Rebuild	Pending

Current Items Requiring Board Approval

Request	Location	Description	Est. Cost

Compliance Summary

- Water Distribution -- Monthly Bacteriological Samples were taken throughout the district. All came back compliant (no coliform found; no E. coli found).
- Current Annual Avg. CL2 Res. 1.86 Mg/l
- Wastewater Collection All Compliant

Operations Summary:

- Potable Water Production
- Total water Billed for the month 20,964,000
- Total water Pumped for the month 28,727,000
- Accountability 90.3%
- Potable Water Distribution
- Repaired 3 water line leaks
- Performed 3 Level and Sods
- Replaced the probe enclosure for HPT # 3 at WP #1
- Pressure washed tanks at WP #2 for inspection

- Sanitary Sewer Collection
- Processed generator rental invoices for LS # 1
- Cleaned LS # 1 wet well
- Performed Electrical system PM at LS # 1

• Builder Services / Inspection

- <u>Customer Care</u>
- Delinquent letters mailed 81 on 5/10
- Delinquent Tags Hung 33 on 5/26
- Disconnects for non-Payment 4 on 6/1
- There is No accounts for Consideration to write offs this month.
- There are 3 accounts for Consideration to send to Collections this month Totaling \$519.21



OPERATIONS EXPENSES:		May 2021	12 MONTHS YTD
BASIC OPERATIONS		\$10,937.50	\$131,815.00
POSTAGE, MAILING, COPIES, ETC.		4,181.91	45,759.68
WATER TAPS NO.	0 RESIDENTIAL, 0 COMMERCIAL	0.00	24,002.90
SEWER TAPS NO.	0 RESIDENTIAL, 0 COMMERCIAL	0.00	200.00
WATER PLANT MAINTENANCE		9,238.83	131,935.38
WATER LINE MAINTENANCE		60,373.41	454,347.24
SEWER LINE MAINTENANCE/DRAIN	NAGE DITCH	2,398.34	62,040.94
TEMPORARY METER		0.00	0.00
BUILDER LOT INSPECTION		0.00	50.00
LIFT STATION MAINTENANCE		41,113.60	214,452.90
ADMINISTRATIVE		0.00	3,720.09
CREDIT MEMO		0.00	0.00

TOTAL AMOUNT INVOICED

\$128,243.59 \$1,068,324.13

MAINTENANCE COSTS FOR LIF	\$39,454.91	\$183,962.01		
BUILDER DAMAGES	CURRENT	30-60 DAYS	60-90 DAYS	OVER 90 DY
	CO 00	ድስ ስስ	ድስ ስስ	¢16 260 06

CITY OF HOUSTON	\$0.00	\$0.00	\$0.00	\$16,369.06
	\$0.00	\$0.00	\$0.00	\$0.00
	\$0.00	\$0.00	\$0.00	\$0.00
	\$0.00	\$0.00	\$0.00	\$0.00
	\$0.00	\$0.00	\$0.00	\$0.00

TAP ACTIVITE	S
--------------	---

WATER TAP FEES	0 RESIDENTIAL, 0 COMMERC	\$0.00	\$0.00
SEWER TAP FEES	0 RESIDENTIAL, 0 COMMERC	0.00	\$0.00
OTHER FEES/TEMP MTR	0 RESIDENTIAL, 4 COMMERC	1,255.00	\$2,510.00
ASSESSMENT FEES/BUILDER DEF	0.00	\$0.00	
ENDING NUMBER OF WATER CONNECTIONS RESIDENTIAL			1742
ENDING NUMBER OF WATER CONNECTIONS COMMERCIAL			
ENDING NUMBER OF SEWER CONNECTIONS			

WATER BILL RECEIVABLES

30 DAY	\$19,828.14
60 DAY	1,834.91
90 DAY	671.60

WATER PLANT OPERATIONS:

· · · · · · · · · · · · · · · · · · ·	BEGINNING	ENDING	GALLONS	GALLONS
TOTAL WATER PUMPED	4/29/2021	5/28/2021	28,727,000	352,519,000
AMOUNT FLUSHED & WATER BREAKS & 151 Interconnect		4,975,275	15,488,575	
AMOUNT BILLED			20,964,000	295,440,000
ESTIMATED INTERCONNECTION USAGE THIS PERIOD FROM 152		0	0	
PERCENT BILLED VS. PUMPED (INCLUDES INTERCONN)		90.30%	88.20%	
GALLONS COMMERCIAL, APARTMENTS, IRRIGATION		8,923,000	115,959,000	
GALLONS RESIDENTAIL			16,442,000	189,134,000


HARRIS COUNTY MUNICIPAL UTILITY DISTRICT NO. 132 MAJOR MAINTENANCE SUMMARY May 2021



LIFT STATION MAINTENANCE

- 1. Cleaned Lift Station 1 on March 31, 2021 per preventative maintenance schedule. Cost: \$17,577.94
- 2. Cleaned Lift Station 1 on May 4, 2021 per preventative maintenance schedule. Cost: \$9,294.96
- Performed annual electrical system preventative maintenance at Lift Station 1 on April 15, 2021 per preventative maintenance schedule.
 Cost: \$1,059.43
- 4. Processed generator rental invoices for Lift Station 1 for March thru May 18, 2021.

Cost: \$8,023.40



SEWER LINE MAINTENANCE

1. There are no major maintenance items to report this month.



1. Leveled the area, replaced a section of the driveway and replaced the sod at 20402 Perryoak after repairs on February 11, 2021.

Cost: \$4,576.00

 Removed a section of the driveway at 7625 FM 1960 to expose the broken water main. Isolated the main line, installed a repair clamp and made repairs. Backfilled and cleaned the area on March 6, 2021. Leveled the area, replaced a section of the driveway and curb on March 25, 2021.

Cost: \$12,417.42

3. Leveled the area, replaced the sod, removed and replaced the section of driveway at 8019 Seventeenth Green on April 12, 2021.

Cost: \$4,606.80

4. Leveled the area, replaced the sod and repaired the sprinkler system at 8218 Amber Cove on April 22, 2021.

Cost: \$1,276.00

- Exposed and installed a repair clamp on the 2" service line and glued the customer side on FM 1960 on May 11, 2021. Backfilled and cleaned the area. Cost: \$1,747.09
- 6. Investigated and attempted to isolate water leak at 19211 West Lake Houston Parkway on May 18, 2021. Exercised valves for repairs. Exposed the lines but unable to completely isolate the water at the valve. Flagged off the area and return after storm.

Cost: \$10,233.38

7. Cut a section of the driveway and exposed the water main and valve at 7501 FM 1960 on May 26, 2021. Removed and replaced the valve stack and exercised the valve, backfilled and cleaned the area.

Cost: \$4,346.71

8. Exposed the 16" water main at 7417 FM 1960 and installed a 2" tap to bleed the water main on May 27, 2021.

Cost: \$1,704.52

9. Investigated and assisted the crew with water line repairs at 7811 Lake Mist Court on May 28, 2021.

Cost: \$1,280.82



WATER PLANT MAINTENANCE

1. Purchased and replaced probe enclosure for HPT 3 at Water Plant 1 on May 6, 2021.

Cost: \$1,263.71

Pressure washed HPT 2 for inspection at Water Plant 2 on May 14, 2021.
 Cost: \$1,565.31



ADMINISTRATIVE MAINTENANCE

1. There are no major maintenance items to report this month.



REQUEST BEING PRESENTED

HARRIS COUNTY MUNICIPAL UTILITY DISTRICT NO. 132 HISTORICAL MAJOR MAINTENANCE SUMMARY May-21

	WATER PLANT #1		WATER PLANT #2	
REPAIR DATE	DESCRIPTION	COST	REPAIR DATE DESCRIPTION	COST
Jan-15 INSTALL	ED SECURITY SYSTEM	\$1,680.12	Jan-15 INSTALLED SECURITY SYSTEM	\$1,321.60
Mar-15 REPLAC	LEAK ON PO4 PUMP ED BP3 OVERLOAD RELAY	\$685.36 \$740.74	Jan-15 REPLACED HPT PRESSURE SWITCH Feb-15 REPLACE VENT SCREEN ON GST 2	\$716.84 \$523.32
Jun-15 REPLAC Jul-15 REPLAC	ED MERCOID SWITCH	\$975.87 \$600.49	Apr-15 TIGHTENED WELL PHASE CONNECTIONS Jun-15 RESET SOFT START	\$566.71 \$1,287.40
Jun-15 INSTALL Nov-15 REPAIR	ED WELL LOANER MOTOR ED WELL 1	\$1,320.23 \$53.468.64	Jun-15 REPLACED BOOSTER PUMP 2 BREAKER Aug-15 REPLACED WELL MOTOR	\$5,977.91 \$32.302.60
Oct-15 WASHEI Feb-16 INSTALL	D AND CLEANED HPT ED WIRELESS PHONE SERVICE	\$1,007.26 \$741.03	Sep-15 REMOVED MANWAY Oct-15 REPAIRED WELL METER	\$538.65 \$4,364.80
Feb-16 WIRED	IN BOOSTER PUMP 1 ED ALTITUDE GAUGE	\$549.83 \$591.72	Oct-15 CLEANED HPT Feb-16 REPAIRED BOOSTER PUMP MOTOR 1	\$815.35 \$4,199.53
	ED 12" CHECK VALVE AUTO DIALER LOANER	\$3,424.14 \$942.36	Nov-15 REPLACED GENERATOR TRANSFER SWITCI Apr-16 REPLACED OVERLOAD BLOCK	\$18,063.27 \$1,039.57
Sep-16 CLEAN (Sep-16 REPAIR)	GST 1	\$15,892.56 \$4,949.32	Nov-16 ANNUAL WELL TEST Nov-16 PULLED BOOSTER PUMP MOTOR 3	\$550.00
Nov-16 ANNUAL	WELL TEST ED AUTO DIALER	\$550.00 \$1.615.31	Dec-16 DEWIRED AND WIRED BP MOTOR 3 Dec-16 REPAIRED BP MOTOR 3	\$1,493.65 \$5,696.21
	ED SOIL AND SEED	\$1,354.62 \$546.88	Dec-16 REPLACED HPT PROBES Jan-17 PULLED BP2 MOTOR	\$967.55 \$1,196.50
Mar-17 CLEANE	D THE GST AND HPT	\$2,254.55	Feb-17 REINSTALLED BP MOTOR 1	\$3,631.57 \$3,631.57 \$559.17
Apr-17 CONNEG	ED BLEACH TANK DISPLAY CTED AIR COMPRESSOR TO HPT	\$727.59 \$1,504.71	May-17 INVESTIGATED GENERATOR TRANSFER Aug-17 CHECKED IN WATER PLANT 1 AND 2	\$509.73
	ED BLEACH LINE	\$559.50 \$667.10	Sep-17 REINSTALLED MANWAY Nov-17 CLEANED AND REINSTALL MANWAY GST	\$615.16 \$1,103.24
	ALLED MANWAY	\$4,770.49 \$769.91	Sep-17 VACTORED AND CLEANED GST Feb-18 INSTALL/REMOVE TEMP WIRING	\$3,995.07 \$577.68
Aug-17 REPLAC	ED GST AND HPT ED BP CONTACTS & WP2	\$6,234.49 \$6,923.54	Feb-18 REPLACE CHEMICAL ROOM BREAKER Apr-18 INSTALLED LOANER BREAKER	\$716.34 \$1,742.50
Nov-17 REMOVE Oct-17 CLEANE	D THE GST	\$671.69 \$1,782.73	Apr-18 REPLACED BOLTS ON SECURITY LIGHT POLE May-18 PUCHASED CONTROL TRANSFORMER	\$846.72 \$4,790.72
Dec-17 REMOVE		\$42,445.70 \$559.82	May-18 REPLACED BOOSTER PUMP 3 STARTER Aug-18 REPLACED SITE GLASS AND SUPPORTS	\$4,232.10 \$736.20
	ED GST 1, HPT 1 AND 3 ED WELL CONTACT	\$3,054.39 \$908.26	Sep-18 REPLACED BP MOTOR 1 Sep-18 REPAIR BP2	\$5,992.59 \$5,041.69
Apr-18 REPAIRI	ED HOA BP3 ALLED MANWAY	\$624.88 \$873.74	Nov-18 REPLACED 12" GATE VALVE Dec-18 INSTALLED LEVEL TRANSDUCER	\$3,749.19 \$1,146.42
Apr-18 REPLAC	ED GASKET, REINSTALLED MANI ED BATTERIES	\$1,357.94 \$585.43	Jan-19 REINSTALLED MANWAY Feb-19 SET GST CONTROLS	\$1,063.43 \$612.69
May-18 REINST	ALLED MANWAY ED MANWAY GASKET	\$891.83 \$858.36	Feb-19 REPLACED WELL MOTOR CONTACTS Feb-19 PURCHASED AIR RELEASE VALVE	\$1,637.41 \$2,490.40
	ED MANWAY GST 2	\$858.36 \$836.65 \$5.101.70	Mar-19 REINSTALLED GST 2 MANWAY Mar-19 GLEANED GST 2	\$2,490.40 \$859.65 \$4,950.00
Jun-18 REINST	ED GST 2 ALLED MANWAY ED AIR CONDITIONER	\$582.67	Apr-19 CLEANED AIR RELEASE VALVE	\$951.30
Aug-18 REPLAC	ED AIR COMPRESSOR BELT	\$1,117.29 \$2,257.20	May-19 REPLACED TIMER Jun-19 REPLACED BLEACH PUMP	\$1,015.88 \$2,400.00
Nov-18 REPAIR	ED BP2 PACKING ED LEAKING AIR RELEASE VALVE	\$647.68 \$613.61	Jun-19 REPLACED LEAKING BLEACH PIPE Jul-19 INSTALLED BACKUP BLEACH PUMP	\$617.12 \$2,400.00
Jan-19 REPLAC	ED SOFT START ED AIR RELEASE VALVE	\$10,621.02 \$579.31	Jul-19 INSTALLED BACKUP BLEACH PUMP Jun-19 ADJUSTED MILTRONIICS	\$2,400.00 \$1,123.22
May-19 REPLAC	ED WELL MOTOR ED HOA SWITCH	\$29,801.20 \$877.35	Nov-19 REPAIR AIR RELEASE VALVE Jan-20 REPAIRED LIGHTS/SECURITY	\$543.16 \$840.04
Jun-19 REPLAC	ED BLEACH PUMP ED AC PRESSURE SWITCH	\$2,400.00 \$1,031.91	Feb-20 REPAIRED AIR RELEASE VALVE Mar-20 REPLACED BLEACH PUMP TUBE	\$3,462.13 \$873.55
Jul-19 INSTALL Aug-19 REPLAC	ED BACKUP BLEACH PUMP ED SOIL FROM BLEACH LEAK	\$2,400.00 \$2,453.95	Mar-20 INSTALL SURGE PROTECTION Mar-20 REPAIR LIGHTS	\$2,964.07 \$1,576.16
Oct-19 ADJUST Oct-19 CALIBR	ATE PLC	\$732.37 \$2,878.74	Mar-20 REPLACED GST LEVEL GAUGE Apr-20 REPLACED GENERATOR BATTERIES	\$3,365.61 \$698.35
Oct-19 REPLAC Oct-19 WELL TI		\$1,274.35 \$1,210.00	Apr-20 REPLACED LED LIGHTS Feb-21 INSTALL ISOLATION VALVE HPT	\$1,452.97 \$1,182.59
Mar-20 REPLAC May-20 REPLAC	ED GENERATOR BATTERIES	\$1,147.01 \$17,385.50	Apr-21 INSTALL DRAIN LINE/REPAIR PACKING May-21 PRESSURE WASHED HPT 2	\$1,363.22 \$1,565.31
May-20 REPAIRI	ED GENERATOR EXHAUST ASED BLEACH PUMP ROLLER	\$3,755.30 \$1,949.24		
May-20 SEALED Jun-20 REPAIRI	WELL BASE	\$617.11 \$508.83		
Oct-20 BYPASSE	D CONTROLS AND ADJUSTED SOFT STA LANSCAPE/SPRINKLER	\$1,923.82 \$2,725.80		
	ED HPT 3 PROBE ENCLOSURE	\$1,263.71		
TOTAL		\$269,356.45	TOTAL	\$164,533.03
	LIFT STATION #1		LIFT STATION #2	
	LIFT STATION #1			
	DESCRIPTION	COST	REPAIR	COST
DATE	DESCRIPTION ED SECURITY SYSTEM	COST \$1,288.06	REPAIR DATE DESCRIPTION Apr-16 DERAGGED PUMPS	COST \$1,392.91
Jan-15 INSTALLE	ED SECURITY SYSTEM ED GENERATOR BATTERIES	\$1,288.06 \$667.04 \$610.57	REPAIR DESCRIPTION Apr-16 DERAGGED PUMPS Mar-17 INSTALLED NEW CABLE HOLDERS Mar-17 CLEANED LIFT STATION	\$1,392.91 \$1,073.97 \$859.60
DATE Jan-15 INSTALLE Jan-15 REPLACE Jan-15 RESET G Mar-15 RESET LI	ED SECURITY SYSTEM ED GENERATOR BATTERIES ENERATOR ANNUCIATOR IFT PUMP 3	\$1,288.06 \$667.04 \$610.57 \$1.482.46	REPAIR DESCRIPTION Apr-16 DERAGGED PUMPS Mar-17 INSTALLED NEW CABLE HOLDERS Mar-17 INSTALLED NEW CABLE HOLDERS Mar-17 IONOWER/TRANSFER SWITCH GLITCH Jul-17 NO POWER/TRANSFER SWITCH GLITCH Oct-17 CLEANED LIFT SATTER HURGHCARE	\$1,392.91 \$1,073.97 \$859.60 \$1,463.09
DATE Jan-15 INSTALLE Jan-15 REPLACE Jan-15 RESET LI Jan-16 MONITOF Feb-16 FABRICA Apr-16 INSTALLE	ED SECURITY SYSTEM ED GENERATOR BATTERIES ENERATOR ANNUCIATOR IFT PUMP 3 RED LIFT STATION TED PANEL ED BATTERY CHARGER	\$1,288.06 \$667.04 \$610.57 \$1,482.46 \$3,005.93 \$830.67 \$555.10	REPAR DESCRIPTION Arr-18 DERAGED PUMPS Mey-17 NUTAILED NEW CABLE HOLDERS Mey-17 OLEANED LIFT STATION Jul 17 NO POWERTRANSFER SWITCH OLITCH Oct-17 OLEANED ATS AFTER HURRICANE Arr-18 PULAED RTS A	\$1,392.91 \$1,073.97 \$859.60 \$1,463.09 \$582.88 \$715.18 \$12,164.02
DATE Jan-15 INSTALLE Jan-15 REPLACE Jan-15 RESET G Mar-15 RESET LI Jan-16 MONITOF Feb-16 FABRICA" Apr-16 INSTALLE Apr-16 DERAGG May-16 REPLACE	ED SECURITY SYSTEM ED GENERATOR BATTERIES ENERATOR ANNUCATOR IFT PLMP 3 HED LIFT STATION TED PANEL ED LIFT CHARGER ED LIFT PLMPS ED LIFT PLMPS	\$1,288.06 \$667.04 \$610.57 \$1,482.46 \$3,005.93 \$830.67 \$555.10 \$2,080.85 \$1,130.46	REPAR DESCRIPTION Arg-18 DEPAGGED PUMPS Hay-19 NUTAILED NEW CABLE HOLDERS May-17 OLEANED LIFT STATION May-17 OLEANED LIFT STATION Oct-17 OLEANED LIFT STATION Arg-18 PULED LIPT May-18 OLEANED LIFT STATION Sep-18 REPALGED CENERATIOR	\$1,392.91 \$1,073.97 \$859.60 \$1,463.09 \$582.88 \$715.18 \$12,164.02 \$2,246.24 \$37,950.00
DATE Jan-15 INSTALLE Jan-15 REPLACE Jan-15 RESET G Mar-15 RESET LI Jan-16 MONITOF Feb-16 FABRICA" Apr-16 INSTALLE Apr-16 DERAGG May-16 REPLACE	ED SECURITY SYSTEM ED GENERATOR BATTERIES EMERATOR ANNUCATOR FT PUMP 3 NEO LET STATION ED PAREL ED PAREL ED PAREL ED DITF PUMPS ED UITF PUMPS ED INT PUMPS ED NATURAL GAS LINE	\$1,288.06 \$667.04 \$610.57 \$1,482.46 \$3,005.33 \$830.67 \$555.10 \$2,080.85 \$1,130.46 \$756.50 \$1,629.18	REPAR DESCRIPTION Apr-16 DER/GGED PIUMS Main 17 NETALED FRI STATION Main 17 NETALED FRI STATION Station 10 Pium 20 P	\$1,392.91 \$1,073.97 \$859.60 \$1,463.09 \$582.88 \$715.18 \$12,164.02 \$2,246.24 \$37,950.00 \$3,968.13 \$3,982.48
DATE Jan-15 INSTALLE Jan-15 REPLACE Jan-15 RESET J Jan-16 MONITOF Feb-16 FABRICA' Apr-16 IFABRICA' Jun-16 MODIFIEI Jun-16 MODIFIEI Jun-16 CLENNEE Jun-16 CLENNEE Jun-16 CLENNEE	ED SECURITY SYSTEM ED GENERATOR BARTERIES ENERATOR MANULATOR FF PUMP 3 ED LIFT STATON TED PANEL ED LIFT STATON ED MATTRAY, CAS LINE D CHECK YWLYE LIED LIP3 D LIFT STATON D LIFT STATON	\$1,288.06 \$667.04 \$610.57 \$1,482.46 \$3,005.93 \$830.67 \$555.10 \$2,2080.85 \$1,130.46 \$756.50 \$1,629.18 \$28,429.56 \$1,402.69	REPAR DESCRIPTION Apr-16 DERAGGED PUMPS Mer-17 NISTALED NEW CABLE HOLDERS Mission Construction Mission Construction Construction Oct-17 OLEANED ATS AFTER HURRICANE Apr-16 PULLED LPS Jun-16 CLEANED LPT STATON Sep-18 REPLACED LP2 MIRELIER De-18 REPLACED LP2 MIRELIER De-18 REPLACED LP2 MIRELIER De-18 REPLACED LP3 MIRELIER	\$1,392.91 \$1,073.97 \$859.60 \$1,463.09 \$582.88 \$715.18 \$12,164.02 \$2,246.24 \$37,950.00 \$3,966.13 \$3,982.48 \$715.74 \$2,020.88
DATE Jan-15 INSTALLE Jan-15 REPLACE Jan-15 RESETG Mar-15 RESETG Mar-15 RESETG Mar-16 MONTOF Feb-16 FARICA Apr-16 INSTALLE Jan-16 RENAGG May-16 RENAGG Jun-16 RENAGG Jun-16 CLENEE	ED SECURITY SYSTEM ED GENERATOR ANALTERIES SIERATOR ANALOXICOR HEALTER SIERATOR ANALOXICOR HEALTER SIERATOR HEALTER SIERATOR HEALTER SIERATOR ED HATTER VOLKOGER ED HATTER VOLKOGER ED HATTER SIERATOR DI HEALTER DI HATTER SIERATOR HEALTER SIERATOR DI HEALTER HEALTER DI HEALTER HEALTER DI HEALTER	\$1,288.06 \$667.04 \$610.57 \$1,482.46 \$3,005.93 \$830.67 \$555.10 \$2,080.85 \$1,130.46 \$756.50 \$1,629.18 \$28,429.56 \$1,402.69 \$2,012.46	REPAR DESCRIPTION Apr-16 DERAGGED PUMPS Mar-17 NISTALED NEW CABLE HOLDERS May-17 CLANED LIFT STATEN SWITCH OLDERS May-16 CLANED LIFT STATEN SWITCH OLDERS Oct-17 CLEANED ATS AFTER HURRICANE Apr-18 PULLED LP3 Jun-18 CLEANED LIFT STATEN Be-18 REPLACED LP3 MPELLER De-18 REPLACED LP3 MPELLER De-18 REPLACED LP3 MPELLER De-18 REPLACED LP3 MPELLER De-18 REPLACED LP3 MPELLER De-19 PULL NOV CLEAN LP1 De-19 PULL NOV CLEAN LP1 De-19 PULL NOV CLEAN LP1	\$1,392.91 \$1,073.97 \$559.60 \$1,463.09 \$582.88 \$715.18 \$12,164.02 \$2,246.24 \$37,950.00 \$3,968.13 \$3,982.44 \$715.74 \$2,020.88 \$563.98 \$\$537.73
DATE Jan-15 INSTALLE Jan-15 REPLACE Jan-15 RESETG Mar-15 RESETG Mar-15 RESETG Mar-16 RESETG Mar-16 INSTALLE Jan-16 RESETG Mar-16 RESETG Jun-16 NONIFIE Jun-16 REINSTALL Jun-16 REINSTALL Jun-16 REINSTALL Jun-16 CLEANED Jun-16 CLEANED Jun-16 PURCHAR Aug-16 PURCHAR Jun-16 PURCHAR Jun-16 PURCHAR	ED SECURITY SYSTEM ED GENERATOR ANDERNOR FF PLUB SERVICE ANDERNOR FF PLUB SITEM FF PLUB SITEM FF PLUB SITEM ED ANTERS CONCERNING ED ANTERS CONCERNING ED INTERS ED INTERS DI ANTERS DI ELET PLUS ED INT SI DI ES ELET PLUS ELET PLUS ELET PLUS ELET PLUS ELET PLUS ELET PLUS ELET PLUS DI ELET PL	\$1,288.06 \$667.04 \$610.57 \$1,482.46 \$3,005.93 \$830.67 \$555.10 \$2,080.85 \$1,130.46 \$756.50 \$1,130.46 \$756.50 \$1,282,429.56 \$1,402.69 \$2,012.46 \$85,967.55 \$1,280.70	REPAR DESCRIPTION Apr-16 DERAGGED PUMPS Mar-17 NISTALED NEW CABLE HOLDERS May-17 CLEANED LIFT STATON Mar-17 NO POWERTRANSFER SIMICH GLITCH CA-16 DULED LIP Au-19 OLLED LIP Jun-18 CLEANED LIFT STATON Sep-18 REPLACED LIP MPELLER Dec-18 REPLACED LIP MPELLER Dec-18 REPLACED LIP MPELLER Jan-19 HEPLACED LIP HAUDLE May-19 CLEANED LIFT STATON Dec-19 REPLACED LIPT HAUDLE May-19 CLEANED LIFT STATON Dec-19 REPLACED LIPT MADLER May-19 CLEANED LIFT STATON	\$1,392.91 \$1,073.97 \$559.60 \$1,463.09 \$582.88 \$715.18 \$12,164.02 \$2,246.24 \$37,950.00 \$3,968.13 \$3,982.44 \$715.74 \$2,202.88 \$563.98 \$563.98 \$563.73 \$1,573.39
DATE Jan-15 INSTALLE Jan-15 REPLACE Jan-15 RESETG Mar-15 RESETG Mar-16 RESEG Mar-16 RESEG Mar-16 RESEG Jun-16 RESEG Jun-16 RESEG Jun-16 RESEG Jun-16 RESEG Jun-16 RESEG Jun-16 CEENEE Aug-16 CLENNEE Aug-16 CLENNEE Jun-16 RESEG Jun-16 RES	ED SECURITY SYSTEM ED GEREVATOR BATTERES ED GEREVATOR BATTERES ET PARP 3 ED LET STATION ED PARE ED PARE ED PARE ED PARE ED PARE ED MITIBAL CAS ED M	\$1,288.06 \$667.04 \$610.57 \$1,482.46 \$3,005.93 \$830.67 \$555.10 \$2,080.85 \$1,130.46 \$756.50 \$1,629.18 \$28,429.56 \$1,402.69 \$2,012.46 \$85,987.55 \$1,280.70 \$6,292.44	REPAR DESCRIPTION Apr-16 DERAGGED PUMPS Mar-17 NISTALED NEW CABLE HOLDERS May-17 CLANED LIFT STATEN SWITCH OLDERS May-16 CLANED LIFT STATEN SWITCH OLDERS Oct-17 CLEANED ATS AFTER HURRICANE Apr-18 PULLED LP3 Jun-18 CLEANED LIFT STATEN Be-18 REPLACED LP3 MPELLER De-18 REPLACED LP3 MPELLER De-18 REPLACED LP3 MPELLER De-18 REPLACED LP3 MPELLER De-18 REPLACED LP3 MPELLER De-19 PULL NOV CLEAN LP1 De-19 PULL NOV CLEAN LP1 De-19 PULL NOV CLEAN LP1	\$1,392.91 \$1,073.97 \$559.60 \$1,463.09 \$582.88 \$715.18 \$12,164.02 \$2,246.24 \$37,950.00 \$3,968.13 \$3,982.44 \$715.74 \$2,202.88 \$563.98 \$563.98 \$563.73 \$1,573.39
Jan-15 INSTALLE Jan-15 INSTALLE Jan-15 REPLACE Jan-15 RESETG Mar-15 RESETG Mar-16 RESETG Mar-16 RESETG Mar-16 RESETG Mar-16 RESETG Jun-16 RESETG Jun-16 RESETG Jun-16 RESETG Jun-16 RESETG Jun-16 RESETG Jun-16 CLEANEE Aug-16 CLEANEE Jun-16 PULLAM Aug-16 PULLAM Jun-16 PULLAM Jun-16 PULLAM Jun-16 PULLAM Jun-17 PULLAM Jun-17 PULLAM	ED SECURITY SYSTEM ED GENERATOR BATTERES ED GENERATOR BATTERES ET PARPS SED LET STATION TED PAREL ED UTT SUMOS ED UTT SUMOS ED UTT SUMOS ED UTT STATION DO CHECK VALVE ED UTT SECURITY SECURIN	\$1,288.06 \$667.04 \$610.57 \$1,482.46 \$3,005.93 \$830.67 \$555.10 \$2,080.85 \$1,130.46 \$756.50 \$1,629.18 \$28,429.56 \$1,402.69 \$2,012.46 \$85,987.55 \$1,280.70 \$6,292.44 \$918.11 \$9.682.83	REPAR DESCRIPTION Apr:61 DEPARQUEED FUNDS Apr:61 DEPARQUEED FUNDS May 17 OLEANED LIFT STATION May 17 OLEANED LIFT STATION May 17 OLEANED LIFT STATION May 17 OLEANED LIFT STATION May 17 OLEANED LIFT STATION May 18 DEPLACED DEPARTER HURRICANE May 18 REPLACED DEPARTER HURRICANE May 18 DEPLACED DEPARTER TOR May 18 REPLACED DEPARTER TOR May 18 DEPLACED DEPARTER TOR May 18 REPLACED DEPARTER TOR May 18 DEPLACED DEPARTER May 18 REPLACED DEPARTER TOR May 18 DEPLACED DEPARTER TOR May 18 REPLACED DEPARTER TOR May 19 DEPLACED DEPARTER TOR May 19 DEPLACED DEPARTER TOR May 19 DEPLACED DEPARTER May 19 DEPLACED DEPARTER	\$1,392.91 \$1,073.97 \$559.60 \$1,463.09 \$582.88 \$715.18 \$12,164.02 \$2,246.24 \$37,950.00 \$3,968.13 \$3,982.44 \$715.74 \$2,020.88 \$563.98 \$\$537.73
Jan-15 INSTALLE Jan-15 INSTALLE Jan-15 RESETG Jan-15 RESETG Jan-16 REPLACE Jan-16 REPLACE Jan-16 MONTOG Pel-16 FABRICA Apr-16 INSTALLE Jun-16 MONDFE Jun-16 REINSTAL Jul-16 CLEANEE Jun-16 REINSTAL Jun-16 REINSTAL Jul-16 CLEANEE Jul-17 PULL AND Sep-16 REPLACE Jul-17 T PULLAND Aug-17 PULLAND Sug-17 REPLACE Sep-17 REPLACE Sep-17 REPLACE Sep-17 REPLACE	ED SECURITY SYSTEM ED GEREVATOR BATTERES ED GEREVATOR BATTERES ET PADP 3 SED LET STATION TED PAREL ED ATTERP CURRER ED LET BATTER ED LET STATION ED LET STATION D CHECK WWS LINE ED CHECK WWS LI	\$1,283,06 \$667,04 \$610,577 \$1,482,46 \$3,005,93 \$3830,677 \$555,10 \$2,080,55 \$1,130,05,93 \$2,082,45 \$776,50 \$1,402,99 \$2,012,46 \$2,597,55 \$1,1200,707 \$6,292,44 \$2,959,875,55 \$1,200,707 \$6,292,44 \$2,9682,83 \$601,40 \$2,133,667,407 \$2,137,407,407 \$2,137,407,407 \$2,137,407,407 \$2,137,407,407 \$2,147,407,407 \$2,147,407,407,407 \$2,147,407,407,407,407,407,407,407,407,407,4	REPAR DATE DESCRIPTION Apr-16 DERAGGED PUMPS Mar-17 NISTALED NEW CABLE HOLDERS May-17 CLAHED LIFT STATION SWITCH DUTCH CADE DATE AND AND ADDRESS May 17 CLAHED LIFT STATION SWITCH DUTCH CADE DATE AND AND ADDRESS Jun-18 CLAHED LIFT STATION Sep-18 REPLACED LP2 MPELLER Date-18 REPLACED LP3 MPELLER Date-19 PULL AND CLEAN LP1 Date-19 DUTCH DULER Date-19 DATE DULER Date-19 DATE DULER Date-19 DATE DULER Date-19 DATE DULER Date-19 DATE DULER	\$1,392.91 \$1,073.97 \$559.60 \$1,463.09 \$582.88 \$715.18 \$12,164.02 \$2,246.24 \$37,950.00 \$3,968.13 \$3,982.44 \$715.74 \$2,202.88 \$563.98 \$563.98 \$563.73 \$1,573.39
DATE Jan-15 INSTALL Jan-15 REPLAC Jan-15 REPLAC Jan-15 REPLAC Jan-16 REPLAC Jan-17 REPLAC Sep-17 REPLAC	ED SECURITY SYSTEM ED GENERATOR BATTERES ED GENERATOR BATTERES FT PAMP 3 400 LET STATION TED PAREL ED VATERY CLARGER ED UTF DURS ED UTF DURS ED UTF DURS ED UTF DURS ED UTF DURS ED UTF DURS D UTF STATION D ET STATION D ET STATION D ET STATION D ENERVERER AND OVERLOAGS D CLEME UTF DURS D ENERVERER AND OVERLOAGS D CLEME UTF STATION D ENERVERER AND OVERLOAGS D CLEME UTF STATION D ENERVERER AND OVERLOAGS D CLEME UTF STATION D ENERVERER AND OVERLOAGS D ELEMENT AND ATTERES D MOL CLEMED UTF PUMPS	\$1,288,06 \$667,04 \$610,57 \$1,482,46 \$33,005,39 \$33,067 \$555,10 \$1,432,46 \$7766,59,18 \$2,040,85 \$1,432,46 \$746,59,18 \$2,429,56 \$1,402,49 \$1,402,49 \$1,402,49 \$1,402,49 \$1,280,70 \$6,282,44 \$18,112,30 \$6,282,44 \$18,112,30 \$6,213,56 \$1,019,78 \$1,112,30\$\$1,112,30\$\$1,112,3	REPAR DESCRIPTION Apr-16 DEPROGED PUMPS Mar-17 NESTALED FEW CARLE HOLDERS Mar-17 NESTALED FEW CARLE HOLDERS Mar-17 NESTALED FEW CARLE HOLDERS Mar-18 DEPORT Jun-18 CARLED LP3 Jun-18 CELANED LFT STATON SCHEME DEFINITION SCHEME DESCRIPTION Jun-19 NISTALED SECURITY SYSTEM	\$1,392,91 \$1,073,97 \$5856,66 \$1,4463,00 \$5,822,88 \$715,116 \$12,144,00 \$2,246,24 \$715,715 \$3,982,44 \$715,74 \$3,982,44 \$715,77 \$2,020,88 \$533,77 \$1,573,38 \$537,77 \$1,573,38 \$537,77 \$1,573,38 \$537,77 \$1,573,38 \$537,77 \$1,573,38 \$537,77 \$1,573,38 \$537,77 \$1,573,38 \$537,77 \$1,573,38 \$537,77 \$1,573,38 \$537,77 \$1,573,38 \$537,573,58 \$537,575,575,575,575,575,575,575,575,575,
Jan-15 INSTALLE Jan-15 INSTALLE Jan-15 REPLOCATION Jan-15 REPLOCATION Jan-16 REPLOCATION Mar-15 RESET G Mar-16 RESET G May-16 DERAGE <	ED SECURITY SYSTEM ED GENERATOR ANATTERIES SIERATOR ANATTERIES SIERATOR ANATTERIES SIERATOR ANADELSTOR HER LIFT SATTON HED LIFT SATTON ED NATTERY CHARGER ED UIT TURNS ED UIT SATTON DI CALENT DI LIFT PURPS DI CALENT DI LIFT PURPS DI CALENT DI LIFT PURPS DI CALENT DI AND ANATTERIES DI CALENT DI ANTER HURICAME ED DI CALENT DI DI CALENTO DI CALENTO ANTER HURICAME DI DI CALENTO DI CALENTO DI ANTERIES DI CALENTO PIANTE DI CALENTO DI CALENTO DI CALENTO DI CALENTO D	\$1,288,06 \$667,04 \$610,57 \$1,482,46 \$33,005,33 \$33,067 \$555,10 \$1,432,46 \$7766,528 \$1,432,46 \$766,528 \$1,432,46 \$1,432,49 \$1,432,49 \$1,432,49 \$1,432,49 \$1,432,49 \$1,432,49 \$1,432,49 \$1,432,49 \$1,432,49 \$1,432,49 \$1,432,49 \$1,280,70 \$6,282,44 \$1,829,47 \$1,280,70 \$6,282,44 \$1,112,30 \$1,112,30 \$1,112,30 \$1,112,30 \$1,112,30 \$1,112,30 \$1,112,30 \$1,112,30 \$1,112,30 \$1,112,30 \$1,112,30 \$1,112,30 \$1,112,30 \$1,112,30 \$1,112,30 \$1,112,30 \$1,112,30 \$1,112,30 \$1,112,45 \$1,112,45 \$1,112,45 \$1,112,45 \$1,112,45 \$1,112,45 \$1,120,45\$\$1,120,45\$\$1,1	REPAR DATE DESCRIPTION Apr-16 DERAGGED PUMPS Mar-17 NETALED NEW CARE HOLDERS Mar-17 NETALED NEW CARE HOLDERS Mar-17 NETALED NEW CARE HOLDERS Mar-18 DREPAGED LP3 Jun-18 CLEANED LPT STATION Sep-18 REPLACED LP3 Jun-18 CLEANED LPT STATION Sep-18 REPLACED LP3 MPELLER Date 18 REPLACED LP3 MPELLER Date 19 REPLACED LP3 MPELLER Date 19 REPLACED LP3 MPELLER Date 19 CLEANED LPT STATION Dec-19 PULL AND CLEAN LP1 Dec-19 PULL AND CLEAN LP1 DEC-	\$1,392,91 \$1,073,97 \$5856,64 \$1,463,00 \$5822,88 \$715,116 \$12,144,00 \$2,246,24 \$37,950,00 \$3,3982,44 \$715,74 \$3,3982,44 \$715,77 \$2,0202,88 \$5837,77 \$1,573,35 \$71,810,22 \$537,75,00 \$537,77,\$1,573,55 \$71,810,22 \$537,75,00 \$537,77,\$1,573,55 \$537,75,573,55 \$1,574,55 \$1,575,55 \$1,575,55 \$1,575,55 \$1,575,55 \$1,575,55 \$1,575,555,555,555,555,555,555,555,555,55
Jan-15 INSTALLE Jan-15 INSTALLE Jan-15 REPLOT Jan-15 REPLOT Jan-15 REPLOT Jan-16 REPLOT Jan-16 REPLOT Jan-16 REPLOT Jan-16 REPLOT Jan-16 REPLOT Jan-16 REPLOT Jun-16 REPLOT Jun-17 PULL AND Jul-17 PULL AND Jul-18 PULLDO Jul-18 PULLDO </td <td>ED SECURITY SYSTEM D GENERATOR BATTERIES D GENERATOR BATTERIES POLICIANO SECURITY STATEMAN SECURITY STATEMAN SECURITY STATEMAN D BATTERIANS D BATTERIANS D CHECK VLVE LID LID D MITTERIA GENER D CHECK VLVE LID LID D CHECK VLVE LID LID D CHECK VLVE LID LID D CHECK VLVE D CHECK VL</td> <td>\$1,288,06 \$667,04 \$610,57 \$1,482,46 \$3,000,33 \$33,000,33 \$3555,100,346 \$766,553 \$1,629,18 \$28,429,68 \$1,402,69 \$2,012,46\$ \$2,012,46\$</td> <td>REPAR DATE DESCRIPTION Ar-18 DERAGOED PUMPS Her-19 NOTALED NEW CARLE HOLDERS May-17 CLEANED LIFT STATION May-17 CLEANED LIFT STATION Cot-17 CLEANED LIFT STATION Cot-17 CLEANED LIFT STATION May-18 DEVACED LIFT STATION Sep-18 REPLACED DEVMELLER Date: 18 REPLACED DEVMELLER Date: 18 REPLACED DEVMELLER Date: 18 REPLACED LIFT STATION Dec-19 UFDATE DULER Date: 19 LIANO CLEANED LIFT STATION Dec-19 UFDATE DULER Date: DESCRIPTION Date: DESCRIPTION Date: DESCRIPTION Date: DESCRIPTION Fab-16 REPLACED DEVMELLER Date: DESCRIPTION Fab-16 REPLACED DEVMELLER Date: DESCRIPTION Nov-16 REPLACED DEVMELLER Date: DESCRIPTION Date: DESCRIPTION Fab-16 REPLACED DEVMELT Date: DESCRIPTION Fab-16 REPLACED DEVMELT Date: DESCRIPTION Date: DESCRIPTION Fab-16 REPLACED DEVMELT</td> <td>\$1,392,91 \$1,073,97 \$595,66 \$582,84 \$757,51 \$317,140,25 \$73,757,950,07 \$3,362,44 \$73,157,752,020,86 \$553,392,46 \$553,392,46 \$553,392,46 \$553,392,46 \$553,397,65 \$1,573,35 \$1,573,55 \$1,575,55\$ \$1,575,5</td>	ED SECURITY SYSTEM D GENERATOR BATTERIES D GENERATOR BATTERIES POLICIANO SECURITY STATEMAN SECURITY STATEMAN SECURITY STATEMAN D BATTERIANS D BATTERIANS D CHECK VLVE LID LID D MITTERIA GENER D CHECK VLVE LID LID D CHECK VLVE LID LID D CHECK VLVE LID LID D CHECK VLVE D CHECK VL	\$1,288,06 \$667,04 \$610,57 \$1,482,46 \$3,000,33 \$33,000,33 \$3555,100,346 \$766,553 \$1,629,18 \$28,429,68 \$1,402,69 \$2,012,46\$ \$2,012,46\$	REPAR DATE DESCRIPTION Ar-18 DERAGOED PUMPS Her-19 NOTALED NEW CARLE HOLDERS May-17 CLEANED LIFT STATION May-17 CLEANED LIFT STATION Cot-17 CLEANED LIFT STATION Cot-17 CLEANED LIFT STATION May-18 DEVACED LIFT STATION Sep-18 REPLACED DEVMELLER Date: 18 REPLACED DEVMELLER Date: 18 REPLACED DEVMELLER Date: 18 REPLACED LIFT STATION Dec-19 UFDATE DULER Date: 19 LIANO CLEANED LIFT STATION Dec-19 UFDATE DULER Date: DESCRIPTION Date: DESCRIPTION Date: DESCRIPTION Date: DESCRIPTION Fab-16 REPLACED DEVMELLER Date: DESCRIPTION Fab-16 REPLACED DEVMELLER Date: DESCRIPTION Nov-16 REPLACED DEVMELLER Date: DESCRIPTION Date: DESCRIPTION Fab-16 REPLACED DEVMELT Date: DESCRIPTION Fab-16 REPLACED DEVMELT Date: DESCRIPTION Date: DESCRIPTION Fab-16 REPLACED DEVMELT	\$1,392,91 \$1,073,97 \$595,66 \$582,84 \$757,51 \$317,140,25 \$73,757,950,07 \$3,362,44 \$73,157,752,020,86 \$553,392,46 \$553,392,46 \$553,392,46 \$553,392,46 \$553,397,65 \$1,573,35 \$1,573,55 \$1,575,55\$ \$1,575,5
Jan-15 NOTALLI Jan-15 NOTALLI Jan-15 REPLATION Jan-15 REPLATION Jan-15 REPLATION Jan-16 REPLATION Jan-16 NOTALLI Jan-17 NOTALLINA Jan-17 NOTALLINA Jan-18 NOTALLINA Jan-	ID SECURITY SYSTEM ID GENERATOR BATTERES ID GENERATOR BATTERES ID GENERATOR BATTERES ID GENERATOR ID ID GENERATOR IEED LET STATION ID PATER ID PATER ID PATER ID MITHAL CASE ID REVIEWS ID REVIEWS ID REVIEWS ID LET STATION AFTER HURSICAME ID REVIEWS ID VIET ID MITHAL ID CLEME IN IT PLAPS ID VIET ID MITHAL ID MITHA	\$1,288,06 \$667,04 \$610,57 \$1,482,46 \$555,10 \$1555,10 \$1555,10 \$1555,10 \$1555,10 \$1555,10 \$152,000,36 \$1555,10 \$152,000,36 \$11,000,30 \$1903,57 \$1,000,70 \$10,000,000,000 \$10,000,000,000 \$10,000,000,000,000 \$10,000,000,000,000,000 \$10,000,000,000,000,000,000,000,000,000,	REPAR DATE DESCRIPTION Ar-16 DEPAGOED PUMPS Her 17 NUTAILED NEW CARLE HOLDERS Her 17 OLEANED LIFT STATION May 17 OLEANED LIFT STATION OC-17 OLEANED LIFT STATION Ar-18 NETALLED P3 Jun-18 NETALLED P3 Date Station PAPLAGED D41 NMFELLER De-18 REPLACED D41 NMFELLER De-18 REPLACED D41 NMFELLER Date 18 REPLACED D41 NMFELLER D41 NMFELLED S4CURTY SYSTEM Feb-18 REPLACED D41 NMFELLER D41 D41 NMFELLED S4CURTY SYSTEM Feb-18 REPLACED D41 NMFELLER D41 D41 D41 D41 D41 D41 D41 D41 D41 D41	\$1,392,91 \$1,073,97 \$1,590,60 \$1,510,500,500 \$1,510,500,500,500,500,500,500,500,500,50
Jan-15 NOTALLE Jan-15 NOTALLE Jan-15 REPLOT Jan-15 RESETG Min-16 RESETG Min-16 RESETG Man-16 RESETG Jan-16 RESETG Jan-17 CIARRA Aug-16 RESETG Jan-18 PULCO Jan-18 PULCO Jan-18 PULCO Jan-18 PULCO Jan-18 REDUCC Jan-18 REDUCC Jan-18 RESETG Jan-18 RESETG </td <td>D SECURITY SYSTEM D GENERATOR BATTERES D GENERATOR BATTERES TO GENERATOR BATTERES TO DEFENDATION TO DEFENDATION TO PARE D DATES CONTRACTOR D DATES D DATES</td> <td>\$1,288,06 \$677,04 \$101257 \$13,005,02 \$2,000,05 \$1,005,05\$\$1,005,05</td> <td>REPAR DATE DESCRIPTION Apr-16 DEPAGOED PUMPS May 17 OLEANED LIFT STATION May 17 OLEANED LIFT STATION May 17 OLEANED LIFT STATION OC+17 OLEANED LIFT STATION May 18 REPLACED DEPAGOEN May 18 REPLACED DEPAGOENT May 18 REPLACED DEPAGOENT Date DESCRIPTION Date 18 REPLACED DEPAGOENT DATE DESCRIPTION DATE DATE DATE DATE DESCRIPTION DATE</td> <td>\$1,382,91 \$1,073,97 \$1,850,86 \$1,640,55 \$1,640,55 \$1,164,00 \$2,246,24 \$3,795,94 \$1,573,38 \$1,573,38 \$1,573,38 \$1,573,38 \$1,573,38 \$1,573,38 \$1,573,38 \$1,573,38 \$1,573,38 \$1,573,38 \$1,573,38 \$1,573,38 \$1,573,38 \$1,573,38 \$1,573,38 \$1,573,38 \$1,573,38 \$1,573,58 \$1,575,58 \$1,575,58\$ \$1,575,58\$ \$1,575,58\$ \$1,575,58\$ \$1,575,58\$ \$1,575,58\$ \$1,575,58\$ \$1,575,58\$ \$1,575,58\$ \$1,575,58\$ \$1,575,58\$ \$1,575,58\$ \$1,575,58\$ \$1,575,58\$ \$1,575,58\$ \$1,575,58\$ \$1,575,58\$ \$1,575,58\$\$1,575,58\$ \$1,575,58\$\$1,575,58\$ \$1,575,58\$\$1,575,58\$ \$1,</td>	D SECURITY SYSTEM D GENERATOR BATTERES D GENERATOR BATTERES TO GENERATOR BATTERES TO DEFENDATION TO DEFENDATION TO PARE D DATES CONTRACTOR D DATES D DATES	\$1,288,06 \$677,04 \$101257 \$13,005,02 \$2,000,05 \$1,005,05\$\$1,005,05	REPAR DATE DESCRIPTION Apr-16 DEPAGOED PUMPS May 17 OLEANED LIFT STATION May 17 OLEANED LIFT STATION May 17 OLEANED LIFT STATION OC+17 OLEANED LIFT STATION May 18 REPLACED DEPAGOEN May 18 REPLACED DEPAGOENT May 18 REPLACED DEPAGOENT Date DESCRIPTION Date 18 REPLACED DEPAGOENT DATE DESCRIPTION DATE DATE DATE DATE DESCRIPTION DATE	\$1,382,91 \$1,073,97 \$1,850,86 \$1,640,55 \$1,640,55 \$1,164,00 \$2,246,24 \$3,795,94 \$1,573,38 \$1,573,38 \$1,573,38 \$1,573,38 \$1,573,38 \$1,573,38 \$1,573,38 \$1,573,38 \$1,573,38 \$1,573,38 \$1,573,38 \$1,573,38 \$1,573,38 \$1,573,38 \$1,573,38 \$1,573,38 \$1,573,38 \$1,573,58 \$1,575,58 \$1,575,58\$ \$1,575,58\$ \$1,575,58\$ \$1,575,58\$ \$1,575,58\$ \$1,575,58\$ \$1,575,58\$ \$1,575,58\$ \$1,575,58\$ \$1,575,58\$ \$1,575,58\$ \$1,575,58\$ \$1,575,58\$ \$1,575,58\$ \$1,575,58\$ \$1,575,58\$ \$1,575,58\$ \$1,575,58\$\$1,575,58\$ \$1,575,58\$\$1,575,58\$ \$1,575,58\$\$1,575,58\$ \$1,
Dan-16 NSTALLE Jan-16 NSTALLE Jan-17 NSTALLE Jan-18 NSTALE <	D SECURITY SYSTEM D GEREVICE BATTERES D GEREVICE BATTERES FT RAPS 3 EED LET STATION EED LET STATION EED LET STATION EED LET STATION D D CHECK VALVE D D CHECK VALVE D CHECK VALV	\$1,288,06 \$67,04 \$10127 \$13,005,02 \$2,000,05 \$1,005,05 \$1,005,05 \$13,005,05 \$14,005,05 \$14,005,05 \$14,005,05 \$12,000,05 \$	REPAR DESCRIPTION Apr-10 DEPAGOED PUMPS INF DESCRIPTION Apr-10 DEPAGOED PUMPS INF TO CEANED LIFT STATION July 17 NO COMBENT STATION Control CLANED LIFT STATION Control CLANED LIFT STATION Apr-18 PULLED LP3 Jun-18 CEANED LIFT STATION De-18 REPLACED LP1 MIPSLER De-18 REPLACED LP1 MIPSLER De-19 REPLACED LP1 MIPSLER De-19 PULL AND CLEAN LP1 De-19 STATION Apr-16 INSTALLED SECURITY SYSTEM Fab-16 NETALLED SECURITY SYSTEM Fab-17 NETALLED SECURITY SYSTEM Fab-16 NETALLED SECURITY SYSTEM Fab-17 NETALLED SECURITY SYSTEM Fab-16 NETALLED SECURITY SYSTEM Fab-17 NETALLED SECURITY SYSTEM Fab-16 NETALLED SECURITY SYSTEM Fab-17 NETALLED SECURITY SYSTEM Fab-17 NETALED SECURITY SYSTEM Fab-17 NETALLED SECURITY SYST	\$1,392,91 \$1,073,97 \$1,073,97 \$1,483,00 \$22,862,04 \$75,75,74 \$22,862,04 \$33,982,44 \$75,77,74 \$2,020,84 \$33,982,44 \$75,77,74 \$2,020,84 \$33,982,44 \$75,77,74 \$3,082,15 \$1,00,22 \$1,00
ал-15 КУТАЦЦА Јал-15 КУТАЦЦА Јал-15 КУТАЦЦА Јал-15 КУТАЦЦА Јал-15 КУТАЦЦА Јал-15 КУТАЦЦА КУТА Јал-15 КУТАЦА Јал-16 КУ	ED SECURITY SYSTEM ED GENERATOR BATTERES ED GENERATOR BATTERES ET PAMPA SED LET STATION TED PAREL ED VATERY CLARGER ED UTF DURS ED EXPERENCE AND OVERLOAGS D CLEME UTF PURPS D OLEMED UTF PURPS D	\$1,288,06 \$697,034 \$1,482,48 \$1,482,48 \$2,080,38 \$1,482,48 \$2,080,38 \$1,482,48 \$1,482,49 \$1,629,18\$\$1,629,18\$\$1,629,	REPAR DATE DESCRIPTION Ar-18 DERAGOED PUMPS Ner-17 DETAILED NEW CARLE HOLDERS Ner-17 OLEANED LIFT STATION UN-17 OLEANED LIFT STATION OC-17 OLEANED LIFT STATION OL-17 OLEANED LIFT STATION Sep-18 REPLACED DATE NOT NERVICE DATE NOT DE-18 REPLACED DATE NOT DE-18 REPLACED DATE NOT DE-19 REPLACED DATE NOT DE-19 REPLACED LIFT STATION DE-19 REPLACED LIFT STATION DE-19 ULANO CLEANED LIFT STATION DE-19 ULANO CLEANED LIFT STATION DE-19 REPLACED DATE NOT DE-19 REPLACED DATE NOT NOT DE-19 REPLACED DATE NOT NOT DE-19 REPLACED DATE NOT NOT NOT DE-19 REPLACED DATE NOT	\$1,392,91 \$1,073,97 \$1,463,00 \$22,262,24 \$35,800,00 \$22,262,24 \$35,800,00 \$22,262,24 \$35,800,00 \$22,262,24 \$35,800,00 \$35,382,24 \$35,800,00 \$57,810,02 \$71,810,02 \$53,372,45 \$35,357,45 \$55,0
Jan-15 NBTALLE Jan-15 NBTALLE Jan-15 NBTALLE Jan-16 NBTALLE Jan-17 NBTALLE	D SECURITY SYSTEM D DELEVITY SYSTEM D DELEVITY SYSTEM D DELEVITY SYSTEM D DELEVITY SYSTEM SED LET STATCON TED PAREL D DATER AND SECURITY SYSTEM D DATE AND SECURITY SYSTEM D D DATE AND SECURITY SYSTEM D DATE AND SECURITY SYSTEM D D	\$1,288,06 \$697,04 \$1,402,46 \$1,402,46 \$2,060,55 \$1,103,46 \$1,203,46 \$1,103,46 \$1,203,46 \$1,203,46 \$1,203,46 \$1,203,47 \$1,203,46 \$1,203,47 \$1,203,47 \$1,203,47 \$1,203,47 \$1,203,47 \$1,103,47\\\$1,103,47\\\$1,103,47\\\$1,103,47\\\$1,103,47\\\$1,103,47\\\$1,103,4	REPAR DESCRIPTION An-18 DERAGED PUMPS An-18 DERAGED PUMPS May 17 OLEANED DUTS STATION May 17 OLEANED LIFT STATION May 17 OLEANED LIFT STATION May 17 OLEANED LIFT STATION May 17 OLEANED LIFT STATION May 18 PULCED DENSER SWITCH OLITCH May 18 PULCED LIFT STATION May 18 PULCED LIFT STATION May 18 PULCED LIFT STATION May 19 OLEANED LIFT STATION May 19 OLEANED LIFT STATION May 19 OLEANED LIFT STATION May 19 OLEANED LIFT STATION May 19 OLEANED LIFT STATION May 19 OLEANED LIFT STATION May 19 OLEANED LIFT STATION May 19 OLEANED LIFT STATION May 19 OLEANED LIFT STATION May 19 OLEANED LIFT STATION May 19 OLEANED LIFT STATION May 19 OLEANED LIFT STATION May 19 OLEANED LIFT STATION May 19 OLEANED LIFT STATION May 19 OLEANED LIFT STATION May 19 OLEANED LIFT STATION May 19 OLEANED LIFT STATION May 19 OLEANED LIFT STATION May 19 OLEANED LIFT STATION May 19 OLEANED LIFT STATION May 19 OLEANED LIFT STATION May 17 OLEANED LIFT STATION May 19 OLEANED LIFT STATION May 17 OLEANED LIFT STATION May 19 OLEANED LIFT STATION Ma	\$1,925,93 \$1,925,94 \$5,956,557 \$1,433,00 \$2,957,516 \$1,125,126 \$2,957,158 \$1,125,126 \$2,957,158 \$2,126,22 \$2,145,226 \$2,145,226 \$2,145,126 \$3,145,126
DATE Jan-15 INSTALLI Jan-15 REPLATION Jan-15 REPLATION Jan-15 REPLATION Jan-15 REPLATION Jan-16 NORTHALI Sep-17 REPLACE Sep-17 REPLACE Sep-18 REPLARIE Jan-19 RULELIO	D SECURITY SYSTEM D GENERATOR BATTERES D GENERATOR BATTERES D GENERATOR BATTERES D GENERATOR BATTERES D GENERATOR SED LET STATON D MATERIAL GENERATOR D MATERIAL GENERATOR D MATERIAL GENERATOR D MATERIAL GENERATOR D CHECK VILYE D CHECK	\$1,288,05,8 \$670,027 \$1,482,46 \$3,005,33 \$283,057 \$285,012 \$28,027 \$28,027 \$28,027 \$29,027 \$20,027 \$	REPAR DESCRIPTION Ar-18 DERAGED PUMPS Her-15 NUTAILED NEW CARLE HOLDERS Her-17 OLEANED LIFT STATION May-17 OLEANED LIFT STATION Col-17 OLEANED LIFT STATION Col-17 OLEANED LIFT STATION Col-17 OLEANED LIFT STATION Col-18 REPLACED DEVINERATION De-18 REPLACED DEVINERATION De-18 REPLACED DEVINERATION De-19 REPLACED LIFT STATION Col-19 ULANO CLEANED LIFT STATION De-19 REPLACED LIFT STATION De-19 ULANO CLEANED LIFT STATION NO-15 REPLACED OF UNATOR STATION NO-15 REPLACED NO	\$1,325,31 \$1,373,353,354 \$1,443,00 \$5,822,84 \$7,151,44,02 \$3,194,02 \$3,392,44 \$7,151,44,02 \$3,392,44 \$7,151,44,02 \$3,392,44 \$7,151,44,02 \$3,392,44 \$7,151,44,02 \$3,392,44 \$3,151,51,44 \$5,392,45 \$1,573,393 \$1,573,393 \$1,573,393 \$1,573,393 \$1,573,393 \$1,573,393 \$1,203,55 \$5,550,620,550,620,550,620,550,620,550,550,550,550,550,550,550,550,550,5
DATE Jan-15 INSTALLI Jan-15 REPLACIONE Jan-15 REPLACIONE Jan-15 REPLACIONE Jan-15 REPLACIONE Jan-16 NORTALI Jan-17 NORTALI Jan-18 NORTALI Jan-18 NORTALI Jan-18 NORTALI Jan-18 NORTALI Jan-18 NORTALI	D SECURITY SYSTEM D GENERATOR BATTERES D GENERATOR BATTERES D GENERATOR BATTERES FT PARP 3 SED LET STATION TED PARE D D MITER CLARGER D MITER CLARGER	\$1,288,05,87,05,38,38,38,38,38,38,38,38,38,38,38,38,38,	REPAR DATE DESCRIPTION Ar-16 DEPAGOED PUMPS Her 19 NOTALED NEW CARLE HOLDERS Her 19 NOTALED NEW CARLE HOLDERS Har 19 NOTALED NEW CARLE Date 18 REPLACED OF INFORMATION Bar 19 NOTALED NOTATION Bar 19 NOTALED DATE HAR 19 NOTALED NOTATION Date 19 NOTALED NOTATION HAR 19 NOTALED SCHUTT STATION Date 19 NOTALED SCHUTT STATION Date 19 NOTALED SCHUTT STATION HAR 19 NOTALED SCHUTT STATION Date 19 NOTALED SCHUTT STATION Date 19 NOTALED SCHUTT STATION HAR 19 NOTALED NOTALED SCHUTT STATION HAR 19 NOTALED NOTALED SCHUTT STATION HAR 19 NOTALED	\$1,322,31 \$1,323,30 \$1,453,60 \$5,428,80 \$7,15,144,02 \$3,527,550,00 \$3,592,80 \$7,554,00 \$2,200,30 \$3,392,44 \$7,575,74 \$2,200,30 \$3,392,44 \$7,575,74 \$1,573,30 \$1,573,30 \$5,574,50 \$5,554,60 \$5,554,60 \$5,554,60 \$5,554,60 \$5,554,60 \$5,554,60 \$5,554,60 \$5,554,60 \$5,554,60 \$5,554,60 \$5,554,50\$\$5,5555\$\$5,555\$\$5,555\$\$5,555\$\$5,555\$\$5,555\$\$5,555\$\$5,555\$\$5,555\$\$5,555\$\$5,555\$\$5,555\$\$5,555\$\$\$5,555\$\$\$5,555\$\$\$5,555\$\$\$5,555\$\$\$5,555\$\$\$\$5,555\$\$\$\$5,555\$\$\$\$5,555\$\$\$\$\$5,555\$\$\$\$\$\$
DATE Jan-15 RISTALLE Jan-15 RISTALLE Jan-15 RISTALLE Jan-15 RISTALLE Jan-16 RISTALLE Jan-16 RISTAL Jan-16 RISTAL Jan-10 RISTAL	D SECURITY SYSTEM D GENERATION BATTERES D GENERATION BATTERES FT PAMP 3 SED LET STATION TED PAREL D D TED PAREL D D D TED PAREL D D D TED PAREL D D D D D D TED PAREL D D D D D D D D D D D D D D D D D D D	\$1,288,05,87,05,37,37,482,46,37,37,482,46,37,37,35,35,37,35,35,37,35,35,37,35,35,37,35,35,37,35,35,37,35,35,37,35,35,37,35,35,37,35,35,37,35,35,37,35,35,37,35,35,37,35,35,35,35,35,35,35,35,35,35,35,35,35,	REPAR DATE DESCRIPTION Ar-16 DEPAGGED FUNDS Her 19 RETAILED NEW CABLE HOLDERS May 17 CLEANED LIFT STATION Jul 17 NO POWERTRANSFER SWITCH OLITCH Oct 17 CLEANED LIFT STATION Her 19 REPLACED LIPT STATION Ar-18 REPLACED LIPT MELLER Date 18 REPLACED LIPT MINELLER Date 18 REPLACED LIPT MINELLER Date 18 REPLACED LIPT MINELLER Date 18 REPLACED LIPT MINELLER Date 19 REPLACED LIPT MINELLER Date 19 REPLACED LIPT MINELLER Date 19 REPLACED LIPT MINELLER Date 19 REPLACED LIPT MANULE May 19 CLEANED LIPT STATION Date 19 LIPT DATE DATE Date 19 REPLACED LIPT MATCH Date 19 REPLACED LIPT MATCH Date 19 REPLACED LIPT MATCH Date 19 REPLACED LIPT MINELLER Date 19 REPLACED LIPT MATCH Date 19 REPLACED LIPT MATCH Date 10 LIPT DATE Date 19 REPLACED LIPT MATCH Date 19 REPLACED LIPT MINELLER Date 19 REPLACED LIPT MINELLER Date 10 REPLACED LIPT MINELLER DA	\$1,392,91 \$1,373,97 \$1,453,97 \$1,453,97 \$1,453,97 \$1,453,97 \$1,21,46,42 \$1,27,464,02 \$1,27,464,02 \$1,27,464,02 \$1,27,464,02 \$1,377,48,02 \$1,311,01 \$1,311,01 \$1,311,01 \$1,311,01 \$1,321,02 \$1,311,01 \$1,321,01\$\$1,321,01
алт 5 INSTALLE Jan 15 INSTALLE Jan 15 INSTALLE Jan 15 INSTALLE Jan 15 INSTALLE Jan 15 INSTALLE INSTALLE INSTALLE Jan 16 INSTALLE AND 16 INSTALLE AND 16 INSTALLE AND 16 INSTALLE Jan 16 INSTALLE AND 16 INSTALLE Sep	D SECURITY SYSTEM D GENERATOR BATTERES D GENERATOR BATTERES TO GENERATOR BATTERES TO D GENERATOR BATTERES SED LET STATION DED LET D ANEL D D ATEC VIEW SEL D ATEC V	\$1,288,06 \$60,07 \$1,482,48 \$1,482,48 \$1,482,48 \$1,482,48 \$1,482,48 \$1,482,48 \$1,482,48 \$1,492,68\$\$1,495,68	REPAR DAT: DESCRIPTION Ar-18 DERAGOED PUMPS Ner-17 NUTAILED NEW CARLE HOLDERS Ner-17 CLEANED LIFT STATION May-17 CLEANED LIFT STATION Co-17 CLEANED LIFT STATION Co-17 CLEANED LIFT STATION Co-18 REPLACE DIFT STATION Sag-18 REPLACE DIFT NUTAILER Date: BEPLACE DIFT NUTAILER Date: BEPLACE DIFT NUTAILER Date: DIFT STATION Date: DIFT DIFT DIFT DIFT DIFT DIFT DIFT DIFT	\$1,322,31 \$1,323,30 \$1,453,60 \$5,428,80 \$7,15,144,02 \$3,527,550,00 \$3,592,80 \$7,554,00 \$2,200,30 \$3,392,44 \$7,575,74 \$2,200,30 \$3,392,44 \$7,575,74 \$1,573,30 \$1,573,30 \$5,574,50 \$5,554,60 \$5,554,60 \$5,554,60 \$5,554,60 \$5,554,60 \$5,554,60 \$5,554,60 \$5,554,60 \$5,554,60 \$5,554,60 \$5,554,50\$\$5,5555\$\$5,555\$\$5,555\$\$5,555\$\$5,555\$\$5,555\$\$5,555\$\$5,555\$\$5,555\$\$5,555\$\$5,555\$\$5,555\$\$5,555\$\$\$5,555\$\$\$5,555\$\$\$5,555\$\$\$5,555\$\$\$5,555\$\$\$\$5,555\$\$\$\$5,555\$\$\$\$5,555\$\$\$\$\$5,555\$\$\$\$\$\$
Jan-15 NSTALLE Jan-15 REPLACE Jan-15 REPLACE Jan-15 REPLACE Jan-15 REPLACE Jan-16 REPLACE Jan-16 NSTALLE Ap-16 DERAGO May-16 REPLACE Jan-16 MANNE Ap-16 DERAGO Jan-16 MANNE Ap-17 DERAGO Jan-16 MANNE Ap-17 DERAGO Jan-18 MANNE Ap-17 DERAGO Jan-18 MANNE Ap-17 DERAGO Jan-18 MANNE Ap-18 DERAGO Jan-18 MANNE Ap-18 DERAGO DC-18 REPLACE Jan-19 MERDA Jan-19 MERDA J	D SECURITY SYSTEM D GENERATOR BATTERIES D GENERATOR BATTERIES D GENERATOR BATTERIES D GENERATOR BATTERIES D GENERATOR D GENERATOR D MATTERIA GENERATOR D MATTERIA GENERATOR D MATTERIA GENERATOR D MATTERIA GENERATOR D CHECK VLVSE LED L/J LUT STATION D CLEAN LUFT PUMPS D GUEAN LUFT PUMPS D GU	\$1,229,024 \$267,027 \$14,422,46 \$3,005,33 \$263,025 \$14,622,46 \$25,005,25 \$1,102,45 \$2,012,45 \$2,0	REPAR DATE DESCRIPTION Ar-16 DEPAGGED FUNDS Her 19 RETAILED NEW CABLE HOLDERS May 17 CLEANED LIFT STATION Jul 17 NO POWERTRANSFER SWITCH OLITCH Oct 17 CLEANED LIFT STATION Her 19 REPLACED LIPT STATION Ar-18 REPLACED LIPT MELLER Date 18 REPLACED LIPT MINELLER Date 18 REPLACED LIPT MINELLER Date 18 REPLACED LIPT MINELLER Date 18 REPLACED LIPT MINELLER Date 19 REPLACED LIPT MINELLER Date 19 REPLACED LIPT MINELLER Date 19 REPLACED LIPT MINELLER Date 19 REPLACED LIPT MANULE May 19 CLEANED LIPT STATION Date 19 LIPT DATE DATE Date 19 REPLACED LIPT MATCH Date 19 REPLACED LIPT MATCH Date 19 REPLACED LIPT MATCH Date 19 REPLACED LIPT MINELLER Date 19 REPLACED LIPT MATCH Date 19 REPLACED LIPT MATCH Date 10 REPLACED LIPT MATCH Date 19 REPLACED LIPT MATCH Date 10 REPLACED LIPT MATCH Date 10 REPLACED LIPT MATCH Date 10 REPLACED LIPT MINEL Date 10 REPLACED LIPT MINELLER Date 10 REPLACED LIPT MINELLER D	\$1,392,91 \$1,373,97 \$1,453,97 \$1,453,97 \$1,453,97 \$1,453,97 \$1,21,46,42 \$1,27,464,02 \$1,27,464,02 \$1,27,464,02 \$1,27,464,02 \$1,377,48,02 \$1,311,01 \$1,311,01 \$1,311,01 \$1,311,01 \$1,321,02 \$1,311,01 \$1,321,01\$\$1,321,01
Дан-15 INSTALLE Jan-15 INSTALLE Jan-15 INSTALLE Jan-15 INSTALLE Jan-15 INSTALLE Jan-15 INSTALLE Jan-15 INSTALLE Jan-15 INSTALLE Jan-15 INSTALLE Jan-15 INSTALLE Jan-16 INSTALLE Jan-16 INSTALLE Jan-16 INSTALLE Jan-16 INSTALLE Jan-16 INSTALLE Jan-16 INSTALLE Jan-16 INSTALLE Jan-16 INSTALLE Jan-16 INSTALLE Jan-17 INSTALLE Jan-17 INSTALLE Jan-17 INSTALLE Jan-17 INSTALLE Jan-17 INSTALLE Jan-17 INSTALLE Jan-17 INSTALLE Jan-18 INSTALLE Jan-18 INSTALLE Jan-18 INSTALLE Jan-18 INSTALLE Jan-18 INSTALLE Jan-18 INSTALLE Jan-19 INSTALLE JAN-1	D SECURITY SYSTEM D GENERATOR BATTERISS D GENERATOR BATTERISS D GENERATOR BATTERISS D GENERATOR BATTERISS D GENERATOR BATTERISS D GENERATOR BATTERISS D GENERATOR CONSCIENCES D D MITCHAL CASS D MITCHAL CASS D MITCHAL CASS D MITCHAL CASS D MITCHAL CASS D GENERATOR D MITCHAL CASS D GENERATOR D JUET STATION D GENERATOR D JUET STATION D JUET S	\$1,228,05,05,35,45,45,45,45,45,45,45,45,45,45,45,45,45	REPAR DATE DESCRIPTION Ar-16 DEPAGGED FUNDS Her 19 RETAILED NEW CABLE HOLDERS May 17 CLEANED LIFT STATION Jul 17 NO POWERTRANSFER SWITCH OLITCH Oct 17 CLEANED LIFT STATION Her 19 REPLACED LIPT STATION Ar-18 REPLACED LIPT MELLER Date 18 REPLACED LIPT MINELLER Date 18 REPLACED LIPT MINELLER Date 18 REPLACED LIPT MINELLER Date 18 REPLACED LIPT MINELLER Date 19 REPLACED LIPT MINELLER Date 19 REPLACED LIPT MINELLER Date 19 REPLACED LIPT MINELLER Date 19 REPLACED LIPT MANULE May 19 CLEANED LIPT STATION Date 19 LIPT DATE DATE Date 19 REPLACED LIPT MATCH Date 19 REPLACED LIPT MATCH Date 19 REPLACED LIPT MATCH Date 19 REPLACED LIPT MINELLER Date 19 REPLACED LIPT MATCH Date 19 REPLACED LIPT MATCH Date 10 REPLACED LIPT MATCH Date 19 REPLACED LIPT MATCH Date 10 REPLACED LIPT MATCH Date 10 REPLACED LIPT MATCH Date 10 REPLACED LIPT MINEL Date 10 REPLACED LIPT MINELLER Date 10 REPLACED LIPT MINELLER D	\$1,392,91 \$1,073,97 \$1,075,97 \$1,075,97 \$1,075,97 \$1,075,97 \$1,075,97 \$1,075,97 \$1,075,97 \$1,075,97 \$1,075,97
DATE Jan-15 INSTALLI Jan-15 REPLACIONALISTICALINALINALINALINALINALINALINALINALINALIN	D SECURITY SYSTEM D GENERATIOR BATTERES D GENERATIOR BATTERES ET PARP 3 SED LET STATION TED PARE D D TED PARE D TED PARE	\$ 1.288,058 5.492,053 5.402,053 5.402,053 5.402,053 5.402,05 5.402	REPAR DATE DESCRIPTION Ar-16 DEPAGGED FUNDS Her 19 RETAILED NEW CABLE HOLDERS May 17 CLEANED LIFT STATION Jul 17 NO POWERTRANSFER SWITCH OLITCH Oct 17 CLEANED LIFT STATION Her 19 REPLACED LIPT STATION Ar-18 REPLACED LIPT MELLER Date 18 REPLACED LIPT MINELLER Date 18 REPLACED LIPT MINELLER Date 18 REPLACED LIPT MINELLER Date 18 REPLACED LIPT MINELLER Date 19 REPLACED LIPT MINELLER Date 19 REPLACED LIPT MINELLER Date 19 REPLACED LIPT MINELLER Date 19 REPLACED LIPT MANULE May 19 CLEANED LIPT STATION Date 19 LIPT DATE DATE Date 19 REPLACED LIPT MATCH Date 19 REPLACED LIPT MATCH Date 19 REPLACED LIPT MATCH Date 19 REPLACED LIPT MINELLER Date 19 REPLACED LIPT MATCH Date 19 REPLACED LIPT MATCH Date 10 REPLACED LIPT MATCH Date 19 REPLACED LIPT MATCH Date 10 REPLACED LIPT MATCH Date 10 REPLACED LIPT MATCH Date 10 REPLACED LIPT MINEL Date 10 REPLACED LIPT MINELLER Date 10 REPLACED LIPT MINELLER D	\$1,392,91 \$1,073,97 \$1,075,97 \$1,075,97 \$1,075,97 \$1,075,97 \$1,075,97 \$1,075,97 \$1,075,97 \$1,075,97 \$1,075,97
DATE Jan-15 REFLUE Jan-15 REFLUE Jan-15 REFLUE Jan-15 REFLUE Jan-16 REFLUE Jan-10 REFL	D SECURITY SYSTEM D GENERATION BATTERES D GENERATION BATTERES FT PARP 3 SED LET STATION TED PARE D D TED YOLK D D D YOLK D YOL	1, 288, 05, 05, 05, 05, 05, 05, 05, 05, 05, 05	REPAR DATE DESCRIPTION Ar-16 DEPAGGED FUNDS Her 19 RETAILED NEW CABLE HOLDERS May 17 CLEANED LIFT STATION Jul 17 NO POWERTRANSFER SWITCH OLITCH Oct 17 CLEANED LIFT STATION Her 19 REPLACED LIPT STATION Ar-18 REPLACED LIPT MELLER Date 18 REPLACED LIPT MINELLER Date 18 REPLACED LIPT MINELLER Date 18 REPLACED LIPT MINELLER Date 18 REPLACED LIPT MINELLER Date 19 REPLACED LIPT MINELLER Date 19 REPLACED LIPT MINELLER Date 19 REPLACED LIPT MINELLER Date 19 REPLACED LIPT MANULE May 19 CLEANED LIPT STATION Date 19 LIPT DATE DATE Date 19 REPLACED LIPT MATCH Date 19 REPLACED LIPT MATCH Date 19 REPLACED LIPT MATCH Date 19 REPLACED LIPT MINELLER Date 19 REPLACED LIPT MATCH Date 19 REPLACED LIPT MATCH Date 10 REPLACED LIPT MATCH Date 19 REPLACED LIPT MATCH Date 10 REPLACED LIPT MATCH Date 10 REPLACED LIPT MATCH Date 10 REPLACED LIPT MINEL Date 10 REPLACED LIPT MINELLER Date 10 REPLACED LIPT MINELLER D	\$1,392,91 \$1,373,97 \$1,453,97 \$1,453,97 \$1,453,97 \$1,453,97 \$1,21,46,42 \$1,27,464,02 \$1,27,464,02 \$1,27,464,02 \$1,27,464,02 \$1,377,48,02 \$1,311,01 \$1,311,01 \$1,311,01 \$1,311,01 \$1,321,02 \$1,311,01 \$1,321,01\$\$1,321,01
DATE Jan-15 NBTALL Jan-15 NBTALL Jan-15 NBTALL Jan-15 NBTALL Jan-15 NBTALL Jan-15 NBTALL Jan-16 NBTALL Jan-17 NBTALL Jan-18 NBTALL Jan-19 NBTALL	D SECURITY SYSTEM D GENERATOR BATTERES D GENERATOR BATTERES ET PARPS SED LET STATION TED PAREL D D TED PAREL D D D D D TED PAREL D D D TED PAREL D D D D TED PAREL D D D D D D D D D D D D D D D D D D D	\$1,288,06 \$60,07 \$1,482,46 \$3,005,39 \$3,005,39 \$3,005,39 \$3,005,39 \$3,005,39 \$3,005,39 \$3,005,39 \$3,005,39 \$3,005,39 \$3,007,45 \$3,007,45 \$3,007,45 \$3,007,45 \$3,007,45 \$3,007,45 \$3,007,45 \$4,003,76\$4,003,76 \$4,003,76 \$4,003,76\$4,003,76 \$4,003,76\$4,003,76 \$4,003,76\$4,003,76 \$4,003,76\$4,003,76 \$4,003,76\$4,003,76 \$4,003,76\$4,003,76 \$4,003,76\$4,003,76 \$4,003,76\$4,003,76 \$4,003,76\$4,003,76 \$4,003,76\$4,003,76 \$4,003,76\$4,003,76 \$4,003,76\$4,003,76\$4,003,76\$4,003,76	REPAR DATE DESCRIPTION Ar-16 DEPAGGED FUNDS Her 19 RETAILED NEW CABLE HOLDERS May 17 CLEANED LIFT STATION Jul 17 NO POWERTRANSFER SWITCH OLITCH Oct 17 CLEANED LIFT STATION Her 19 REPLACED LIPT STATION Ar-18 REPLACED LIPT MELLER Date 18 REPLACED LIPT MINELLER Date 18 REPLACED LIPT MINELLER Date 18 REPLACED LIPT MINELLER Date 18 REPLACED LIPT MINELLER Date 19 REPLACED LIPT MINELLER Date 19 REPLACED LIPT MINELLER Date 19 REPLACED LIPT MINELLER Date 19 REPLACED LIPT MANULE May 19 CLEANED LIPT STATION Date 19 LIPT DATE DATE Date 19 REPLACED LIPT MATCH Date 19 REPLACED LIPT MATCH Date 19 REPLACED LIPT MATCH Date 19 REPLACED LIPT MINELLER Date 19 REPLACED LIPT MATCH Date 19 REPLACED LIPT MATCH Date 10 REPLACED LIPT MATCH Date 19 REPLACED LIPT MATCH Date 10 REPLACED LIPT MATCH Date 10 REPLACED LIPT MATCH Date 10 REPLACED LIPT MINEL Date 10 REPLACED LIPT MINELLER Date 10 REPLACED LIPT MINELLER D	\$1,392,91 \$1,073,97 \$1,075,97 \$1,075,97 \$1,075,97 \$1,075,97 \$1,075,97 \$1,075,97 \$1,075,97 \$1,075,97 \$1,075,97
ал-15 INSTALLE Jan-15 INSTALLE Jan-15 INSTALLE Jan-15 INSTALLE Jan-16 INSTALLE Jan-16 INSTALLE Jan-16 INSTALLE Jan-16 INSTALLE Apr-16 INSTALLE Apr-16 INSTALLE Jan-16 INSTALLE Jan-19 INSTALLE JAN-10	D SECURITY SYSTEM D GENERATION BATTERIES D GENERATION BATTERIES FT PARP 3 SECURITY SYSTEM D D ATTERN OF SECURITY STATEM D D ATTERN OF SECURITY OF D D ATTERN OF D ATTERN OF	\$1,269,054 \$510,27 \$14,482,46 \$3,005,367 \$250,25 \$14,482,46 \$510,27 \$250,25 \$14,482,46 \$14,482,46 \$14,482,46 \$14,182,46\$\$14,182,46\$1	REPAR DATE DESCRIPTION Ar-16 DEPAGGED FUNDS Her 19 RETAILED NEW CABLE HOLDERS May 17 CLEANED LIFT STATION Jul 17 NO POWERTRANSFER SWITCH OLITCH Oct 17 CLEANED LIFT STATION Her 19 REPLACED LIPT STATION Ar-18 REPLACED LIPT MELLER Date 18 REPLACED LIPT MINELLER Date 18 REPLACED LIPT MINELLER Date 18 REPLACED LIPT MINELLER Date 18 REPLACED LIPT MINELLER Date 19 REPLACED LIPT MINELLER Date 19 REPLACED LIPT MINELLER Date 19 REPLACED LIPT MINELLER Date 19 REPLACED LIPT MANULE May 19 CLEANED LIPT STATION Date 19 LIPT DATE DATE Date 19 REPLACED LIPT MATCH Date 19 REPLACED LIPT MATCH Date 19 REPLACED LIPT MATCH Date 19 REPLACED LIPT MINELLER Date 19 REPLACED LIPT MATCH Date 19 REPLACED LIPT MATCH Date 10 REPLACED LIPT MATCH Date 19 REPLACED LIPT MATCH Date 10 REPLACED LIPT MATCH Date 10 REPLACED LIPT MATCH Date 10 REPLACED LIPT MINEL Date 10 REPLACED LIPT MINELLER Date 10 REPLACED LIPT MINELLER D	\$1,392,91 \$1,073,97 \$1,075,97 \$1,075,97 \$1,075,97 \$1,075,97 \$1,075,97 \$1,075,97 \$1,075,97 \$1,075,97 \$1,075,97
ал-15 INSTALLE Jan-15 INSTALLE Jan-15 INSTALLE Jan-15 INSTALLE Jan-15 INSTALLE Jan-16 INSTALLE Jan-19 INSTALLE JAN-10	D SECURITY SYSTEM D GENERATOR BATTERES D GENERATOR BATTERES D GENERATOR BATTERES PT PARP 3 SED LET STATON SED LET STATON D DATERE VORKGER D DATERE V	\$1,228,05,05,37,36,37,37,37,37,37,37,37,37,37,37,37,37,37,	REPAR DATE DESCRIPTION Ar-16 DEPAGGED FUNDS Her 19 RETAILED NEW CABLE HOLDERS May 17 CLEANED LIFT STATION Jul 17 NO POWERTRANSFER SWITCH OLITCH Oct 17 CLEANED LIFT STATION Her 19 REPLACED LIPT STATION Ar-18 REPLACED LIPT MELLER Date 18 REPLACED LIPT MINELLER Date 18 REPLACED LIPT MINELLER Date 18 REPLACED LIPT MINELLER Date 18 REPLACED LIPT MINELLER Date 19 REPLACED LIPT MINELLER Date 19 REPLACED LIPT MINELLER Date 19 REPLACED LIPT MINELLER Date 19 REPLACED LIPT MANULE May 19 CLEANED LIPT STATION Date 19 LIPT DATE DATE Date 19 REPLACED LIPT MATCH Date 19 REPLACED LIPT MATCH Date 19 REPLACED LIPT MATCH Date 19 REPLACED LIPT MINELLER Date 19 REPLACED LIPT MATCH Date 19 REPLACED LIPT MATCH Date 10 REPLACED LIPT MATCH Date 19 REPLACED LIPT MATCH Date 10 REPLACED LIPT MATCH Date 10 REPLACED LIPT MATCH Date 10 REPLACED LIPT MINEL Date 10 REPLACED LIPT MINELLER Date 10 REPLACED LIPT MINELLER D	\$1,392,91 \$1,073,97 \$1,075,97 \$1,075,97 \$1,075,97 \$1,075,97 \$1,075,97 \$1,075,97 \$1,075,97 \$1,075,97
антЕ Jan-15 кв7сица Jan-15 кв7сица Jan-15 кв7сица Jan-15 кв7сица Jan-16 кв7сица Jan-16 кв7сица Jan-16 кв7сица Дан-16 кв7сица Дан-16 кв7сица Дан-16 кв7сица Дан-16 кв7сица Jan-16 кв7сица Jan-10 кв7сица Jan-20	D SECURITY SYSTEM D GENERATOR BATTERES D GENERATOR BATTERES D GENERATOR BATTERES D GENERATOR BATTERES D GENERATOR GENERATOR SED LET STATON D DATE OF JARGE D DATES D	\$1,228,05,05,33,34,25,45,45,45,45,45,45,45,45,45,45,45,45,45	REPAR DATE DESCRIPTION Ar-16 DEPAGGED FUNDS Her 19 RETAILED NEW CABLE HOLDERS May 17 CLEANED LIFT STATION Jul 17 NO POWERTRANSFER SWITCH OLITCH Oct 17 CLEANED LIFT STATION Her 19 REPLACED LIPT STATION Ar-18 REPLACED LIPT MELLER Date 18 REPLACED LIPT MINELLER Date 18 REPLACED LIPT MINELLER Date 18 REPLACED LIPT MINELLER Date 18 REPLACED LIPT MINELLER Date 19 REPLACED LIPT MINELLER Date 19 REPLACED LIPT MINELLER Date 19 REPLACED LIPT MINELLER Date 19 REPLACED LIPT MANULE May 19 CLEANED LIPT STATION Date 19 LIPT DATE DATE Date 19 REPLACED LIPT MATCH Date 19 REPLACED LIPT MATCH Date 19 REPLACED LIPT MATCH Date 19 REPLACED LIPT MINELLER Date 19 REPLACED LIPT MATCH Date 19 REPLACED LIPT MATCH Date 10 REPLACED LIPT MATCH Date 19 REPLACED LIPT MATCH Date 10 REPLACED LIPT MATCH Date 10 REPLACED LIPT MATCH Date 10 REPLACED LIPT MINEL Date 10 REPLACED LIPT MINELLER Date 10 REPLACED LIPT MINELLER D	\$1,392,91 \$1,373,97 \$1,453,97 \$1,453,97 \$1,453,97 \$1,453,97 \$1,21,46,42 \$1,27,464,02 \$1,27,464,02 \$1,27,464,02 \$1,27,464,02 \$1,377,48,02 \$1,311,01 \$1,311,01 \$1,311,01 \$1,311,01 \$1,321,02 \$1,311,01 \$1,321,01\$\$1,321,01
Jan-15 NOTALLE Jan-15 NOTALLE Jan-15 NOTALLE Jan-15 REPLOT NOTALE Jan-16 NOTALE Jan-16 NOTALE Apr-16 NOTALE Apr-16 NOTALE Apr-16 NOTALE Apr-16 NOTALE Apr-16 NOTALE Apr-16 NOTALE Jan-16 NOTALE Jan-16 NOTALE Jan-16 NOTALE Jan-16 NOTALE Apr-16 NOTALE Jan-16 NOTALE Apr-16 NOTALE Jan-16 NOTALE Jan-16 NOTALE Apr-16 NOTALE Jan-16 NOTALE Jan-16 NOTALE Apr-16 NOTALE Jan-16 NOTALE Apr-16 NOTALE Apr-18 NOTALE Apr-20	D SECURITY SYSTEM D GENERATOR BATTERIES D GENERATOR BATTERIES D GENERATOR BATTERIES D GENERATOR SECURITY SYSTEM D GENERATOR D GENERATOR D MATTERIA D MATT	1, 228, 05, 05, 05, 05, 05, 05, 05, 05, 05, 05	REPAR DATE DESCRIPTION Ar-16 DEPAGGED FUNDS Her 19 RETAILED NEW CABLE HOLDERS May 17 CLEANED LIFT STATION Jul 17 NO POWERTRANSFER SWITCH OLITCH Oct 17 CLEANED LIFT STATION Her 19 REPLACED LIPT STATION Ar-18 REPLACED LIPT MELLER Date 18 REPLACED LIPT MINELLER Date 18 REPLACED LIPT MINELLER Date 18 REPLACED LIPT MINELLER Date 18 REPLACED LIPT MINELLER Date 19 REPLACED LIPT MINELLER Date 19 REPLACED LIPT MINELLER Date 19 REPLACED LIPT MINELLER Date 19 REPLACED LIPT MANULE May 19 CLEANED LIPT STATION Date 19 LIPT DATE DATE Date 19 REPLACED LIPT MATCH Date 19 REPLACED LIPT MATCH Date 19 REPLACED LIPT MATCH Date 19 REPLACED LIPT MINELLER Date 19 REPLACED LIPT MATCH Date 19 REPLACED LIPT MATCH Date 10 REPLACED LIPT MATCH Date 19 REPLACED LIPT MATCH Date 10 REPLACED LIPT MATCH Date 10 REPLACED LIPT MATCH Date 10 REPLACED LIPT MINEL Date 10 REPLACED LIPT MINELLER Date 10 REPLACED LIPT MINELLER D	\$1,392,91 \$1,073,97 \$1,075,97 \$1,075,97 \$1,075,97 \$1,075,97 \$1,075,97 \$1,075,97 \$1,075,97 \$1,075,97
DATE Jan-15 Jan-15 Jan-15 Jan-15 Jan-15 Jan-16 Jan-17 Jan-18 Jan-18 Jan-19 Jan-	D SECURITY SYSTEM D GENERATION BATTENES D GENERATION BATTENES FT RAMP3 SED LET STATION TED PAREL D DUTTE SATION DED LET DATEN D DUTES AND D	1, 288, 05, 05, 05, 05, 05, 05, 05, 05, 05, 05	REPAR DATE DESCRIPTION Ar-16 DEPAGGED FUNDS Her 19 RETAILED NEW CABLE HOLDERS May 17 CLEANED LIFT STATION Jul 17 NO POWERTRANSFER SWITCH OLITCH Oct 17 CLEANED LIFT STATION Her 19 REPLACED LIPT STATION Ar-18 REPLACED LIPT MELLER Date 18 REPLACED LIPT MINELLER Date 18 REPLACED LIPT MINELLER Date 18 REPLACED LIPT MINELLER Date 18 REPLACED LIPT MINELLER Date 19 REPLACED LIPT MINELLER Date 19 REPLACED LIPT MINELLER Date 19 REPLACED LIPT MINELLER Date 19 REPLACED LIPT MANULE May 19 CLEANED LIPT STATION Date 19 LIPT DATE DATE Date 19 REPLACED LIPT MATCH Date 19 REPLACED LIPT MATCH Date 19 REPLACED LIPT MATCH Date 19 REPLACED LIPT MINELLER Date 19 REPLACED LIPT MATCH Date 19 REPLACED LIPT MATCH Date 10 REPLACED LIPT MATCH Date 19 REPLACED LIPT MATCH Date 10 REPLACED LIPT MATCH Date 10 REPLACED LIPT MATCH Date 10 REPLACED LIPT MINEL Date 10 REPLACED LIPT MINELLER Date 10 REPLACED LIPT MINELLER D	\$1,392,91 \$1,373,97 \$1,453,97 \$1,453,97 \$1,453,97 \$1,453,97 \$1,21,46,42 \$1,27,464,02 \$1,27,464,02 \$1,27,464,02 \$1,27,464,02 \$1,377,48,02 \$1,311,01 \$1,311,01 \$1,311,01 \$1,311,01 \$1,321,02 \$1,311,01 \$1,321,01\$\$1,321,01
анте Jan-16 вериса Jan-16 вериса	D SECURITY SYSTEM D GENERATOR BATTERES D GENERATOR BATTERES D GENERATOR BATTERES D GENERATOR BATTERES D GENERATOR GATER FP ANP 3 D GENERATOR GATERES D ATTERY CLARKER D D ATTERY CLARKER D D ATTERY CLARKER D D ATTERY CLARKER D D OTECK VALVE LED LP3 D D TTESTATON D CLEAN LET PLANS D D CLEAN LET PLANS D D D D D D D D D D D D D D D D D D D	\$1,228,05,05,37,36,25,37,37,37,37,37,37,37,37,37,37,37,37,37,	REPAR DATE DESCRIPTION Ar-16 DEPAGGED FUNDS Her 19 RETAILED NEW CABLE HOLDERS May 17 CLEANED LIFT STATION Jul 17 NO POWERTRANSFER SWITCH OLITCH Oct 17 CLEANED LIFT STATION Her 19 REPLACED LIPT STATION Ar-18 REPLACED LIPT MELLER Date 18 REPLACED LIPT MINELLER Date 18 REPLACED LIPT MINELLER Date 18 REPLACED LIPT MINELLER Date 18 REPLACED LIPT MINELLER Date 19 REPLACED LIPT MINELLER Date 19 REPLACED LIPT MINELLER Date 19 REPLACED LIPT MINELLER Date 19 REPLACED LIPT MANULE May 19 CLEANED LIPT STATION Date 19 LIPT DATE DATE Date 19 REPLACED LIPT MATCH Date 19 REPLACED LIPT MATCH Date 19 REPLACED LIPT MATCH Date 19 REPLACED LIPT MINELLER Date 19 REPLACED LIPT MATCH Date 19 REPLACED LIPT MATCH Date 10 REPLACED LIPT MATCH Date 19 REPLACED LIPT MATCH Date 10 REPLACED LIPT MATCH Date 10 REPLACED LIPT MATCH Date 10 REPLACED LIPT MINEL Date 10 REPLACED LIPT MINELLER Date 10 REPLACED LIPT MINELLER D	\$1,392,91 \$1,373,97 \$1,453,97 \$1,453,97 \$1,453,97 \$1,453,97 \$1,21,46,42 \$1,27,464,02 \$1,27,464,02 \$1,27,464,02 \$1,27,464,02 \$1,377,48,02 \$1,311,01 \$1,311,01 \$1,311,01 \$1,311,01 \$1,321,02 \$1,311,01 \$1,321,01\$\$1,321,01
DATE Jan-15 Jan-16 Jan-17 Jan-17 Jan-16 Jan-17 Jan-	D SECURITY SYSTEM D GENERATOR BATTERES D GENERATOR BATTERES PT PARP 3 SECURITY SYSTEM D D STATEMAN SECURITY SYSTEM D D TER PARP 3 SECURITY SYSTEM D D TER PARP 3 SECURITY SYSTEM D D TER PARP 3 D D D TER PARP 3 D D D TER PARP 3 D D TER PARP 3 D D TER PARP 3 D D D TER PARP 3 D D TER PARP	11.288,05,05,05,05,05,05,05,05,05,05,05,05,05,	REPAR DATE DESCRIPTION Ar-16 DEPAGGED FUNDS Her 19 RETAILED NEW CABLE HOLDERS May 17 CLEANED LIFT STATION Jul 17 NO POWERTRANSFER SWITCH OLITCH Oct 17 CLEANED LIFT STATION Her 19 REPLACED LIPT STATION Ar-18 REPLACED LIPT MELLER Date 18 REPLACED LIPT MINELLER Date 18 REPLACED LIPT MINELLER Date 18 REPLACED LIPT MINELLER Date 18 REPLACED LIPT MINELLER Date 19 REPLACED LIPT MINELLER Date 19 REPLACED LIPT MINELLER Date 19 REPLACED LIPT MINELLER Date 19 REPLACED LIPT MANULE May 19 CLEANED LIPT STATION Date 19 LIPT DATE DATE Date 19 REPLACED LIPT MATCH Date 19 REPLACED LIPT MATCH Date 19 REPLACED LIPT MATCH Date 19 REPLACED LIPT MINELLER Date 19 REPLACED LIPT MATCH Date 19 REPLACED LIPT MATCH Date 10 LIPT DATE Date 19 REPLACED LIPT MATCH Date 19 REPLACED LIPT MINELLER Date 19 REPLACED LIPT MINELLER Date 10 REPLACED LIPT MINELLER DA	\$1,392,91 \$1,373,97 \$1,453,97 \$1,453,97 \$1,453,97 \$1,453,97 \$1,21,46,42 \$1,27,464,02 \$1,27,464,02 \$1,27,464,02 \$1,27,464,02 \$1,377,48,02 \$1,311,01 \$1,311,01 \$1,311,01 \$1,311,01 \$1,321,02 \$1,311,01 \$1,321,01\$\$1,321,01
DATE Jan-15 REFLACE Jan-15 REFLACE Jan-15 REFLACE Jan-15 REFLACE Jan-15 REFLACE Jan-15 REFLACE Jan-16 RATTALE Jan-16 RATTALE Jan-16 RATTALE Jan-16 RATTALE Jan-16 REFLACE Jan-10 REFLACE J	D SECURITY SYSTEM D GENERATION BATTERES D GENERATION BATTERES FT PARP 3 SED LET STATION TED PARE D D TED YOLK D D D D TED YOLK D D D TED YOLK D D TED YOLK D D D TED YOLK D TED YOLK	1, 228, 05, 05, 05, 05, 05, 05, 05, 05, 05, 05	REPAR DATE DESCRIPTION Ar-16 DEPAGGED FUNDS Her 19 RETAILED NEW CABLE HOLDERS May 17 CLEANED LIFT STATION Jul 17 NO POWERTRANSFER SWITCH OLITCH Oct 17 CLEANED LIFT STATION Her 19 REPLACED LIPT STATION Ar-18 REPLACED LIPT MELLER Date 18 REPLACED LIPT MINELLER Date 18 REPLACED LIPT MINELLER Date 18 REPLACED LIPT MINELLER Date 18 REPLACED LIPT MINELLER Date 19 REPLACED LIPT MINELLER Date 19 REPLACED LIPT MINELLER Date 19 REPLACED LIPT MINELLER Date 19 REPLACED LIPT MANULE May 19 CLEANED LIPT STATION Date 19 LIPT DATE DATE Date 19 REPLACED LIPT MATCH Date 19 REPLACED LIPT MATCH Date 19 REPLACED LIPT MATCH Date 19 REPLACED LIPT MINELLER Date 19 REPLACED LIPT MATCH Date 19 REPLACED LIPT MATCH Date 10 LIPT DATE Date 19 REPLACED LIPT MATCH Date 19 REPLACED LIPT MINELLER Date 19 REPLACED LIPT MINELLER Date 10 REPLACED LIPT MINELLER DA	\$1,392,91 \$1,373,97 \$1,453,97 \$1,453,97 \$1,453,97 \$1,453,97 \$1,21,46,42 \$1,27,464,02 \$1,27,464,02 \$1,27,464,02 \$1,27,464,02 \$1,377,48,02 \$1,311,01 \$1,311,01 \$1,311,01 \$1,311,01 \$1,321,02 \$1,311,01 \$1,321,01\$\$1,321,01

NEL	\$830.67	Apr-18 PUL
ERY CHARGER	\$555.10	Jun-18 REF
PUMPS	\$2,080.85	Jun-18 CLE
JRAL GAS LINE	\$1,130.46	Sep-18 REF
K VALVE	\$756.50	Dec-18 REF
3	\$1,629.18	Dec-18 REF
TATION	\$28,429.56	Jan-19 REF
	\$1,402.69	May-19 CLE
LPS	\$2,012.46	Dec-19 PUL
PUMPS	\$85,987.55	Dec-19 UPD
N LIFT PUMPS	\$1,903.75	Oct-20 CLE
	\$1,280.70	
KERS AND OVERLOADS	\$6,292.44	TOT
N LP 1 AND 2	\$918.11	
TATION AFTER HURRICANE	\$9,682.83	
YS	\$601.40	REPAIR
r	\$2,133.56	DATE
ERATOR BATTERIES	\$1,091.78	
EANED LIFT PUMPS	\$1,112.30	Jan-15 INS
EANED LIFT PUMPS	\$847.71	Feb-15 REF
EANED LIFT PUMPS	\$955.02	Nov-15 REF
E RAILS	\$1,067.00	Mar-16 REF
	\$1,102.03	Oct-16 CLE
ENER	\$916.20	May-17 CLE
TATION	\$5,459.65	Aug-17 PUL
SE PROTECTION	\$1,088.46	Aug-17 PUL
TROL PANEL EXHAUST FAN	\$2,303.94	Sep-17 REF
	\$2,661.12	Sep-17 REF
I START	\$2,792.44	Sep-17 BYF
PUMP 2	\$17,500.57	Dec-17 REF
ESTED LP2	\$566.81	Apr-18 REF
	\$989.51	Apr-18 DEV
IDE RAIL BRACKET	\$825.00	May-18 RET
	\$18,168.47	Jun-18 VAC
R PUMPS	\$1,531.69	Sep-18 REF
	\$516.42	Jan-19 REF
TATION DUE TO GREASE	\$25,808,13	Apr-19 REF
ERATOR BATTERIES	\$643.69	May-19 CLE
CONTACTS	\$1,722.82	Sep-20 REF
	\$1,053.77	Oct-20 CLE
ST LP2	\$1.071.09	
RMIXERS	\$536.03	
HECK VALVE	\$2,761.35	
CLEANING	\$6,068.09	
E RAIL	\$5,824.50	
DIALER KEYPAD	\$1,622.73	
TALLED MIXERS	\$22,241.95	
UMPS	\$1,176.33	
RELEASE VALVE	\$509.15	
RELEASE VALVE	\$1,186.28	
N LP 1 AND 2	\$1,182.94	
IP 1 AND 2	\$1,075.10	
K VALVE 1	\$1,279.05	
	\$24,109.38	
TAL GENERATOR	\$10,441.80	
ITS	\$1,184.21	
ING GENERATOR CABLES	\$1,703.30	
LIVERED MIXERS TO SHOP	\$1,587.56	
	\$8,764.38	
NTAL	\$9,026.56	1
	\$10,369.09	1
WN GENERATOR	\$1,386.59	1
NTAL	\$15,552.90	1
	\$17,577.94	
	\$9,294.96	1
ICAL PM	\$1,059.43	1
NTAL	\$8,023.40	
	\$412,022.49	TOT

TOTAL

PLACED ATS WIRED LP2 SET UP BYPASS ETURNED RENTAL BYPASS ETURNED LIFT STATION EPLACED GENERATOR PLACED FLOODED EQUIPMENT PLACED AR CELL LEANED LIFT STATION PLACED AR CELL LEANED LIFT STATION \$5,081.63 \$656.50 \$811.00 \$1,932.74 \$37,950.00 \$8,500.00 \$733.86 \$1,428.43 \$1,659.37 \$1,220.64

TOTAL \$75,517.54

REPAIR	WATER LINE REPAIRS		Ja Ja
DATE	ADDRESS 8627 PINES PLACE - C	COST \$4,328.75	Ja Ja Fel
Jan-15	ATASCOCITA TRACE;ATASCOCITA RD W LAKE HOUSTON;FM 1960	\$4,326.75 \$1,863.59 \$1,736.47	Fel
Feb-15	20350 ALLEGRO SHORES - I 8338 ATASCOCITA LAKE WAY - C 8406 ATASCOCITA LAKE WAY - C	\$1,148.67 \$2,408.44	Ma An
Jun-15	21222 ATASCOCITA PLACE - I	\$2,491.30 \$2,135.64	Ap Ap
lun-15	PINE ECHO; PINE SHORES - C KINGS RIVER; ATASCOCITA SHORES - I	\$4,643.85 \$2,467.00	Ap Ap
Jun-15 Jun-15	7803 LAKE MIST - C 20422 PERRYOAK - C 8203 MAGNOLIA GLEN - I	\$57,350.34 \$3,480.62 \$2,861.71	Ар Ар Ма
Jun-15	20315 ARROW COVE - C PINE ECHO: PINE SHORES - I	\$3,915.68 \$3,967.68	Ma Ma
Jul-15	20339 ATASCOCITA SHORES - C	\$6,434.08 \$10,293.06	Ma Ju
Jul-15 Sep-15	19611 PINE CLUSTER - C 7903 DEATON - C	\$1,263.90 \$2,727.43	Ju Ju
Aug-15 Aug-15	8003 HURST FOREST - C 19711 HURSTWOOD - C 20510 SUNNY SHORES - C	\$993.98 \$993.98	Ju Ju Ju
Oct-15	20206 ATASCOCITA LAKE 8334 BUNKER BEND - C	\$3,199.05 \$1,366.75 \$7,911.10	Ju
Oct-15 Aug-15	7802 HURST FOREST - C 8315 SHORE GROVE - C 20543 ATASCOCITA SHORES - C	\$1,788.86 \$514.21	Ji Au
Oct-15	8723 PINES PLACE - C	\$3,394.63 \$3,747.85	Au Au
Oct-15 Sep-15	20506 ATASCOCITA SHORES - C 20310 SPOONWOOD - C	\$3,661.83 \$11,368.97	Au
Sep-15 Oct-15 Oct 15	20310 SPOONWOOD - C 7065 FM 1960 - I 7710 HURST FOREST - C 8906 SHOREVIEW - I	\$1,182.14 \$4,325.73 \$1,691.54	Au Au Se
Oct-15	19607 AUTUMN CREEK - C 8331 LAUREL LEAF - C	\$2,661.06 \$3,068.52	Se Se Se
Oct-15	19523 AUTUMN CREEK - C	\$5,227.53 \$5,442.06	00
Oct-15 Oct-15	20319 ATASCOCITA SHORES 19606 HURSTWOOD - C	\$9,045.70 \$2,863.62	Oc Sej
Oct-15 Oct-15	7807 BEAVER LAKE - C 8930 SHOREVIEW - C	\$6,303.04 \$1,034.92	Ja Ja
Oct-15 Oct-15 Oct 15	8930 SHOREVIEW - C 8218 AMBER COVE - C 8022 TWELFTH FAIRWAY - C 19703 SWEET FOREST - C	\$1,034.92 \$1,171.50 \$12,269.95 \$1,919.39	Ja Ja Ja
Nov-15	20407 SUNNY SHORES - C 19515 GAMBLE OAK - C 20006 LEGEND OAK - C	\$2,556,33	De Fel
Nov-15 Nov-15	20006 LEGEND OAK - C 20339 ALLEGRO SHORES - C 20411 PERRYOAK - I	\$1,568.42 \$4,049.35 \$4,935.76	Fel Ma
Nov-15	20115 MAGNOLIA BEND - C	\$1,902.17 \$1,644.72	Ma Ma
Jan-16 Nov-15	8218 AMBER COVE - I 20014 EIGHTEENTH FAIRWAY - I	\$1,903.00 \$6,256.40	Ma Ma
Jan-16	20115 ATASCOCITA SHORES - I 8007 SEVENTEENTH GREEN - C 19511 SWEETGUM FOREST - C	\$4,903.00 \$2,936.31 \$2,225.98	Ap Ap Ma
Nov-15	8602 PINE SHORES - I	\$2,225.98 \$2,102.09 \$556.01	ма Ма Ма
Feb-16 Feb-16	20015 PINEHURST BEND - I 8230 MAGNOLIA GLEN - C 20510 RIVERSIDE PINES - C	\$1,959.73 \$6,046.17	Ju
Feb-16 Nov-15	8003 HURST FOREST - C 20010 EIGHTEENTH FAIRWAY - I	\$4,834.19 \$3,280.48	Ju Ju
Jan-16 Mar-16	8014 PINE CUP - I 20315A SUNNY SHORES - C	\$2,097.78 \$3.048.30	Ju Ju
Dec-15 Mar-16	8300 FM 1960 EAST - C 19619 GAMBLE OAK - C 8202 SHOREGROVE - C	\$2,444.82 \$3,442.58 \$1,601.23	Ju Ju Ju
Apr-16 May-16	19726 SWEET FOREST - I 8322 SHOREGROVE - I	\$940.57 \$716.40	Au
May-16	ATASCA OAKS FV - C 20323 ATASCOCITA SHORES - C	\$2,986.82 \$3,146.90	Au Au
Mor 16	20003 PINEHURST PLACE - C 21222 ATASCOCITA PINES - C 8202 ARROW COVE - C	\$8,421.19 \$1.603.25	Au
Jul-16	8015 SEVENTEENTH GREEN - C	\$5,925.15 \$2,039.37	Se
Jul-16	19623 AUTUMN CREEK - C 8722 SUMMIT PINES - I 19511 NEHOC - I	\$7,138.91 \$664.23 \$1,042.55	00
Jul-16 May-16	19511 NEHOC - I 7807 CHERRY PLACE CT - I 7815 LAKE MIST COURT - I	\$2,037.52 \$6,193.83	00
Jul-16 Aug-16	19507 AUTUMIN CREEK - C 20347 ACAPULCO COVE - C 7707 PINE CUP - I 8906 SHOREVIEW - I	\$2,703.02 \$3,782.50	
Aug-16 Sep-16	7707 PINE CUP - 1 8906 SHOREVIEW - 1	\$1,962.85 \$2,270.74 \$1,115.74	Oc No
Sep-16	8319 SHOREVIEW - I 8523 PINES PLACE - C 19619 AUTUMN CREEK - I	\$1,115.74 \$3,078.73 \$1,015.41	De De De
Oct-16 Oct-16	8115 PINE GREEN - C 20103 MAGNOLIA BEND - C	\$1,997.90 \$3,567.03	De Ja
Oct-16 Nov-16	8322 SHOREGROVE - I 8122 TWELETH FAIRWAY - C	\$2,416.66 \$2,382.16	Ja Ja
Nov-16 Oct-16	20018 PINEHURST PLACE - C 6725 ATASCOCITA ROAD - C 8010 TWELFTH FAIRWAY - C	\$969.47 \$3,655.78	Ja Ja
Nov-16	19918 SWEETGUM FOREST - C	\$3,400.30 \$2,748.21 \$1,653.26	Ja Ma
Nov-16 Nov-16	20015 MAGNOLIA BEND - I 6626 FM 1960 EAST - C 8111 PINE GREEN - C 7910 SEVENTEENTH GREEN - C	\$1,653.26 \$3,515.75 \$2,094.02	Fel Fel Fel
Dec-16	20331 ACAPLILCO COVE - C	\$4,720.61 \$4,653.77	Ma
Dec-16 Jan-17	20342 ALLEGRO SHORES - C 7514 PINEHURST TRAIL - C 8406 ATASCOCITA LAKE WAY - C	\$4,723.76 \$2,468.99	Ma Fel
Dec-16	7501 FM 1960 EAST - C	\$2,094.11 \$23,597.73	Ар Ар
Jan-17	20006 LUCIA - I 20266 IVY POINT - C 8102 TWELFTH FAIRWAY - C	\$2,046.02 \$2,705.39 \$735.54	Ар Ар Ма
Mar-17 Mar-17	8319 LAUREL LEAF - C 20010 FAWN HOLLOW - C	\$4,390.59 \$2,341.45	Ma Ma
Mar-17 Apr-17	8739 PINES PLACE - C 19926 EIGHTEENTH FAIRWAY - I	\$6,007.08 \$2,120.55	Ma Ma
Apr 17	19510 SUNCOVE -C 8619 PINES PLACE - C 20335 ACAPULCO COVE - I	\$2,603.08 \$2,353.85	Ma Ma
May-17	8323 LAUREL LEAF - C	\$2,286.13 \$3,258.79	Ma Ju
lun-17	7815 MAGNOLIA COVE CT 8750 FM 1960 E 8811 PINE SHORES DR	\$2,803.37 \$913.13 \$768.65	Ju Au Ju
Jun-17 Jun-17	8811 PINE SHORES DR 20411 SPOONWOOD DR 8735 PINES PLACE DR - C	\$2,153.64 \$3,545.23	Au
.lun-17	7411 EM 1960 E	\$1,692.04 \$1,118.25 \$2,794.00	Au Au
Jul-17 Jul-17	20323 SUNNY SHORES - I REPAIRED 7 COMMERCIAL METERS REPAIRED 5 COMMERCIAL METERS	\$577.50	Au Se
lul-17	MATERIALS FOR 16 VALVES INSTALLED INTERCONNECT VALVE	\$17,811.55 \$11,438.22 \$999.10	Sej Sej Sej
Aug-17 Aug-17	7915 DEATON - I 8018 PINE CUP DR 20310 Arrow Cove Dr	\$955.98 \$1.036.75	00
Sep-17 Sep-17	8323 REBAWOOD - C 8026 SEVENTEENTH GREEN - I	\$10,216.71 \$2,266.92	00
Sep-17 Oct-17	7807 CHERRY PLACE CT - C 8930 SHORE VIEW - C 8723 PINES PLACE - C	\$9,872.10 \$1,493.69	Oc No
Oct-17	8030 TWELFTH FAIRWAY - C	\$2,539.85 \$3,143.95	Ja
Oct-17 Oct-17	20422 WOODSONG - C 19611 PINE ECHO - C 20510 PERRYOAK - C 8300 FM 1960 METER	\$1,668.37 \$7,316.28 \$1,507.52	Fel Fel Fel
Oct-17	8610 TIMBER VIEW - C	\$9,362.10 \$2,079.00	Fel Ma
Oct-17 Nov-17	8410 BUNKER BEND - C 20430 PERRYOAK-C	\$2,578.62 \$8,210.09	Ma Ma
Dec-17 Dec-17	KINGS PARKWAY - HYDRANT - ATASCA OAKS - HYDRANT	\$2,139.33 \$748.31	Ma Ma
Dec-17 Dec-17 Dec-17	ATASCA OAKS/KINGS PARKWAY - HYDR/ 8423 REBAWOOD - C 20419 ATASCOCITA SHORES	\$3,731.55 \$4,573.32 \$2,359.29	Ар Ар Ма
200-17		y2,308.28	Ma Ma
	TOTAL	\$384,808.40	Ma
		4007,000.40	-

Jan-18	8010 REBAWOOD - C	\$3,666.96
Jan-18	ATASCA OAKS HYDRANT 20015 LEGEND OAKS - C	\$605.33 \$3,448.57
Jan-18 Jan-18	20015 LEGEND OARS - C 8726 TIMBER VIEW - C 8118 PINE GREEN - C	\$2,375.25
eb-18	8603 SUMMIT PINES - C	\$3,106.23 \$2,019.63
Mar-18	8338 ATASCOCITA LAKE WAY - C	\$4,431.94
Mar-18 Apr-18	8731 PINES PLACE - C 8214 SHOREGROVE - C 20503 ATASCOCITA SHORES - C	\$3,431.57 \$8,804.99
Apr-18 Apr-18	20503 ATASCOCITA SHORES - C 8019 REBAWOOD - C	\$6,436.23 \$2,935.94
Apr-18	8019 REBAWOOD - C 8331 LAUREL LEAF - C	\$1,522.39
Apr-18 Apr-18	19918 EIGHTEENTH FAIRWAY - C 20419 SPOONWOOD - C 7814 TWELFTH FAIRWAY - C	\$1,130.34 \$3,145.69 \$4,227.35
Apr-18 Apv-18	7814 TWELFTH FAIRWAY - C 8014 PINE CUP - C	\$4,227.35 \$3,541.21
May-18	8014 PINE CUP - C 19520 PINEHURST TRAIL - C	\$6,334.31
/lay-18 /lay-18	ATASCA OAKS;FM 1960-C 20502 RIVERSIDE PINES - I 20007 PINEHURST BEND - I	\$3,150.28 \$1,923.14 \$2,164.48
Jun-18	20007 PINEHURST BEND - I	\$2,164.48 \$1,868.61
Jun-18	8211 LAKE SHORE VILLA - I 8710 FM 1960	\$4,686.21
Jun-18 Jun-18	20263 ATASCOCITA SHORES - I 8735 PINES PLACE - I 8734 PINES PLACE - C	\$1,517.70 \$1,389.46 \$2,538.19
Jun-18	8734 PINES PLACE - C 8750 FM 1960 F	\$2,538.19 \$778.31
Aug-18	8734 PINES PLACE - C 8750 FM 1960 E 20019 SWEETGUM FOREST - I 8739 PINES PLACE - C 8731 PINES PLACE - C 20228 SUINNY SHORES - C 20607 ATASCOCITA SHORES - C 7806 PINE GREEN - C ATASCOCITA SHORES	\$3,458.34
Jul-18 Jug-18	8739 PINES PLACE - C 8731 PINES PLACE - C	\$7,779.47 \$2,620.43
ug-18	20228 SUNNY SHORES - C 20607 ATASCOCITA SHORES - C	\$4,672.74 \$1,502.12
ug-18	7806 PINE GREEN - C	\$2,125.90
Aug-18 Aug-18	8306 BUNKER BEND - C	\$12,704.48 \$2,266.60
Aug-18 Sep-18	20015 LEGEN OAKS - C 20327 ACAPUI CO COVE - C	\$2,579.92 \$4,867.77
Sep-18	7806 PINE GREEN - C ATASCOCITA SHORES 8306 BUNKER BEND - C 20015 LEGEN OAKS - C 202327 ACAPULCO COVE - C 8222 AMBER COVE - C 8215 SUMMT DINES - C	\$4,297.22
Sep-18 Oct-18	8519 REBAWOOD - C	\$756.73 \$4,589.81
Oct-18 Oct-18	8222 AMBER COVE - C 8615 SUMMIT PINES - C 8519 REBAWOOD - C 20330 ATASCOCITA SHORES - I 20320 ATASCOCITA SHORES - C 8203 AMBER COVE - C 8203 AMBER COVE - C	\$5,149.74 \$5,654.12
Sep-18	8203 AMBER COVE - C	\$3,281.84 \$1,426.55
Jan-19	20323 ALLEGRO SHORES - C 8954 SHIREVIEW - C 20526 PERRYOAK - C	\$3,133.26 \$4,308.30
Jan-19 Jan-19	20526 PERRYOAK - C 20014 EITHGEENTH FAIRWAY - C	\$4,679,65
Jan-19)ec-19	20515 RIVERSIDE PINES - C 18918 TOWN CENTER - C	\$2,197.77 \$8.337.57
eb-19	8523 ATSCOCITA LAKE - I	\$2,681.76
ею-19 Mar-19	8510 PINES PLACE - C	\$4,981.66 \$2,932.66
Mar-19 Mar-10	19511 SHOREVIEW - I 18915 ATASCA OAKS - C	\$2,347.55 \$767.27
Mar-19	7806 BEAVER LAKE - C	\$3,399.42 \$1,271.55
ai-19 Apr-19	20014 ETH-GEENTH F-RIRWAY - C 20051 SRIVERIDE PINES - C 18918 TOWN CENTER - C 18908 TOWN CENTER - C 18903 ATSACCCT A RD - I 18911 SHORENEW - C 19911 SHORENEW - C 2006 BEAVEL ALKE - C 2007 BACHEL ALKE - C 2007 AGNOLIA GLEN - I 2003 ACAPULCO COVE - I	\$5,779.41
Apr-19 Aav-19	KINGS PARKWAY;FM 1960 8303 ACAPULCO COVE - I	\$4,448.37 \$2,789.52
Aay-19	8346 ATASCOCITA LAKE WAY - C DISTRICT AREA - METER TESTING 7711 PINE CUP -C	\$4,363.14 \$12,111.00 \$3,314.00
Jun-19	7711 PINE CUP -C	\$3,314.00
Jun-19 Jun-19	8019 SEVENTEENTH GREEN - C 20007 EIGHTEENTH FAIRWAY - I	\$8,023.69 \$2,741.94
Jun-19 Jun-19	2007 EIGHTEENTH FAIRWAY - I 7211 ATASCOCITA ROAD - I 6603 ATASCOCITA ROAD - I 8307 LAUREL LEAF - I	\$676.47 \$1,401.13
Jun-19 Jul-19	8307 LAUREL LEAF - I 7525 FM 1960 - I	\$2,899.79 \$2,832.29
Jul-19	8419 PINE SHORES - C	\$5.084.61
Aug-19	8007 LAUREL LEAF - 1 7525 FM 1990 - 1 4019 PINE SHORES - C KINGS PARKWAY FV - C 8300 FM 1960 - C 8300 FM 1960 - C 8300 FM 1960 - C 8514 PINES PLACE - C 8514 PINES PLACE - C 8303 PINES PLACE - C	\$2,641.50 \$3,212.52 \$1,322.76
lug-19	8742 TIMBER VIEW - C	\$10,641.36
\ug-19 \ug-19	8514 PINES PLACE - C 20111 EIGHTEENTH FAIRWAY - I	\$4,298.80 \$1,941.12
Aug-19 Sep-19	8300 FM 1960 - I 8603 PINES PLACE - C	\$3,996.45 \$5,173.78
Oct-19	8803 MINES FLACE - C 19703 SWEETGUIN FOREST - I 20403 WOODSONG - I 8026 TWEFLTH FAIRWAY - C 20700 ATASCOCITA SHORES - I 20230 ATASCOCITA LAKE - C 20230 ATASCOCITA LAKE - C	\$1,468.25 \$1,072.41
Oct-19	8026 TWEFLTH FAIRWAY - C	\$4,164.82
Oct-19 Oct-19	SUNNY SHORES - C	\$4,164.82 \$1,115.54 \$2,476.59
Oct-19 Oct-19	20230 ATASCOCITA LAKE - C 19619 PINE CLUSTER - C	\$1,947.71 \$3,702.60
Oct-19 Oct-19	PINE CLUSTER - C PINE ECHO - C PINES PLACE - C	\$3,702.60 \$2,893.00 \$27,052.51
Nov-19	7011 FM 1960 - C 20266 IVY POINT - C	\$8,828.37 \$3,246.32
Dec-19	20123 SUNN Y SHORES - C 19514 SANDY SHORE - C 20914 ATASCOCITA POINT - C	\$4,088,15
Dec-19	20914 ATASCOCITA POINT - C	\$3,340.57 \$4,932.70 \$3,494.87
Jan-20 Jan-20	2017 A LAKE WAY - C 20415 WOODSONG - I 8318 BUNKER BEND - C	\$2,375.39
Jan-20	8318 BUNKER BEND - C 8727 PINES PLACE - C	\$3,834.88 \$5,074.19
Jan-20	7503 KINGS RIVER - C	\$3,475.19
Mar-20	8727 PINES PLACE - C 7503 KINGS RIVER - C 7702 PINEHURST SHADOW - C 8247 MAGNOLIA GLEN - i	\$5,211.67 \$1,407.81
		\$1,228.68 \$8,899.16
eb-20	8015 SEVENTEENTH GREEN - C 19503 ATASCOCITA SHORES - I 19907 PINEHURST TRAIL - I	\$3,740.17 \$4,387.88
Mar-20	20220 ATASCOCITA SHORES - C	\$2,887.00
Mar-20 eb-20	8503 PINES PLACE - c 20226 ATASCOCITS SHORES - C 20507 FOREST STREAM - I	\$3,289.96 \$1,131.41
Apr-20	19623 HURSTWOOD - I	\$1,533.44 \$1,207.69
Apr-20	8114 PINE GREEN - c 8502 PINES PLACE - I	\$3,466.05 \$1,961.91
May-20	7811 TAMARRON COURT - C 19510 SWEETGUM FOREST - C	\$8,874.93 \$3,317.36
Aav-20	20410 PERRYOAK - I	\$1,679.26
Aay-20	8707 PINES PLACE - I 20119 ATASCOCITA SHORES - I	\$2,152.24 \$3,768.72
May-18	1 NOBLE RUN - I 8407 PINE SHORES - C	\$513.87 \$1,706.43
May-20	20080 SUNNY SHORES - C 7821 FM 1960 F - C	\$3,083.68 \$1,207.69
Jul-20	20246 ATASCOCITA LAKE - C	\$3,052.98
ug-20 Jul-20	20246 ATASCOCITA LAKE - C 19710 SWEET FOREST - I 20406 DAWN MIST - I 21102 ATASCOCITA PINES - C	\$3,219.16 \$1,600.83
\ug-20	20510 RIVERSIDE PINES - C	\$3,048.76 \$2,261.27
Lun-20	8007 TWELETH FAIRWAY - C	\$3,812.63 \$3,330.52
Aug-20	19288 W LAKE HOUSTON - I 20510 PERRYOAK - C 20338 ATASCOCITA SHORES - C	\$6,813.24 \$9,314.38
Sep-20	FM 1960	\$5,203.91
sep-20 Sep-20	20518 FOREST STREAM - C 8338 BUNKER BEND - I	\$9,852.50 \$2,255.06
Oct-20 Oct-20	2038 BUNKER BEND - I 19818 SWEETGUM FOREST - C 8003 SEVENTEENTH GREEN - C 8002 TWELFTH FAIRWAY - I	\$4,106.41 \$4,457.91
Oct-20 Oct-20	8002 TWELFTH FAIRWAY - I 8300 FM 1960 - C	\$2,493.66 \$2,290.03
Oct-20	8300 FM 1960 - C FM 1960 8311 ATASCOCITA LAKE - I 20319 SPOONDWOOD - I	\$18,984.35 \$3,494.13
Dec-20	20319 SPOONDWOOD - I	\$2,915.18
Jan-21	20110 ATASCOCITA LAKE - I	\$2,994.38 \$1,893.55
eb-21	8722 TIMBER VIEW - C 8019 SEVENTEENTH GREEN - C	\$4,492.50 \$5,775.22
	7806 MAGNOLIA COVE - I 7625 FM 1960 E - I	\$1,442.50 \$3,101.73
Mar-21	8411 FM 1960 - C	\$1,155.64 \$3,425.63
Mar-21 Mar-21 Mar-21	7710 LAGO VISTA - I 8215 AMBER COVE - C 19240 W LAKE HOUSTON	\$4,616.04 \$2,836.16
Apr-21	7214 EM 1960	\$6,558.36
Apr-21	FM 1960 19211 W LAKE HOUSTON	\$15,726.20 \$10,233.38
nay-21 May-21	19211 W LAKE HOUSTON 19211 W LAKE HOUSTON 7501 FM 1960 7417 FM 1960 7811 LAKE MIST - I	\$10,233.38 \$4,346.71 \$1,704.52 \$1,280.82
nay-21		
	GRAND TOTAL	\$1,444,974.43

HARRIS COUNTY MUNICIPAL UTILITY DISTRICT NO. 132 HISTORICAL MAJOR MAINTENANCE SUMMARY Expenses \$2000 and Over Apr-21

REPAIR	WATER PLANT #1	
DATE	DESCRIPTION	COST
Jun-15 REPLA	CED MERCOID SWITCH	\$975.87
Jul-15 REPLA	CED AIR LINE	\$600.49
Jun-15 INSTAL	LED WELL LOANER MOTOR	\$1,320.23
Nov-15 REPAIR	RED WELL 1	\$53,468.64
Jun-16 REPLA	CED 12" CHECK VALVE	\$3,424.14
Sep-16 CLEAN	GST 1	\$15,892.56
Sep-16 REPAIR	RED ATS	\$4,949.32
Aug-17 CLEAN	ED THE GST	\$4,770.49
Sep-17 CLEAN	ED GST AND HPT	\$6,234.49
Aug-17 REPLA	CED BP CONTACTS & WP2	\$6,923.54
Sep-17 REPLA	CED WELL MOTOR	\$42,445.70
	ED GST 1, HPT 1 AND 3	\$3,054.39
Jun-18 CLEAN		\$5,101.70
Aug-18 REPLA	CED AIR COMPRESSOR BELT	\$2,257.20
Dec-18 REPLA	CED SOFT START	\$10,621.02
Jan-19 REPAIR	RED WELL MOTOR	\$29,801.20
Jan-19 REPAIR	RED WELL MOTOR	\$29,801.20
Jun-19 REPLA	CED BLEACH PUMP	\$2,400.00
Jul-19 INSTAL	LED BACKUP BLEACH PUMP	\$2,400.00
Aug-19 REPLA	CED SOIL FROM BLEACH LEAK	\$2,453.95
Oct-19 CALIBF	RATE PLC	\$2,878.74
May-20 REPAIR	R BP 4	\$17,385.50
May-20 REPAIR	R GENERATOR EXHAUST	\$3,755.30
Jan-21 GENER	ATOR RENTAL	\$9,026.56
TOTAL	-	\$261,942.23

REPAIR	LIFT STATION #1	
DATE	DESCRIPTION	COST
	DERAGGED LIFT PUMPS	\$2,080.85
	CLEANED LIFT STATION PURCHASE LIFT PUMPS	\$28,429.56 \$85,987.55
	REPLACED BREAKERS AND OVERLOADS	\$6,292.44
	CLEANED LIFT STATION AFTER HURRICANE	\$9,682.83
	REPLACED VENT CLEANED LIFT STATION	\$2,133.56 \$5,459.65
Oct-18 II	NSTALLED CONTROL PANEL EXHAUST FAN	\$2,303.94
Nov-18 F	REPAIRED RAILS	\$2,661.12
	NSTALLED SOFT START	\$2,792.44
	REPAIRED LIFT PUMP 2	\$17,500.57
	REPAIRED LP 1	\$18,168.47
	CLEANED GREASE FROM LIFT STATION	\$25,808.13 \$1.278.65
	REMOVE RAGS FROM LP3 CLEANED GREASE FROM LIFT STATION	\$1,278.65
	REPLACED LP3 CONTACTS	\$1,722.82
	REPAIRED LP2 CHECK VALVE	\$2,761.35
	ADDITIONAL LS CLEANING	\$6.068.09
Apr-20 F	PURCHASED/INSTALLED MIXERS	\$22,241.95
	REPAIRED LP 1	\$24,109.38
Aug-20 II	NSTALLED RENTAL GENERATOR	\$10,441.80
	CLEANED LS	\$8,764.38
	CLEANED LS	\$10,369.09
	GENERATOR RENTAL	\$15,552.90
	GENERATOR RENTAL	\$8,023.40
1	FOTAL	\$333,826.41

	WATER PLANT #2	
REPAIR		
DATE	DESCRIPTION	COST
Jun-15 REF	PLACED BOOSTER PUMP 2 BREAKER	\$5.977.91
	PLACED WELL MOTOR	\$32,302.60
	PAIRED WELL METER	\$4.364.80
Feb-16 REF	PAIRED BOOSTER PUMP MOTOR 1	\$4,199.53
Nov-15 REF	PLACED GENERATOR TRANSFER SWITCH	\$18,063.27
Dec-16 REF	PAIRED BP MOTOR 3	\$5,696.21
Feb-17 REI	NSTALLED BP MOTOR 1	\$3,631.57
Sep-17 VAC	CTORED AND CLEANED GST	\$3,995.07
May-18 PUC	CHASED CONTROL TRANSFORMER	\$4,790.72
May-18 REF	PLACED BOOSTER PUMP 3 STARTER	\$4,232.10
Sep-18 REF	PLACED BP MOTOR 1	\$5,992.59
Sep-18 REF	PAIR BP2	\$5,041.69
Nov-18 REF	PLACED 12" GATE VALVE	\$3,749.19
Feb-19 PUF	RCHASED AIR RELEASE VALVE	\$2,490.40
Mar-19 GLE	EANED GST 2	\$4,950.00
Jun-19 REF	PLACED BLEACH PUMP	\$2,400.00
Jul-19 INS	TALLED BACKUP BLEACH PUMP	\$2,400.00
Feb-20 REF	PAIR AIR RELEASE VALVE	\$3,462.13
Mar-20 INS	TALL SURGE PROTECTION	\$2,964.07
Mar-20 REF	PLACED GST LEVEL GAUGE	\$3,365.61
TOT	TAL	\$117,739.78

REPAIR	LIFT STATION #2			
DATE	DESCRIPTION	COST		
Apr-18 REPLACED ATS \$5,0 Jun-18 REPLACED LP3 \$12,1 Jun-18 CLEANED LIFT STATION \$2,2 Sep-18 REPLACED GENERATOR \$37,9 May-19 CLEANED LIFT STATION \$2,0				
IUIA	L	\$57,441.89		
	LIFT STATION #3]		
REPAIR				
DATE	DESCRIPTION	COST		
		\$5,357.65 \$5,081.63 \$37,950.00 \$8,500.00		
τοτα	L	\$56,889.28		

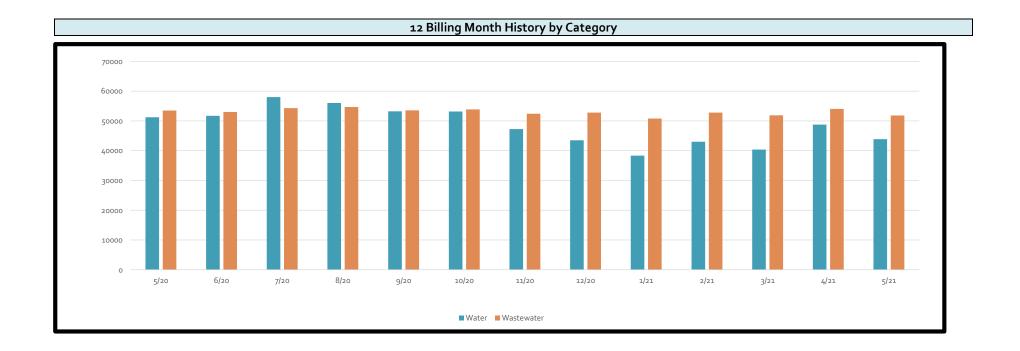
	WATER LINE REPAIRS		Jan-18 8010 REBAWOOD - C	\$3,666.96
REPAIR DATE	ADDRESS	COST	Jan-18 20015 LEGEND OAKS - C Feb-18 8118 PINE GREEN - C	\$1,313.40
			Feb-18 8603 SUMMIT PINES - C	\$3,106.23 \$2,019.63
Jan-15 8627 Jun-15 2122	7 PINES PLACE - C 22 ATASCOCITA PLACE - I 22 CHO; PINE SHORES - C 33 RIVER; ATASCOCITA SHORES - I 3 LAKE MIST - C 22 PERRYOAK - C 3 MAGNOLIA GLEN - I 15 ARROW COVE - C E ECHO; PINE SHORES - I 39 ATASCOCITA SHORES - C ANED AND OPERATED VALVES 6 ATASCOCITA LAKE WAY - C 3 DEATON - C	\$4,328.75 \$2,135.64	Jan-18 8726 TIMBER VIEW - C Mar-18 8338 ATASCOCITA LAKE WAY - C	\$2,375.25 \$4,431.94
Jun-15 PINE		\$4,643.85 \$2,467.00	Mar-18 8338 ATASCOCITA LAKE WAY - C Apr-18 8214 SHOREGROVE - C Apr-18 8019 REBAWOOD - C	\$8,804.99 \$2,935.94
Jun-15 7803	3 LAKE MIST - C	\$57,350.34	Apr-18 20419 SPOONWOOD - C	\$3,145.69
Jun-15 2042 Jun-15 8203	22 PERRYOAK - C 3 MAGNOLIA GLEN - I	\$3,480.62 \$2,861.71	Apr-18 7814 TWELFTH FAIRWAY - C May-18 8014 PINE CUP - C	\$4,227.35 \$3,541.21
Jun-15 2031		\$3,915.68	May-18 19520 PINEHURST TRAIL - C May-18 ATASCA OAKS;FM 1960-C	\$6,334.31 \$3,150.28
Jul-15 2033	39 ATASCOCITA SHORES - C	\$3,967.68 \$6,434.08	Mar-18 8731 PINES PLACE - C	\$3,431.57
Jul-15 CLE Mar-15 8406	ANED AND OPERATED VALVES 6 ATASCOCITA LAKE WAY - C	\$10,293.06 \$2,491.30	Jun-18 20007 PINEHURST BEND - I Jun-18 8710 FM 1960	\$2,164.48 \$4,686.21
	3 DEATON - C) HURST FOREST - C	\$2,727.43	Apr-18 20503 ATASCOCITA SHORES - C Aug-18 20019 SWEETGUM FOREST - I Jul-18 8739 PINES PLACE - C Aug-18 20228 SUNNY SHORES - C Aug-18 ATASCOCITA SHORES	\$6,436.23 \$3,458.34
Oct-15 2051	10 SUNNY SHORES - C	\$4,325.73 \$3,199.05	Jul-18 8739 PINES PLACE - C	\$7,779.47
	06 ATASCOCITA LAKE 4 BUNKER BEND - C	\$1,366.75 \$7,911.10	Aug-18 20228 SUNNY SHORES - C Aug-18 7806 PINE GREEN - C	\$4,672.74 \$2,125.90
Oct-15 2054	43 ATASCOCITA SHORES - C 3 PINES PLACE - C	\$3,394.63 \$3,747.85	Aug-18 ATASCOCITA SHORES Aug-18 8306 BUNKER BEND - C Aug-18 20015 LEGEN OAKS - C Sep-18 8222 AMBER COVE - C	\$12,704.48 \$2,266.60
Oct-15 2050	06 ATASCOCITA SHORES - C	\$3,661.83	Aug-18 20015 LEGEN OAKS - C	\$2,579.92
Sep-15 2031 Oct-15 8331	10 ATASCOCITA SHORES - C 10 SPOONWOOD - C 1 LAUREL LEAF - C	\$11,368.97 \$3,068.52	Sep-18 8222 AMBER COVE - C Sep-18 20327 ACAPULCO COVE - C Sep-18 8203 AMBER COVE - C Oct-18 8519 REBAWOOD - C	\$4,297.22 \$4,867.77
Oct-15 6300) FM 1960 EAST	\$5,442.06	Sep-18 8203 AMBER COVE - C Oct-18 8519 REBAWOOD - C	\$3,181.84 \$4,589.81
Oct-15 203 Oct-15 8022	2 TWELFTH FAIRWAY - C	\$9,045.70 \$12,269.95	Oct-18 20330 ATASCOCITA SHORES - I	\$5,149.74
Nov-15 2040 Oct-15 1952	07 SUNNY SHORES - C 23 AUTUMN CREEK - C	\$2,556.33 \$5,227.53	Oct-18 20320 ATSCOCITA SHORES - C Jan-19 8954 SHIREVIEW - C	\$5,654.12 \$3,133.26
Oct-15 1960	D7 AUTUMN CREEK - C	\$2,661.06	Jan-19 20526 PERRYOAK - C	\$4,308.30
Nov-15 2000	06 ATASCOCITA SHORES - C 10 SPOONWOOD - C 11 AUREL LEAF - C 0 FM 1960 EAST 19 ATASCOCITA SHORES 21 WELFTH FAIRWAY - C 77 SUNNY SHORES - C 23 AUTUMN CREEK - C 70 AUTUMN CREEK - C 71 AUTUMN CREEK - C 71 AUTUMN CREEK - C 72 AUTUMN CREEK - C 74 EIGHTEENTH FAIRWAY - 1 15 ATASCOCITA SHORES - 1 7 SEVENTEENTH GREEN - 1 21 PINE SHORES - 1 70 AUTUMN CREEK - C 31 AURST DE PINES - C 31 AURST DE PINES - C 31 AURST DE PINES - C	\$4,935.76	Jan-19 20014 EITHGEENTH FAIRWAY - C Dec-18 18918 TOWN CENTER - C	\$4,679.65 \$8,337.57
Nov-15 2001 Dec-15 2011	14 EIGHTEENTH FAIRWAY - I 15 ATASCOCITA SHORES - I	\$6,256.40 \$4,903.00	Mar-19 19511 SHOREVIEW - I Mar-19 7806 BEAVER LAKE - C	\$2,347.55 \$3,399.42
Jan-16 8007	7 SEVENTEENTH GREEN - I	\$2,083.81	Jan-19 20515 RIVERSIDE PINES - C	\$2,197.77 \$2,932.66
Feb-16 2051	10 RIVERSIDE PINES - C	\$2,102.09 \$6,046.17	Mar-19 8510 PINES PLACE - C Apr-19 8343 ATASCOCITA LAKE WAY - I	\$2,932.66 \$5,779.41
Feb-16 8003 Nov-15 2001	3 HURST FOREST - C 10 EIGHTEENTH FAIRWAY - I	\$4,834.19 \$3,280.48	Apr-19 KINGS PARKWAY;FM 1960 May-19 8303 ACAPULCO COVE - I	\$4,448.37 \$2,789.52
Jan-16 1951	3 HURST FOREST - C 10 EIGHTEENTH FAIRWAY - I 11 SWEETGUM FOREST - C 4 DINE CUR	\$2,225.98	May-19 8346 ATASCOCITA LAKE WAY - C	\$4,363.14
Jan-10 0014	4 PINE CUP - I) FM 1960 EAST - C	\$2,097.78 \$2,444.82	May-19 DISTRICT AREA - METER TESTING Jun-19 7711 PINE CUP -C	\$12,111.00 \$3,314.00
	7 SEVENTEENTH GREEN - C 19 GAMBLE OAK - C	\$2,936.31 \$3,442.58	Jun-19 8019 SEVENTEENTH GREEN - C Jun-19 20007 EIGHTEENTH FAIRWAY - I	\$8,023.69 \$2,741.94
			Jun-19 8307 LAUREL LEAF - I	\$2,899.79
May-16 ATA May-16 2032	15A SUNNY SHORES - C SCA OAKS FV - C 23 ATASCOCITA SHORES - C 33 PINEHURST PLACE - C 2 ARROW COVE - C 7 CHERRY PLACE CT - I 5 LAKE MIST COURT - I	\$2,986.82 \$3,146.90	Jul-19 7525 FM 1960 - I Jul-19 8419 PINE SHORES - C	\$2,832.29 \$5,084.61
Mar-16 2000		\$8,421.19 \$5,925.15	Jul-19 KINGS PARKWAY FV - C	\$2,641.50 \$10,641.36
Jul-16 7807	7 CHERRY PLACE CT - I	\$2,037.52	Aug-19 8742 TIMBER VIEW - C Sep-19 8603 PINES PLACE - C Aug-19 8514 PINES PLACE - C	\$5,173.78
	5 LAKE MIST COURT - I 5 SEVENTEENTH GREEN - C	\$6,193.83 \$2,039.37	Aug-19 8514 PINES PLACE - C Oct-19 8026 TWEFLTH FAIRWAY - C	\$4,298.80 \$4,164.82
	23 AUTUMN CREEK - C 07 AUTUMN CREEK - C	\$7,138.91 \$2,703.02	Aug-19 8/42 TIMBER VIEW - C Seep-19 8603 PINSE PLACE - C Aug-19 8514 PINES PLACE - C Oct-19 8026 TWEFLTH FAIRWAY - C Oct-19 SUNNY SHORES - C Oct-19 PINE ECHO - C	\$2,476.59 \$2,893.00
Oct-16 2034	47 ACAPULCO COVE - C	\$3,782.50	OCT-19 PINES PLACE - C	\$27,052.51
	3 PINES PLACE - C)3 MAGNOLIA BEND - C	\$3,078.73 \$3,567.03	Nov-19 7011 FM 1960 - C Dec-19 19514 SANDY SHORE - C	\$8,828.37 \$3,340.57
	5 ATASCOCITA ROAD - C) TWELFTH FAIRWAY - C	\$3,655.78 \$3,400.30	Dec-19 19514 SANDY SHORE - C Dec-19 20914 ATASCOCITA POINT - C Dec-19 20123 SUNN Y SHORES - C	\$4,932.70 \$4,088.15
Nov-16 8111	1 PINE GREEN - C	\$2,094.02	Jan-20 8423 ATSCOCITA LAKE WAY - C	\$3,494.87
	18 SWEETGUM FOREST - C 5 FM 1960 EAST - C	\$2,748.21 \$3,515.75	Jan-20 20415 WOODSONG - I Jan-20 8727 PINES PLACE - I	\$2,375.39 \$4,031.01
) SEVENTEENTH GREEN - C 31 ACAPULCO COVE - C	\$4,720.61 \$4,653.77	Jan-20 7503 KINGS RIVER - C Jan-20 7702 PINEHURST SHADOW - C	\$3,475.19 \$5,211.67
Dec-16 2034	42 ALLEGRO SHORES - C	\$4,723.76	Feb-20 8015 SEVENTEENTH GREEN - C	\$8,899.16
Dec-16 7501 Feb-17 2000	1 FM 1960 EAST - C D6 LUCIA - I	\$23,597.73 \$2,046.02	Feb-20 19503 ATASCOCITA SHORES - I Jan-20 8318 BUNKER BEND - C	\$3,740.17 \$3,834.88
	9 LAUREL LEAF - C 56 IVY POINT - C	\$4,390.59 \$2,705.39	Dec-19 20266 IVY POINT - C Jan-20 8727 PINES PLACE - C	\$3,246.32 \$5,074.19
Mar-17 2001	10 FAWN HOLLOW - C	\$2,341.45	Mar-20 20220 ATASCOCITA SHORES - C	\$2,887.00
	9 PINES PLACE - C 10 SUNCOVE -C	\$6,007.08 \$2,603.08	Mar-20 8503 PINES PLACE - c Apr-20 8114 PINE GREEN - c	\$3,289.96 \$3,466.05
	35 ACAPULCO COVE - I 3 LAUREL LEAF - C	\$2,286.13 \$3,258.79	May-20 7811 TAMARRON COURT - C May-20 19510 SWEETGUM FOREST - C	\$8,874.93 \$3,317.36
May-17 7815	5 Magnolia Cove Ct	\$2,803.37	May-20 8707 PINES PLACE - I	\$2,152.24
Jun-17 2041	5 PINES PLACE DR - C 11 Spoonwood Dr	\$3,545.23 \$2,153.64	May-20 20119 ATASCOCITA SHORES - I May-20 20080 SUNNY SHORES - C	\$3,768.72 \$3,083.68
	PAIRED 7 COMMERCIAL METERS TERIALS FOR 16 VALVES	\$2,794.00 \$17,811.55	Jul-20 20246 ATASCOCITA LAKE - C Aug-20 19710 SWEET FOREST - I	\$3,052.98 \$3,219.16
Jul-17 INST	TALLED INTERCONNECT VALVE	\$11,438.22	Aug-20 21102 ATASCOCITA PINES - C	\$3,048.76
	11 PINE ECHO DR FALLED 16-INCH VALVE 7351 FM 1960	\$3,661.53 \$8,627.16	Aug-20 20510 RIVERSIDE PINES - C Aug-20 8007 TWELFTH FAIRWAY - C	\$2,261.27 \$3,812.63
	TALLED 16-INCH INSTA-VALVE 72151 FM 1960 TALLED 2' IRR SHORT TAP AND METER	\$37,291.88 \$3,000.00	Aug-20 19298 W LAKE HOUSTON - I Aug-20 20510 PERRYOAK - C	\$3,330.52 \$6,813.24
Sep-17 8323	3 REBAWOOD - C	\$10,216.71	Sep-20 20338 ATASCOCITA SHORES - C	\$9,314.38
Sep-17 7807	6 SEVENTEENTH GREEN - I 7 CHERRY PLACE CT - C	\$2,266.92 \$9,872.10	Sep-20 FM 1960 Sep-20 20518 FOREST STREAM - C	\$5,203.91 \$9,852.50
	9 PINES PLACE - C 11 PINE ECHO - C	\$2,353.85 \$7,316.28	Sep-20 8338 BUNKER BEND - I Oct-20 19818 SWEETGUM FOREST - C	\$2,255.06 \$4,106.41
Jul-17 8300	0 FM 1960 METER	\$9,362.10	Oct-20 8003 SEVENTEENTH GREEN - C	\$4,457.91
) TIMBER VIEW - C) BUNKER BEND - C	\$2,079.00 \$2,578.62	Oct-20 8002 TWELFTH FAIRWAY - I Oct-20 8300 FM 1960 - C	\$2,493.66 \$2,290.03
Oct-17 8030) TWELFTH FAIRWAY - C 30 PERRYOAK-C	\$3,143.95 \$8,210.09	Oct-20 FM 1960 Nov-20 8311 ATASCOCITA LAKE - I	\$18,984.35 \$3,494.13
Dec-17 8423	3 REBAWOOD - C	\$4,573.32	Dec-20 20319 SPOONWOOD - I	\$2,915.18
	3 PINES PLACE - C 19 ATASCOCITA SHORES	\$2,539.85 \$2,359.29	Jan-21 20110 ATASCOCITA LAKE - I Feb-21 8722 TIMBER VIEW - C	\$2,994.38 \$4,492.50
			Mar-21 7625 FM 1960 E - I Mar-21 7710 LAGO VISTA - I	\$3,101.73 \$3,425.63
			Mar-21 8215 AMBER COVE - C	\$4,616.04
			Mar-21 19240 W LAKE HOUSTON Apr-21 7214 FM 1960	\$2,836.16 \$6,558.36
			Apr-21 FM 1960 Feb-21 8019 SEVENTEENTH GREEN - C	\$15,726.20
			May-21 19211 W LAKE HOUSTON	\$5,775.22 \$10,233.38
			May-21 7501 FM 1960	\$4,346.71
TOT	AL	\$530,799.31	TOTAL	\$1,055,390.20

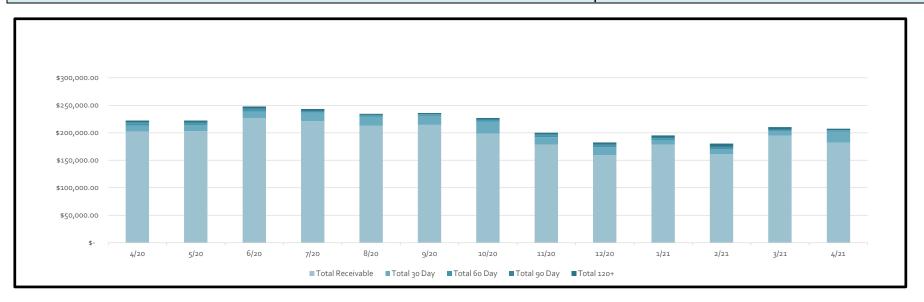
	SEWER LINE REPAIRS			
REPAIR DATE	ADDRESS	COST		
	12211200			
Apr-15	19703 FAIRWAY ISLAND - C	\$2,860.00		
Jun-15	20019 SWEETGUM FOREST - C	\$4,083.24		
	7803 LAKE MIST - C	\$3,085.06		
	GOLF COURSE STORM LINE	\$9,459.68		
	20314 ALLEGRO SHORES - C	\$5,720.32		
	20511 PERRYOAK - C	\$3,025.00		
	8307 REBAWOOD - C	\$8,307.75		
	8218 AMBER COVE - I	\$2,731.44		
	20014 EIGHTEENTH FAIRWAY - C	\$37,580.54		
	20014 EIGHTEENTH FAIRWAY - C	\$3,200.86		
	LIFT STATION 1	\$2,453.93		
	PURCHASED 18" CHECK VALVE	\$14,522.39		
	8307 REBAWOOD - I	\$3,090.52		
	7907 PINE GREEN - I	\$2,223.16		
	GIS Survey	\$5,780.00		
	GIS Survey	\$7,760.00		
	GIS Survey	\$2,760.00		
	8314 BUNKER BEND - C	\$3,502.40		
	20303 SPOONWOOD - C	\$2,626.80		
	19706 FAIRWAY ISLAND - C 20303 SPOONWOOD - I	\$4,876.66		
	20303 SPOONWOOD - 1 8314 BUNKER BEND - C	\$2,531.21		
	20102 ATASCOCITA SHORES - C	\$2,750.00 \$2,750.00		
	20102 ATASCOCITA SHORES - C 20303 SPOONWOOD - C	\$2,750.00		
	21219 KINGS RIVER POINT	\$2,020.20		
	21219 KINGS RIVER POINT	\$4,535.54		
	8318 BUNKER BEND	\$38,222,12		
	8731 PINES PLACE	\$9,578.17		
	8743 PINES PLACE	\$5.679.03		
	SUNNY SHORES	\$7,579.12		
	21219 KINGS RIVER POINT	\$8,863.25		
	SUNNY SHORES;COUNTRY CLUB	\$59,876.30		
	COUNTRY CLUB	\$6,291.90		
	TWELFTH FAIRWAY: FAIRWAY ISLAND	\$4,988.50		
Jul-19	DISTRICT AREA - TV STORM LINES	\$3,834.36		
Oct-19	8743 PINES PLACE - SEWER MAIN	\$68,934.42		
Nov-19	7927 FM 1960 EAST - C	\$4,380.77		
Oct-20	8338 BUNKER BEND	\$2,735.15		
Dec-20	8006 FM 1960	\$3,698.90		
Jan-21	8415 PINES PLACE	\$4,245.43		
Jan-21	20402 PERRY OAK - I	\$4,371.31		
Mar-21	8730 TIMBER VIEW - I	\$3,310.67		
	TOTAL	\$386,932.10		



Billing Summary

Description	May-20	May-21
Number of Accounts Billed	1926	1944
Avg Water Use for Accounts Billed in gallon	15,449	11,481
Total Billed	\$ 198,411	\$ 174,882
Total Aged Receivables	\$ 4,167	\$ 7,249
Total Receivables	\$ 202,578	\$ 182,131





12 Month Accounts Receivable and Collections Report

Date	Total Receivable	Total 30 Day	Total 6o Day	Total 90 Day	Total 120+
4/20	\$ 202,578.21	\$ 10,531.23	\$ 4,361.57	\$ 1,990.55	\$ 2,929.71
5/20	\$ 203,121.81	\$ 10,299.91	\$ 3,945.39	\$ 2,185.43	\$ 2,618.70
6/20	\$ 227,074.38	\$ 11,241.04	\$ 3,409.20	\$ 2,165.18	\$ 4,141.46
7/20	\$ 221,037.95	\$ 15,597.87	\$ 1,976.30	\$ 1,251.60	\$ 3,328.31
8/20	\$ 212,759.45	\$ 16,326.18	\$ 2,814.70	\$ 667.73	\$ 2,021.19
9/20	\$ 214,451.10	\$ 16,301.68	\$ 2,094.87	\$ 1,081.55	\$ 2,124.34
10/20	\$ 198,506.68	\$ 21,431.04	\$ 3,173.50	\$ 1,185.43	\$ 2,693.59
11/20	\$ 178,479.40	\$ 13,591.84	\$ 3,645.01	\$ 1,621.40	\$ 2,940.67
12/20	\$ 159,072.11	\$ 14,742.33	\$ 2,917.17	\$ 2,216.63	\$ 3,496.98
1/21	\$ 178,362.15	\$ 7,863.54	\$ 3,628.70	\$ 1,448.96	\$ 3,886.01
2/21	\$ 161,052.36	\$ 9,511.84	\$ 2,541.39	\$ 2,078.68	\$ 5,178.28
3/21	\$ 195,018.61	\$ 8,321.57	\$ 1,640.85	\$ 1,751.48	\$ 3,551.58
4/21	\$ 182,130.84	\$ 19,828.14	\$ 1,834.91	\$ 671.60	\$ 2,966.88

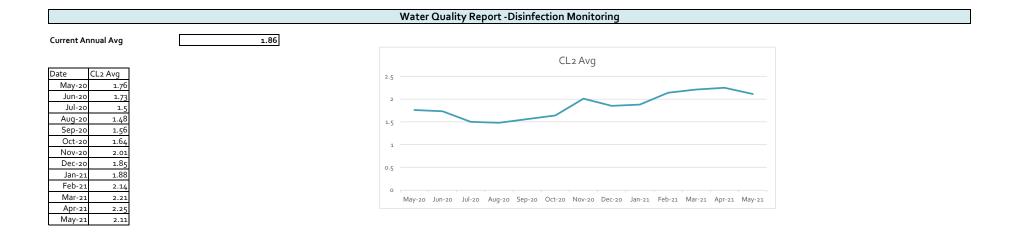
Board Consideration to Write Off	\$0.00
Board Consideration Collections	\$519.21
Delinquent Letters Mailed	81
Delinquent Tags Hung	33
Disconnects for Non Payment	4

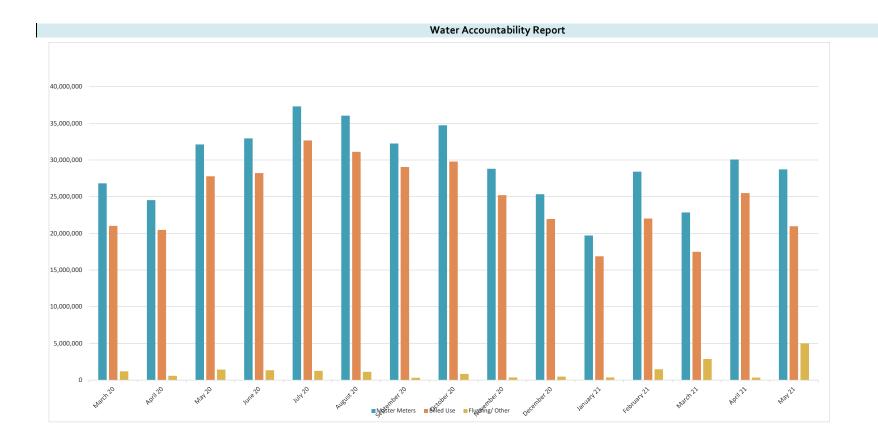
6/11/2021

5/10/2021 5/26/2021 6/1/2021



Water Production and Quality





					Water Ac	countability	Report Historic	al
Month	Read Date	Number of Connections	Master Meters	Billed Use	Flushing/ Other	Gal.s Loss (-)	Accounted For %	
Mar-20	3/26/20	1942	26,814,000	21,018,000	1,182,250	6,978,250	83%	*Mics Leaks caused by contractors
Apr-20	4/24/20	1942	24,527,000	20,481,000	574,600	4,620,600	86%	*Interconnect open with HC151 by contractor
May-20	5/27/20	1943	32,118,000	27,778,000	1,424,145	5,764,145	91%	
Jun-20	6/25/20	1944	32,954,000	28,214,000	1,342,000	6,082,000	90%	
Jul-20	7/24/20	1944	37,312,000	32,659,000	1,258,500	5,911,500	91%	*FV leak on FM 1960
Aug-20	8/25/20	1943	36,043,000	31,124,000	1,117,600	6,036,600	89%	
Sep-20	9/25/20	1944	32,264,000	29,052,000	306,000	3,518,000	91%	
Oct-20	10/27/20	1945	34,748,000	29,778,000	829,200	5,799,200	88%	
Nov-20	11/25/20	1946	28,806,000	25,215,000	354,750	3,945,750	89%	
Dec-20	12/29/20	1945	25,328,000	21,950,000	472,500	3,850,500	89%	
Jan-21	1/27/21	1945	19,717,000	16,864,000	358,500	3,211,500	87%	
Feb-21	2/26/21	1945	28,424,000	22,027,000	1,460,500	7,857,500	83%	*Sold 1,041,000 gallons to HC151 during freeze
Mar-21	3/26/21	1946	22,842,000	17,485,000	2,857,500	8,214,500	89%	
Apr-21	4/28/21	1947	30,081,000	25,480,000	324,600	4,925,600	86%	
May-21	5/28/21	1947	28,727,000	20,964,000	4,975,275	12,738,275	90%	*189,000 temp meter usage directional drilling and 19,000 Webber and 4,000,000 for water main relocation

Work Type / Sub Category	Date Complete	WO Number	Address	Task Details	Equipment Costs	Labor Costs	Materials/Other Service Costs	Sales Tax Total	Total Costs	B/
aintenance, Lift	Complete	Rumber			00313	00313		Total		
LS1										-
General										_
Maintenance & Repairs										
Repairs	5/14/2021	2547138	8411 Fm 1960 Rd E	Investigate a Problem at a Lift Station; 1 lift pump vibrating	\$12.00	\$49.26	\$0.65	\$0.00	\$61.91	
	5/17/2021	2547902	8411 Fm 1960	Investigate a Problem at a Lift	\$96.00	\$591.11	\$0.65	\$0.00	\$687.76	-
			Rd E	Station; high level alarm					.	
	5/18/2021	2550242	8411 Fm 1960 Rd E	Investigate a Problem at a Lift Station; check pump operations after storm	\$8.00	\$32.84	\$0.65	\$0.00	\$41.49	
	5/19/2021	2550247	8411 Fm 1960 Rd E	Investigate a Problem at a Lift Station; autodialer call out	\$32.00	\$197.04	\$0.65	\$0.00	\$229.69	
	5/19/2021	2550252	8411 Fm 1960 Rd E	Investigate a Problem at a Lift Station; lift pump airlocked	\$20.00	\$82.10	\$0.65	\$0.00	\$102.75	
	5/20/2021	2551471	8411 Fm 1960 Rd E	Investigate a Problem at a Lift Station; pumps airlocked	\$24.00	\$98.52	\$0.65	\$0.00	\$123.17	
	5/21/2021	2552423	8411 Fm 1960 Rd E	Investigate a Problem at a Lift Station; lift pump vibration	\$16.00	\$65.68	\$0.65	\$0.00	\$82.33	
	5/25/2021	2554165	8411 Fm 1960 Rd E	Investigate a Problem at a Lift Station; Investigate high level alarm.	\$48.00	\$320.83	\$0.65	\$0.00	\$369.48	
	5/24/2021	2554187	8411 Fm 1960 Rd E	Investigate a Problem at a Lift Station; autodialer call out	\$68.00	\$336.61	\$0.65	\$0.00	\$405.26	
	5/25/2021	2555539	8411 Fm 1960 Rd E	Investigate a Problem at a Lift Station; airlocked pumps	\$16.00	\$65.68	\$0.65	\$0.00	\$82.33	
	5/26/2021	2557684	8411 Fm 1960 Rd E	Investigate a Problem at a Lift Station; pumps vibrations	\$12.00	\$49.26	\$0.65	\$0.00	\$61.91	
	5/28/2021	2560276	8411 Fm 1960 Rd E	Investigate a Problem at a Lift Station; special check	\$4.00	\$16.42	\$0.65	\$0.00	\$21.07	
				General Maintenance & Repairs Total	\$356.00	\$1,905.35	\$7.86	\$0.00	\$2,269.21	F
Maintenance										
	5/20/2021	2534275	8411 Fm 1960 Rd E	General Repair of a Lift Station Asset; Generator rental 3/24 - 4/20	\$0.00	\$0.00	\$4,011.70	\$0.00	\$4,011.70	
	5/18/2021	2548498	8411 Fm 1960 Rd E	General Repair of a Lift Station Asset; Generator Rental	\$0.00	\$0.00	\$4,011.70	\$0.00	\$4,011.70	
	5/25/2021	2554155	8411 Fm 1960 Rd E	General Repair of a Lift Station Asset; High level float alarm	\$144.00	\$785.70	\$4.56	\$0.00	\$934.26	
				Maintenance Total	\$144.00	\$785.70	\$8,027.96	\$0.00	\$8,957.66	T
Other Maintenance										
	3/31/2021	2481227	8411 Fm 1960 Rd E	Lift Station Cleanup; Sched#: 7057 SchedType: CSEM DateSched: 03/01/21	\$10,871.25	\$3,250.07	\$3,456.62	\$0.00	\$17,577.94	
	5/4/2021	2499507	8411 Fm 1960 Rd E	Lift Station Cleanup; Sched#: 7057 SchedType: CSEM DateSched: 04/01/21	\$5,449.15	\$2,098.95	\$1,746.86	\$0.00	\$9,294.96	
		T		Other Maintenance Total	\$16,320.40	\$5,349.02	\$5,203.48	\$0.00	\$26,872.90	r

Work Type / Sub	Date	WO	Address	Task Details	Equipment	Labor	Materials/Other	Sales Tax	Total Costs	B/C
Category	Complete	Number			Costs	Costs	Service Costs	Total		
Predictive Maintenance										
	4/15/2021	2506376	8411 Fm 1960 Rd E	Annual Electrical System & MCC PM (Electrical); Sched#: 3101 SchedType: ELEC DateSched: 04/01/21	\$256.00	\$656.50	\$146.93	\$0.00	\$1,059.43	N
	5/5/2021	2529085	8411 Fm 1960 Rd E	One Month Generator Load Test PM (Mechanical) must verify work type; Sched#: 7308 SchedType: ELEC DateSched: 05/03/21	\$32.00	\$72.75	\$2.49	\$0.00	\$107.24	N
				Predictive Maintenance Total	\$288.00	\$729.25	\$149.42	\$0.00	\$1,166.67	
Preventative Maintenance										
	5/27/2021	2529082	8411 Fm 1960 Rd E	Three Month Communication & Alarm System PM (Electrical); Sched#: 1394 SchedType: ELEC DateSched: 05/03/21	\$48.00	\$128.37	\$12.10	\$0.00	\$188.47	N
				Preventative Maintenance Total	\$48.00	\$128.37	\$12.10	\$0.00	\$188.47	
				LS1 Total	\$17,156.40	\$8,897.69	\$13,400.82	\$0.00	\$39,454.91	
LS2										
General Maintenance & Repairs										
	5/7/2021	2541100	7603 Kings River Pt	Investigate a Problem at a Lift Station; lift pump 2 vibrating	\$8.00	\$49.26	\$0.65	\$0.00	\$57.91	N
	5/11/2021	2543683	7603 Kings River Pt	Meet and/or Assist Consultants or Contractors at a Lift Station; meet contractor	\$8.00	\$32.84	\$0.65	\$0.00	\$41.49	N
	5/13/2021	2545957	7603 Kings River Pt	Investigate a Problem at a Lift Station; gate off track	\$16.00	\$65.68	\$0.00	\$0.00	\$81.68	N
	5/24/2021	2554189	7603 Kings River Pt	Investigate a Problem at a Lift Station; autodialer call out	\$16.00	\$98.52	\$0.65	\$0.00	\$115.17	N
	5/25/2021	2555541	7603 Kings River Pt	Meet and/or Assist Consultants or Contractors at a Lift Station; meet contractor	\$12.00	\$49.26	\$0.65	\$0.00	\$61.91	N
	5/27/2021	2559100	7603 Kings River Pt	Investigate a Problem at a Lift Station; autodialer called out	\$88.00	\$476.17	\$0.65	\$0.00	\$564.83	N
				General Maintenance & Repairs Total	\$148.00	\$771.73	\$3.27	\$0.00	\$923.01	
Predictive Maintenance										
	5/5/2021	2529087	7603 Kings River Pt	One Month Generator Load Test PM (Mechanical) must verify work type; Sched#: 7309 SchedType: ELEC DateSched: 05/03/21	\$32.00	\$72.75	\$2.49	\$0.00	\$107.24	N
				Predictive Maintenance Total	\$32.00	\$72.75	\$2.49	\$0.00	\$107.24	
Preventative Maintenance										

Work Type / Sub Category	Date Complete	WO Number	Address	Task Details	Equipment Costs	Labor Costs	Materials/Other Service Costs	Sales Tax Total	Total Costs	B/C
	5/27/2021	2529084	7603 Kings River Pt	Three Month Communication & Alarm System PM (Electrical); Sched#: 1395 SchedType: ELEC DateSched: 05/03/21	\$48.00	\$128.37	\$12.10	\$0.00	\$188.47	N
				Preventative Maintenance Total	\$48.00	\$128.37	\$12.10	\$0.00	\$188.47	
				LS2 Total	\$228.00	\$972.85	\$17.87	\$0.00	\$1,218.72	
LS3										
General Maintenance & Repairs										
	5/25/2021	2555540	21310 Atascocita Point Dr	Meet and/or Assist Consultants or Contractors at a Lift Station; meet contractor	\$12.00	\$49.26	\$0.65	\$0.00	\$61.91	N
	5/26/2021	2557682	21310 Atascocita Point Dr	Investigate a Problem at a Lift Station; auto-dialer call out	\$16.00	\$65.68	\$0.65	\$0.00	\$82.33	N
				General Maintenance & Repairs Total	\$28.00	\$114.94	\$1.31	\$0.00	\$144.25	
Predictive Maintenance										
	5/5/2021	2529089	21310 Atascocita Point Dr	One Month Generator Load Test PM (Mechanical) must verify work type; Sched#: 7310 SchedType: ELEC DateSched: 05/03/21	\$32.00	\$72.75	\$2.49	\$0.00	\$107.24	N
				Predictive Maintenance Total	\$32.00	\$72.75	\$2.49	\$0.00	\$107.24	
Preventative Maintenance										
	5/27/2021	2529086	21310 Atascocita Point Dr	Three Month Communication & Alarm System PM (Electrical); Sched#: 1396 SchedType: ELEC DateSched: 05/03/21	\$48.00	\$128.37	\$12.10	\$0.00	\$188.47	N
				Preventative Maintenance Total	\$48.00	\$128.37	\$12.10	\$0.00	\$188.47	
				LS3 Total	\$108.00	\$316.06	\$15.90	\$0.00	\$439.96	
				LS Total	\$17,492.40	\$10,186.60	\$13,434.59	\$0.00	\$41,113.60	
Maintenance, Sewer										
General Maintenance & Repairs										
	5/12/2021	2541607	HC132 District Area	Cleaning of a Sewer System;	\$0.00	\$0.00	\$964.84	\$0.00	\$964.84	N
	5/17/2021	2548044	HC132 District Area	Investigate a Sewer System Problem; Checked around sewer system for debris and trash no trash or debris found	\$72.00	\$157.14	\$0.65	\$0.00	\$229.79	N
	5/19/2021	2550180	19510 Sweetgum Forest Dr	Relocate, Repair, Replace or Recondition Sewer System Asset; Cleaned around manhole	\$4.00	\$11.64	\$0.65	\$0.00	\$16.29	N

Work Type / Sub Category	Date Complete	WO Number	Address	Task Details	Equipment Costs	Labor Costs	Materials/Other Service Costs	Sales Tax Total	Total Costs	B/C
carge)	5/24/2021	2553109		Investigate a Sewer System Problem; cust reporting sink hole in front of the house by the mailbox, please investigate and contact customer with results	\$12.00	\$34.92	\$0.65	\$0.00	\$47.57	N
	5/24/2021	2553505	19711 Sweetgum Forest Dr	Investigate a Sewer System Problem; manhole over flowing backing up	\$32.00	\$69.84	\$0.65	\$0.00	\$102.49	N
	5/24/2021	2553506		Investigate a Sewer System Problem; manhole over flowing backing up	\$32.00	\$69.84	\$0.65	\$0.00	\$102.49	N
	5/24/2021	2554149		Relocate, Repair, Replace or Recondition Sewer System Asset; Cleaned around manhole	\$4.00	\$11.64	\$0.65	\$0.00	\$16.29	N
	5/25/2021	2554571		Investigate a Sewer System Problem; customer states he has sewage in his front yard	\$52.00	\$151.32	\$0.65	\$0.00	\$203.97	N
	5/25/2021	2555119	8346 Atascocita Lake Way	Investigate a Sewer System Problem; Investigate and dye tested sink whole	\$24.00	\$91.66	\$11.38	\$0.00	\$127.04	N
	5/25/2021	2555214		Investigate a Sewer System Problem; toilets not flushing	\$24.00	\$52.38	\$0.65	\$0.00	\$77.03	N
	5/25/2021	2555529	8338 Bunker	Relocate, Repair, Replace or Recondition Sewer System Asset; Cleaned around manhole	\$4.00	\$11.64	\$0.65	\$0.00	\$16.29	N
	5/25/2021	2555534		Relocate, Repair, Replace or Recondition Sewer System Asset; Cleaned around manhole	\$4.00	\$11.64	\$0.65	\$0.00	\$16.29	N
	5/26/2021	2557280		Relocate, Repair, Replace or Recondition Sewer System Asset; Cleaned around manhole that was covered	\$4.00	\$11.64	\$0.65	\$0.00	\$16.29	N
	5/26/2021	2557283		Relocate, Repair, Replace or Recondition Sewer System Asset; Cleaned around manhole that was covered	\$4.00	\$11.64	\$0.65	\$0.00	\$16.29	N
	5/27/2021	2558853	7811 Lake Mist Ct	Investigate a Sewer System Problem; inv front yard issue	\$48.00	\$104.76	\$0.65	\$0.00	\$153.41	N
	5/28/2021	2559303	8815 Pine Shores Dr	Investigate a Sewer System Problem; sewer coming out of manhole near address	\$4.00	\$11.64	\$0.65	\$0.00	\$16.29	N
	5/28/2021	2559931	Area	Cleaning of a Sewer System; Used d part in sanitary sewer system manholes in district area	\$112.00	\$162.96	\$0.65	\$0.00	\$275.61	N
				General Maintenance & Repairs Total	\$436.00	\$976.30	\$986.04	\$0.00	\$2,398.34	
				MS Total		\$976.30	\$986.04	\$0.00	\$2,398.34	
Maintenance, Water										
Construction Maintenance										

Work Type / Sub Category	Date Complete	WO Number	Address	Task Details	Equipment Costs	Labor Costs	Materials/Other Service Costs	Sales Tax Total	Total Costs	B/(
outogory	3/6/2021	2488089	7625 Fm 1960 E	Repair a Water System Main Line; EMERGENCY *** ENTIRE REAR EASEMENT** MAIN BREAK **	\$3,015.00	\$4,104.27	\$328.35	\$0.00	\$7,447.62	N
	5/11/2021	2543526	HC132 District Area	Repair a Water System Service Line; Non emergency @FM1960 - repair service line	\$586.25	\$990.75	\$170.09	\$0.00	\$1,747.09	١
	5/19/2021	2548591	HC132 District Area	Repair a Water System Service Line; emergency 19211 west lake houston parkway repair service line leak xst fm 1960 FE	\$2,822.44	\$5,654.27	\$43.78	\$0.00	\$8,520.49	١
	5/26/2021	2556386	7501 Fm 1960 E	Repair, Replace, Adjust, Recondition a Water System Asset; FRONT LEFT EASEMENT, DIGGING UP MAIN VALUE STACK TO RECONDITION AND READJUSTION, EMERGENCY, X-STREET: WESTLAKE HOUSTON PKWY	\$1,675.00	\$2,654.18	\$17.53	\$0.00	\$4,346.71	۸
	5/27/2021	2557962	7417 Fm 1960 E	Repair, Replace, Adjust, Recondition a Water System Asset; Make a temporary 2" tap to bleed the line	\$376.88	\$424.60	\$903.05	\$0.00	\$1,704.52	1
				Construction Maintenance Total	\$8,475.57	\$13,828.06	\$1,462.80	\$0.00	\$23,766.43	
General Maintenance & Repairs										
i	5/3/2021	2534933	8735 Summit Pines Dr	Customer Move Out - Read Meter, Disconnect or Turn Off Service;	\$0.00	\$0.00	\$25.00	\$0.00	\$25.00	
	5/3/2021	2534934	2 Kings River Ct	Customer Move Out - Read Meter, Disconnect or Turn Off Service;	\$0.00	\$0.00	\$25.00	\$0.00	\$25.00	
	5/3/2021	2534935	20519 Riverside Pines Dr	Customer Move Out - Read Meter, Disconnect or Turn Off Service;	\$0.00	\$0.00	\$25.00	\$0.00	\$25.00	1
	5/3/2021	2534936	8214 Magnolia Glen Dr	Customer Move Out - Read Meter, Disconnect or Turn Off Service;	\$0.00	\$0.00	\$25.00	\$0.00	\$25.00	1
	5/3/2021	2534937	19939 18th Fairway Dr	Customer Move Out - Read Meter, Disconnect or Turn Off Service;	\$0.00	\$0.00	\$25.00	\$0.00	\$25.00	I
	5/3/2021	2534938	18718 Atasca Oaks Dr	Customer Move Out - Read Meter, Disconnect or Turn Off Service;	\$0.00	\$0.00	\$25.00	\$0.00	\$25.00	
	5/3/2021	2535088	8735 Summit Pines Dr	Customer Move In - Read Meter, Reconnect or Turn On Service;	\$0.00	\$0.00	\$25.00	\$0.00	\$25.00	I
	5/3/2021	2535089	19939 18th Fairway Dr	Customer Move In - Read Meter, Reconnect or Turn On Service;	\$0.00	\$0.00	\$25.00	\$0.00	\$25.00	
	5/3/2021	2535090	18718 Atasca Oaks Dr	Customer Move In - Read Meter, Reconnect or Turn On Service;	\$0.00	\$0.00	\$25.00	\$0.00	\$25.00	
	5/3/2021	2535824	8731 Summit Pines Dr	Customer Move In - Read Meter, Reconnect or Turn On Service;	\$0.00	\$0.00	\$25.00	\$0.00	\$25.00	

Work Type / Sub Category	Date Complete	WO Number	Address	Task Details	Equipment Costs	Labor Costs	Materials/Other Service Costs	Sales Tax Total	Total Costs	B/C
	5/3/2021	2535920	20103 18th Fairway Dr	Customer Move Out - Read Meter, Disconnect or Turn Off Service;	\$0.00	\$0.00	\$25.00	\$0.00	\$25.00	N
	5/4/2021	2536569	6815 Kingwood Glen Dr	Customer Move Out - Read Meter, Disconnect or Turn Off Service;	\$0.00	\$0.00	\$25.00	\$0.00	\$25.00	N
	5/4/2021	2536621	20232 Sunny Shores Dr	Customer Move In - Read Meter, Reconnect or Turn On Service;	\$0.00	\$0.00	\$25.00	\$0.00	\$25.00	N
	5/3/2021	2536809	20103 18th Fairway Dr	Customer Move In - Read Meter, Reconnect or Turn On Service;	\$0.00	\$0.00	\$25.00	\$0.00	\$25.00	N
	5/5/2021	2538064	8119 Pine Green Ln	Read Meter, Check For Leaks, Customer Requested; reread meter check for leaks and accuracy customer states meter reads 28000 gallons in two days	\$8.00	\$23.28	\$0.89	\$0.00	\$32.17	N
	5/5/2021	2538598	HC132 District Area	Hang Tags in District Area (Delinquent, NSF, customer service notice, boil water notices (active & resend), VWU); Hung billtags	\$8.00	\$23.28	\$1.58	\$0.00	\$32.86	N
	5/5/2021	2538605	8115 17th Green Dr	Investigate Water System Leak; Saw water on the road found a leak that looks to be on the irrigation	\$8.00	\$23.28	\$0.65	\$0.00	\$31.93	N
	5/6/2021	2538957	20511 Atascocita Shores Dr	Customer Move Out - Read Meter, Disconnect or Turn Off Service;	\$0.00	\$0.00	\$25.00	\$0.00	\$25.00	N
	5/6/2021	2539955	20034 18th Fairway Dr	Investigate Water System Leak; Saw water on the road and dug around found that the curbstop was broken made contact with customer	\$4.00	\$11.64	\$0.65	\$0.00	\$16.29	N
	5/6/2021	2539957	20034 18th Fairway Dr	Relocate, Repair, Replace or Recondition Water System Asset; curbbstop with a new used gaskets to connect mtr flushed house and hung tag	\$12.00	\$34.92	\$52.04	\$0.00	\$98.96	N
	5/6/2021	2539961	20034 18th Fairway Dr	Repair, Replace or Adjust a Water Meter Box Assembly; Replaced broken meter box with a new	\$4.00	\$11.64	\$20.45	\$0.00	\$36.09	N
	5/6/2021	2539964	8106 Hurst Forest Dr	Investigate Water System Leak; Saw water running down the road and investigated and found that the drain pipe was leaking left door tag	\$4.00	\$11.64	\$0.89	\$0.00	\$16.53	N

Work Type / Sub Category	Date Complete	WO Number	Address	Task Details	Equipment Costs	Labor Costs	Materials/Other Service Costs	Sales Tax Total	Total Costs	B/C
	5/6/2021	2539972	6803 Kingwood Glen Dr	Replace, Adjust or Reset a Water Meter Box Lid; Replaced broken meter box lid	\$4.00	\$11.64		\$0.00	\$28.01	N
	5/6/2021	2539975	HC132 District Area	Hang Tags in District Area (Delinquent, NSF, customer service notice, boil water notices (active & resend), VWU); hung door tags	\$4.00	\$11.64	\$1.12	\$0.00	\$16.76	N
	5/7/2021	2540150	8010 Fm 1960 E	Customer Move Out - Read Meter, Disconnect or Turn Off Service;	\$0.00	\$0.00	\$25.00	\$0.00	\$25.00	N
	5/7/2021	2540151	7519 Kings River Cir	Customer Move Out - Read Meter, Disconnect or Turn Off Service;	\$0.00	\$0.00	\$25.00	\$0.00	\$25.00	N
	5/7/2021	2540174	8010 Fm 1960 E	Customer Move In - Read Meter, Reconnect or Turn On Service;	\$0.00	\$0.00		\$0.00	\$25.00	Ν
	5/7/2021	2540175	7519 Kings River Cir	Customer Move In - Read Meter, Reconnect or Turn On Service;	\$0.00	\$0.00		\$0.00	\$25.00	Ν
	5/7/2021	2540592	8402 Bunker Bend Dr	Read Meter, Check For Leaks, Customer Requested; cci with concerns about meter readings and accuracy	\$4.00	\$11.64	\$0.89	\$0.00	\$16.53	Ν
	5/7/2021	2540910	8419 Pine Shores Dr	Investigate Water System Leak; Saw water on the road and dug around found that the curbstop was leaking made customer contact	\$4.00	\$11.64	\$0.65	\$0.00	\$16.29	N
	5/7/2021	2540911	8419 Pine Shores Dr	Relocate, Repair, Replace or Recondition Water System Asset; Replaced broken curbstop with a new, used gaskets to connect mtr flushed house and hung tag	\$12.00	\$34.92	\$52.04	\$0.00	\$98.96	N
	5/7/2021	2540912	8419 Pines Place Dr	Repair, Replace or Adjust a Water Meter Box Assembly;	\$4.00	\$11.64	\$20.45	\$0.00	\$36.09	N
	5/7/2021	2540913	19615 Pinehurst Trail Dr	Investigate Water System Leak; Saw water on the road and dug around found that the curbstop was leaking made customer contact	\$4.00	\$11.64	\$0.65	\$0.00	\$16.29	N
	5/7/2021	2540914	19615 Pinehurst Trail Dr	Relocate, Repair, Replace or Recondition Water System Asset; Replaced broken curbstop with a new, used gaskets to connect mtr flushed house and hung tag	\$12.00	\$34.92	\$52.04	\$0.00	\$98.96	N
	5/7/2021	2540915	19615 Pinehurst Trail Dr	Repair, Replace or Adjust a Water Meter Box Assembly;	\$4.00	\$11.64	\$20.45	\$0.00	\$36.09	N
	5/8/2021	2540933	7355 Fm 1960 E	No Water Call, Investigate Problem; cci no water	\$16.00	\$69.84	\$0.65	\$0.00	\$86.49	N
	5/10/2021	2541023	7353 Fm 1960 E	Investigate Water System Leak; customer had leak in street	\$214.10	\$569.72	\$5.16	\$0.00	\$788.98	N
	5/10/2021	2541121	8119 Pine Green Ln	Read Meter, Check For Leaks, Customer Requested; check for leak, test accuracy, tag door	\$4.00	\$11.64	\$0.89	\$0.00	\$16.53	N

Work Type / Sub Category	Date Complete	WO Number	Address	Task Details	Equipment Costs	Labor Costs	Materials/Other Service Costs	Sales Tax Total	Total Costs	B/C
	5/10/2021	2541142	20015 Lucia Ln	Customer Move Out - Read Meter, Disconnect or Turn Off Service;	\$0.00	\$0.00	\$25.00	\$0.00	\$25.00	N
	5/10/2021	2541247	20015 Lucia Ln	Customer Move In - Read Meter, Reconnect or Turn On Service;	\$0.00	\$0.00	\$25.00	\$0.00	\$25.00	N
	5/10/2021	2542011	20523 Riverside Pines Dr	Investigate Water System Leak; I recently discovered that there is a leak at my water meter. The meter box is full of water and refills after bailing it out with no rainfall. Viewing the minute chart on eyeonwater.com, I see numerous times throughout the day when, for as many as 5 consecutive hours, my usage is reported to be 0	\$8.00	\$23.28	\$0.65	\$0.00	\$31.93	N
	5/10/2021	2542292	7353 Fm 1960 E	Repair, Replace or Adjust a Water Meter Box Assembly; Replaced two broken meter boxes with two new ones	\$16.00	\$46.56	\$29.25	\$0.00	\$91.81	N
	5/10/2021	2542293	7610 Pinehurst Shadow Dr	Investigate Water System Leak; Saw water on the road Dug around and found that the irrigation pipe was broken made contact	\$8.00	\$23.28	\$0.65	\$0.00	\$31.93	N
	5/10/2021	2542294	7811 Shelton Shadows Ct	Investigate Water System Leak; Saw water on the road and found that the curbstop was leaking made customer contact	\$4.00	\$11.64	\$0.65	\$0.00	\$16.29	N
	5/10/2021	2542295	7810 Shelton Shadows Ct	Investigate Water System Leak; Saw water on the road and found that the curbstop was leaking made customer contact	\$4.00	\$11.64	\$0.65	\$0.00	\$16.29	N
	5/10/2021	2542296	HC132 District Area	Investigate Water System Leak; Atascocita shores & allegro shores Saw water on the road and investigated by digging found that the irrigation was leaking from the pipe couldn't find the mtr to turn it off	\$12.00	\$34.92	\$0.65	\$0.00	\$47.57	Ν
	5/10/2021	2542297	19300 W Lake Houston Pkwy	Investigate Water System Leak; Saw water leaking from the grass while investigating and digging located it to be on the customers irrigation could not locate the meter to turn off	\$12.00	\$34.92	\$0.65	\$0.00	\$47.57	N
	5/10/2021	2542298	7811 Shelton Shadows Ct	Relocate, Repair, Replace or Recondition Water System Asset; Replaced broken curbstop with a new, used gaskets to connect mtr. Flushed house and made customer contact	\$16.00	\$46.56	\$47.12	\$0.00	\$109.68	N

Work Type / Sub	Date	WO	Address	Task Details	Equipment	Labor	Materials/Other	Sales Tax	Total Costs	B/C
Category	Complete 5/10/2021	Number 2542299	7810 Shelton	Relocate, Repair, Replace or	Costs \$12.00	Costs \$36.01	Service Costs \$47.12	Total \$0.00	\$95.13	N
	0,10,2021	2042233	Shadows Ct	Recondition Water System Asset; Replaced broken curbstop with a new, used gaskets to connect mtr Flushed house and made customer contact	¢12.00	φ00.01	ψ τι.ι Ζ	<i>Q</i> 0.00	φ30.10	N
	5/10/2021	2542300	20523 Riverside Pines Dr	Relocate, Repair, Replace or Recondition Water System Asset; Replaced broken curbstop with a new, used gaskets to connect mtr Flushed house and made customer contact	\$4.00	\$11.64	\$0.82	\$0.00	\$16.46	N
	5/10/2021	2542301	7810 Shelton Shadows Ct	Repair, Replace or Adjust a Water Meter Box Assembly; Replaced broken meter box with a new	\$4.00	\$11.64	\$20.69	\$0.00	\$36.33	N
	5/10/2021	2542316	HC132 District Area	Investigate a Water System Problem; Met with contractor due to a possible main break	\$16.00	\$61.11	\$0.65	\$0.00	\$77.76	N
	5/10/2021	2542317	7355 Fm 1960 E	No Water Call, Investigate Problem; Lowe's calling in no water due to contractor	\$32.00	\$122.22	\$0.65	\$0.00	\$154.87	N
	5/11/2021	2542420	HC132 District Area	Remove Water Meter (Vacant With Usage) - Multi Day WO - See Bulk Accounts for list of Addresses;	\$0.00	\$0.00	\$150.00	\$0.00	\$150.00	N
	5/11/2021	2542570	20119 Atascocita Shores Dr	Customer Move Out - Read Meter, Disconnect or Turn Off Service;	\$0.00	\$0.00	\$25.00	\$0.00	\$25.00	N
	5/11/2021	2543505	HC132 District Area	Meet and/or Assist Consultants or Contractors at a Water System; Met with contractor for a manhole investigation	\$60.00	\$229.16	\$0.65	\$0.00	\$289.81	N
	5/11/2021	2543544	HC132 District Area	Hang Tags in District Area (Delinquent, NSF, customer service notice, boil water notices (active & resend), VWU); Hung bill tags	\$4.00	\$11.64	\$1.12	\$0.00	\$16.76	N
	5/11/2021	2543548	7511 Kings River Dr	Investigate Water System Leak; Saw water on the road and dug around found that the curbstop was leaking made customer contact	\$8.00	\$23.28	\$0.65	\$0.00	\$31.93	N
	5/11/2021	2543550	20314 Allegro Shores Ln	Investigate Water System Leak; Saw water on the road and dug around found that the leak was from the irrigation pipe made customer contact	\$8.00	\$23.28	\$0.65	\$0.00	\$31.93	N

Work Type / Sub Category	Date Complete	WO Number	Address	Task Details	Equipment Costs	Labor Costs	Materials/Other Service Costs	Sales Tax Total	Total Costs	B/C
	5/11/2021	2543551	7130 Fm 1960 E	Investigate Water System Leak; Dylan Called and told me that there was a big leak Around the back of ntb upon arrival I found that the top line was broken and the meter was separated from the PVC pipe call Dylan and let him know	\$16.00	\$46.56	\$0.65	\$0.00	\$63.21	N
	5/11/2021	2543552	7511 Kings River Dr	Relocate, Repair, Replace or Recondition Water System Asset; Replaced broken curbstop with a new one used gaskets to connect mtr flushed house and hung tag	\$12.00	\$34.92	\$102.51	\$0.00	\$149.43	N
	5/11/2021	2543553	19603 Nehoc Ln	AMR Endpoint Repair or Replace; Replaced the broken miu with a new one	\$4.00	\$11.64	\$0.65	\$0.00	\$16.29	N
	5/11/2021	2543554	19715 Fairway Island Dr	AMR Endpoint Repair or Replace; Replaced the broken miu with a new one	\$4.00	\$11.64	\$0.65	\$0.00	\$16.29	N
	5/11/2021	2543555	20034 Legend Oak Dr	AMR Endpoint Repair or Replace; Replaced the broken miu with a new one	\$4.00	\$11.64	\$0.65	\$0.00	\$16.29	N
	5/11/2021	2543556	20206 Atascocita Lake Dr	AMR Endpoint Repair or Replace; Replaced the broken miu with a new one	\$4.00	\$11.64	\$0.65	\$0.00	\$16.29	N
	5/11/2021	2543557	19607 Gamble Oak Dr	Repair, Replace or Adjust a Water Meter Box Assembly; Replaced broken meter box with a new box	\$12.00	\$34.92	\$20.45	\$0.00	\$67.37	N
	5/11/2021	2543558	19726 Sweetgum Forest Dr	Repair, Replace or Adjust a Water Meter Box Assembly; Replaced broken meter box with a new box	\$12.00	\$34.92	\$20.45	\$0.00	\$67.37	N
	5/11/2021	2543559	7707 Pine Green Ln	Replace, Adjust or Reset a Water Meter Box Lid; Replaced broken meter box lid with a new	\$4.00	\$11.64	\$12.37	\$0.00	\$28.01	N
	5/11/2021	2543561	20314 Allegro Shores Ln	Replace, Adjust or Reset a Water Meter Box Lid; Replaced broken meter box lid with a new	\$4.00	\$11.64	\$12.37	\$0.00	\$28.01	N
	5/11/2021	2543562	19715 Fairway Island Dr	Replace, Adjust or Reset a Water Meter Box Lid; Replaced broken meter box lid with a new	\$4.00	\$11.64	\$12.37	\$0.00	\$28.01	N
	5/12/2021	2543992	HC132 District Area	Purchase Supplies for a Water System;	\$0.00	\$0.00	\$2,970.00	\$0.00	\$2,970.00	N
	5/12/2021	2544541	HC132 District Area	Hang Tags in District Area (Delinquent, NSF, customer service notice, boil water notices (active & resend), VWU); Hung 3 green billtags	\$8.00	\$23.28	\$1.12	\$0.00	\$32.40	N
	5/12/2021	2544551	8326 Amber Cove Dr	Investigate Water System Leak; Saw water on the road and while digging found that the customer had a water leak from a buried sprinkler head made customer contact	\$12.00	\$34.92	\$0.65	\$0.00	\$47.57	N

Work Type / Sub Category	Date Complete	WO Number	Address	Task Details	Equipment Costs	Labor Costs	Materials/Other Service Costs	Sales Tax Total	Total Costs	B/C
	5/12/2021	2544552	20007 Pinehurst Bend Dr	Investigate Water System Leak; Saw water on the road and dug around and found that the curbstop was leaking made customer contact	\$4.00	\$11.64	\$0.65	\$0.00	\$16.29	N
	5/12/2021	2544553	19614 Suncove Ln	Investigate Water System Leak; Saw water on the road and dug around found that the customer had a leak on the irrigation pipe next to the box	\$8.00	\$23.28	\$0.65	\$0.00	\$31.93	N
	5/12/2021	2544554	8602 Pine Shores Dr	Investigate Water System Leak; Saw water on the road and dug around found that the curbstop was leaking made customer contact	\$4.00	\$11.64	\$0.65	\$0.00	\$16.29	N
	5/12/2021	2544555	8326 Amber Cove Dr	Replace, Adjust or Reset a Water Meter Box Lid; Replaced broken meter box lid	\$4.00	\$11.64	\$12.37	\$0.00	\$28.01	N
	5/12/2021	2544556	19707 Pine Echo Dr	Replace, Adjust or Reset a Water Meter Box Lid; Replaced broken meter box lid with a new	\$4.00	\$11.64	\$12.37	\$0.00	\$28.01	N
	5/12/2021	2544558	20343 Allegro Shores Ln	AMR Endpoint Repair or Replace; Replaced the broken miu with a new one	\$4.00	\$11.64	\$0.65	\$0.00	\$16.29	N
	5/12/2021	2544559	20347 Allegro Shores Ln	AMR Endpoint Repair or Replace; Replaced the broken miu with a new one	\$4.00	\$11.64	\$0.65	\$0.00	\$16.29	N
	5/12/2021	2544561	20007 Pinehurst Bend Dr	Relocate, Repair, Replace or Recondition Water System Asset; Replaced broken curbstop with a new one used gaskets to connect mtr and flushed the house hung tag	\$12.00	\$34.92	\$52.04	\$0.00	\$98.96	N
	5/12/2021	2544562	8602 Pine Shores Dr	Relocate, Repair, Replace or Recondition Water System Asset; Replaced broken meter box with new	\$12.00	\$34.92	\$52.04	\$0.00	\$98.96	N
	5/12/2021	2544563	20007 Pinehurst Bend Dr	Repair, Replace or Adjust a Water Meter Box Assembly; Replaced broken meter box with a new	\$4.00	\$11.64	\$20.45	\$0.00	\$36.09	N
	5/12/2021	2544564	19614 Suncove Ln	Repair, Replace or Adjust a Water Meter Box Assembly; Replaced broken meter box with a new	\$4.00	\$11.64	\$20.45	\$0.00	\$36.09	N
	5/12/2021	2544565	8602 Pine Shores Dr	Repair, Replace or Adjust a Water Meter Box Assembly; Replaced broken meter box with a new	\$4.00	\$11.64	\$20.45	\$0.00	\$36.09	N
	5/13/2021	2544760	20711 Tamarron Dr	Read Meter, Check For Leaks, Customer Requested; check for leak, test accuracy, tag door, email in results	\$4.00	\$11.64	\$0.89	\$0.00	\$16.53	N
	5/13/2021	2544769	8406 Atascocita Lake Way	Customer Move Out - Read Meter, Disconnect or Turn Off Service;	\$0.00	\$0.00	\$25.00	\$0.00	\$25.00	N

Work Type / Sub Category	Date Complete	WO Number	Address	Task Details	Equipment Costs	Labor Costs	Materials/Other Service Costs	Sales Tax Total	Total Costs	B/C
	5/13/2021	2544770	19710 Hurst Wood Dr	Customer Move Out - Read Meter, Disconnect or Turn Off Service;	\$0.00	\$0.00	\$25.00	\$0.00	\$25.00	N
	5/13/2021	2544821	8406 Atascocita Lake Way	Customer Move In - Read Meter, Reconnect or Turn On Service;	\$0.00	\$0.00	\$25.00	\$0.00	\$25.00	N
	5/13/2021	2544822	20511 Atascocita Shores Dr	Customer Move In - Read Meter, Reconnect or Turn On Service;	\$0.00	\$0.00	\$25.00	\$0.00	\$25.00	N
	5/12/2021	2544887	7355 Fm 1960 E Irr 1	Investigate Water System Leak; Leak on customer irrigation line	\$8.00	\$25.11	\$0.65	\$0.00	\$33.76	N
	5/14/2021	2545368	7606 Pinehurst Shadow Dr	Investigate Water System Leak; cci investigation leak at meter	\$24.00	\$91.66	\$0.65	\$0.00	\$116.31	N
	5/13/2021	2545372	19515 Sandy Shore Ln	Investigate Water System Leak; Customer fixed leak and his side but plumber advise there is a leak before the meter.	\$12.00	\$34.92	\$1.15	\$0.00	\$48.07	N
	5/13/2021	2545701	8007 Pinehurst Trail Cir	Investigate Water System Leak; Saw water on the road and dug around found that the curbstop was leaking made customer contact	\$8.00	\$23.28	\$0.65	\$0.00	\$31.93	N
	5/13/2021	2545702	8007 Pinehurst Trail Cir	Relocate, Repair, Replace or Recondition Water System Asset; Replaced broken curbstop with a new one used gaskets to connect mtr flushed house and hung tag	\$8.00	\$23.28	\$52.04	\$0.00	\$83.32	N
	5/13/2021	2545703	8007 Pinehurst Trail Cir	Repair, Replace or Adjust a Water Meter Box Assembly; Replaced broken meter box with a new box	\$4.00	\$11.64	\$20.45	\$0.00	\$36.09	N
	5/13/2021	2545704	8011 Pine Cup Dr	Investigate Water System Leak; Saw water on the road investigated by pumping out the box found that the customers has a leak on their line left door tag	\$8.00	\$23.28	\$0.89	\$0.00	\$32.17	N
	5/13/2021	2545705	8114 Hurst Forest Dr	Investigate Water System Leak; Saw water on the road investigated by pumping out the box found that the customers has a leak on their line left door tag	\$8.00	\$23.28	\$0.89	\$0.00	\$32.17	N
	5/13/2021	2545706	8110 Hurst Forest Dr	Investigate Water System Leak; Saw water on the road investigated by pumping out the box found that the customers has a leak on their line left door tag	\$4.00	\$11.64	\$0.65	\$0.00	\$16.29	N
	5/13/2021	2545707	8003 Hurst Forest Dr	Investigate Water System Leak; Saw water on the road investigated by pumping out the box found that the customers has a leak on their line left door tag	\$8.00	\$23.28	\$0.89	\$0.00	\$32.17	N

Work Type / Sub Category	Date Complete	WO Number	Address	Task Details	Equipment Costs	Labor Costs	Materials/Other Service Costs	Sales Tax Total	Total Costs	B/C
	5/13/2021	2545711	8110 Hurst Forest Dr	Relocate, Repair, Replace or Recondition Water System Asset; Replaced broken curbstop with a new used gaskets to connect meter flushed house and hung tag	\$12.00	\$34.92	\$52.04	\$0.00	\$98.96	N
	5/13/2021	2545712	20203 Sunny Shores Dr	Repair, Replace or Adjust a Water Meter Box Assembly; Replaced broken meter box with a new one	\$12.00	\$34.92	\$20.45	\$0.00	\$67.37	N
	5/14/2021	2545905	8115 Rebawood Dr	Customer Move Out - Read Meter, Disconnect or Turn Off Service;	\$0.00	\$0.00	\$25.00	\$0.00	\$25.00	N
	5/14/2021	2545918	8115 Rebawood Dr	Customer Move In - Read Meter, Reconnect or Turn On Service;	\$0.00	\$0.00	\$25.00	\$0.00	\$25.00	N
	5/14/2021	2546752	20031 18th Fairway Dr	Investigate Water System Leak; leak at meter	\$16.00	\$75.34	\$0.79	\$0.00	\$92.13	Ν
	5/14/2021	2546814	8115 Rebawood Dr	Investigate Water System Leak; leak near meter	\$12.00	\$37.67	\$0.65	\$0.00	\$50.32	Ν
	5/14/2021	2546815	8115 Rebawood Dr	Turn Off Water Service for Water Consumption; left water off for leak hours lines	\$4.00	\$12.56	\$0.65	\$0.00	\$17.21	N
	5/14/2021	2546816	20315 Arrow Cove Dr	Investigate Water System Leak; leak near meter	\$12.00	\$37.67	\$0.65	\$0.00	\$50.32	N
	5/14/2021	2546817	20315 Arrow Cove Dr	Repair, Replace or Adjust a Water Meter Box Assembly; replace damaged meter box	\$8.00	\$25.11	\$20.45	\$0.00	\$53.56	N
	5/15/2021	2546849	7215 Fm 1960 E	Investigate Poor Water Quality of a Water System; Lupe Tortilla Restaurant sediment in water after backhoe work in area	\$44.00	\$207.18	\$0.65	\$0.00	\$251.83	N
	5/17/2021	2546993	20807 Atascocita Shores Dr	Customer Move Out - Read Meter, Disconnect or Turn Off Service;	\$0.00	\$0.00	\$25.00	\$0.00	\$25.00	N
	5/17/2021	2546994	20522 Atascocita Shores Dr	Customer Move Out - Read Meter, Disconnect or Turn Off Service;	\$0.00	\$0.00	\$25.00	\$0.00	\$25.00	N
	5/17/2021	2547103	20522 Atascocita Shores Dr	Customer Move In - Read Meter, Reconnect or Turn On Service;	\$0.00	\$0.00	\$25.00	\$0.00	\$25.00	Ν
	5/17/2021	2547273	20204 Atascocita Shores Dr	Investigate Water System Leak; investigate for leaks	\$8.00	\$23.28	\$0.89	\$0.00	\$32.17	Ν
	5/17/2021	2547654	8115 Rebawood Dr	No Water Call, Investigate Problem; please call 30 minutes before arrival	\$8.00	\$23.28	\$0.65	\$0.00	\$31.93	N
	5/17/2021	2547891	20014 Atasca Villas Dr	Investigate Water System Leak; Saw water on the road and dug around found that the curbstop was leaking made customer contact	\$4.00	\$11.64	\$0.65	\$0.00	\$16.29	N

Work Type / Sub Category	Date Complete	WO Number	Address	Task Details	Equipment Costs	Labor Costs	Materials/Other Service Costs	Sales Tax Total	Total Costs	B/C
	5/17/2021	2548026	20014 Atasca Villas Dr	Relocate, Repair, Replace or Recondition Water System Asset; Replaced broken curbstop with a new used gaskets to connect meter flushed house and hung tag	\$12.00	\$34.92	\$52.04	\$0.00	\$98.96	N
	5/17/2021	2548027	20014 Atasca Villas Dr	Repair, Replace or Adjust a Water Meter Box Assembly; replace broken meter box with a new one	\$4.00	\$11.64	\$20.45	\$0.00	\$36.09	N
	5/18/2021	2548094	19619 Hurst Wood Dr	Turn Off, Disconnect Water Service for Non Payment - Vacant With Usage, NSF Returned Check, or Delinquent List - From Billing Department; DLQ	\$0.00	\$0.00	\$25.00	\$0.00	\$25.00	N
	5/17/2021	2548250	HC132 District Area	Meet and/or Assist Consultants or Contractors at a Water System; Meet with contractor to discuss shutdown	\$64.00	\$244.44	\$0.65	\$0.00	\$309.09	N
	5/18/2021	2548363	20703 Atascocita Shores Dr	Investigate a Water System Problem; storm drain sinking in	\$8.00	\$23.28	\$0.65	\$0.00	\$31.93	N
	5/18/2021	2548415	20003 Atasca Villas Dr	Customer Move Out - Read Meter, Disconnect or Turn Off Service;	\$0.00	\$0.00	\$25.00	\$0.00	\$25.00	N
	5/18/2021	2548431	20003 Atasca Villas Dr	Customer Move In - Read Meter, Reconnect or Turn On Service;	\$0.00	\$0.00	\$25.00	\$0.00	\$25.00	N
	5/18/2021	2548588	HC132 District Area	Investigate Water System Leak; 19211 west lake Houston pkwy Leak near meter	\$316.00	\$1,395.58	\$1.31	\$0.00	\$1,712.89	N
	5/18/2021	2548670	7405 Fm 1960 E	No Water Call, Investigate Problem; cause unknown	\$4.00	\$11.64	\$0.65	\$0.00	\$16.29	N
	5/18/2021	2548861	HC132 District Area	Flushing of a Water System; monthly flush	\$64.00	\$186.24	\$0.65	\$0.00	\$250.89	Ν
	5/19/2021	2548964	19931 18th Fairway Dr	Remove Water Meter (Vacant with Usage / Illegal Usage); VWU	\$0.00	\$0.00	\$50.00	\$0.00	\$50.00	N
	5/18/2021	2549312	8119 Pine Green Ln	Meet and/or Assist Consultants or Contractors at a Water System; Assisted Accurate in checking the meters accuracy	\$24.00	\$69.84	\$0.65	\$0.00	\$94.49	Ν
	5/19/2021	2549643	7405 Fm 1960 E	Meet and/or Assist Consultants or Contractors at a Water System; Assist cd crew with fire line repairs	\$144.00	\$448.26	\$1.96	\$0.00	\$594.22	Ν
	5/19/2021	2549645	7405 Fm 1960 E	Flushing of a Water System; directional flushing for line repairs	\$32.00	\$96.79	\$1.31	\$0.00	\$130.10	Ν
	5/19/2021	2550166	20007 Atasca Villas Dr	Repair, Replace or Adjust a Water Meter Box Assembly; Replaced broken meter box with a new and cleaned around area	\$12.00	\$34.92	\$20.45	\$0.00	\$67.37	Ν
	5/19/2021	2550169	7806 Hurst Forest Dr	Repair, Replace or Adjust a Water Meter Box Assembly; Replaced broken meter box with a new and cleaned around area	\$12.00	\$34.92	\$20.45	\$0.00	\$67.37	N

Work Type / Sub Category	Date Complete	WO Number	Address	Task Details	Equipment Costs	Labor Costs	Materials/Other Service Costs	Sales Tax Total	Total Costs	B/C
	5/19/2021	2550172	18614 Atasca Oaks Dr	Repair, Replace or Adjust a Water Meter Box Assembly; Replaced broken meter box with a new and cleaned around area	\$12.00	\$34.92	\$20.45	\$0.00	\$67.37	N
	5/19/2021	2550173	7811 17th Green Dr	Repair, Replace or Adjust a Water Meter Box Assembly; Replaced broken meter box with a new and cleaned around area	\$12.00	\$34.92	\$20.45	\$0.00	\$67.37	N
	5/19/2021	2550185	HC132 District Area	Flushing of a Water System; monthly flush	\$44.00	\$128.04	\$0.65	\$0.00	\$172.69	N
	5/20/2021	2550380	19619 Hurst Wood Dr	Turn On Water Service After Disconnect for Non Payment; cs email request	\$0.00	\$0.00	\$25.00	\$0.00	\$25.00	N
	5/20/2021	2550699	8139 17th Green Dr	Customer Move In - Read Meter, Reconnect or Turn On Service;	\$0.00	\$0.00	\$25.00	\$0.00	\$25.00	N
	5/20/2021	2550708	8139 17th Green Dr	Customer Move Out - Read Meter, Disconnect or Turn Off Service;	\$0.00	\$0.00	\$25.00	\$0.00	\$25.00	N
	5/20/2021	2551187	8506 Pine Shores Dr	Repair, Replace or Adjust a Water Meter Box Assembly; Replace damaged meter box	\$8.00	\$25.11	\$20.45	\$0.00	\$53.56	N
	5/20/2021	2551188	8502 Pine Shores Dr	Investigate Water System Leak; Leak at the meter	\$8.00	\$25.11	\$0.65	\$0.00	\$33.76	N
	5/21/2021	2552456	HC132 District Area	Meet and/or Assist Consultants or Contractors at a Water System; Tried to locate valves to isolate main to where they will be tying in new main	\$80.00	\$278.35	\$1.31	\$0.00	\$359.66	N
	5/24/2021	2552550	19602 Pine Cluster Ln	Customer Move Out - Read Meter, Disconnect or Turn Off Service;	\$0.00	\$0.00	\$25.00	\$0.00	\$25.00	N
	5/24/2021	2552644	19602 Pine Cluster Ln	Customer Move In - Read Meter, Reconnect or Turn On Service;	\$0.00	\$0.00	\$25.00	\$0.00	\$25.00	N
	5/24/2021	2552645	19507 Gamble Oak Dr	Customer Move In - Read Meter, Reconnect or Turn On Service;	\$0.00	\$0.00	\$25.00	\$0.00	\$25.00	N
	5/25/2021	2553409	20119 Atascocita Shores Dr	Customer Move In - Read Meter, Reconnect or Turn On Service;	\$0.00	\$0.00	\$25.00	\$0.00	\$25.00	N
	5/24/2021	2553954	19719 Hurst Wood Dr	Repair, Replace or Adjust a Water Meter Box Assembly; Replaced broken meter box with a new	\$12.00	\$34.92	\$20.45	\$0.00	\$67.37	N
	5/24/2021	2554015	19930 18th Fairway Dr	Repair, Replace or Adjust a Water Meter Box Assembly; Replaced broken meter box with a new	\$12.00	\$34.92	\$20.45	\$0.00	\$67.37	N
	5/24/2021	2554106	20006 Sweetgum Forest Dr	Repair, Replace or Adjust a Water Meter Box Assembly; Replaced broken meter box with a new	\$12.00	\$34.92	\$20.45	\$0.00	\$67.37	N
	5/25/2021	2554304	20015 Lucia Ln	Customer Move In - Read Meter, Reconnect or Turn On Service;	\$0.00	\$0.00	\$25.00	\$0.00	\$25.00	N
	5/25/2021	2555134	HC132 District Area	Meet and/or Assist Consultants or Contractors at a Water System; Check for valves and made sure they isolate area contractors needed isolated	\$48.00	\$167.00	\$1.31	\$0.00	\$216.31	N
	5/25/2021	2555322	20415 Perryoak Dr	Repair, Replace or Adjust a Water Meter Box Assembly;	\$12.00	\$34.92	\$20.45	\$0.00	\$67.37	N

Work Type / Sub Category	Date Complete	WO Number	Address	Task Details	Equipment Costs	Labor Costs	Materials/Other Service Costs	Sales Tax Total	Total Costs	B/C
	5/26/2021	2555445	6819 Kingwood Glen Dr	Customer Move Out - Read Meter, Disconnect or Turn Off Service;	\$0.00	\$0.00		\$0.00	\$25.00	Ν
	5/25/2021	2555504	20530 Perryoak Dr	Repair, Replace or Adjust a Water Meter Box Assembly;	\$12.00	\$34.92	\$20.45	\$0.00	\$67.37	Ν
	5/25/2021	2555506	8335 Atascocita Lake Way	Repair, Replace or Adjust a Water Meter Box Assembly;	\$12.00	\$34.92	\$20.45	\$0.00	\$67.37	N
	5/25/2021	2555530	8318 Bunker Bend Dr	Replace, Adjust or Reset a Water Meter Box Lid;	\$4.00	\$11.64	\$12.37	\$0.00	\$28.01	Ν
	5/25/2021	2555531	20114 Legend Oak Dr	Replace, Adjust or Reset a Water Meter Box Lid;	\$4.00	\$11.64	\$12.37	\$0.00	\$28.01	Ν
	5/25/2021	2555532	20015 Fawn Hollow Ct	Replace, Adjust or Reset a Water Meter Box Lid;	\$4.00	\$11.64	\$12.37	\$0.00	\$28.01	Ν
	5/25/2021	2555533	19731 Sweetgum Forest Dr	Replace, Adjust or Reset a Water Meter Box Lid;	\$4.00	\$11.64	\$12.37	\$0.00	\$28.01	N
	5/25/2021	2555535	7830 Lake Mist Ct	Replace, Adjust or Reset a Water Meter Box Lid;	\$4.00	\$11.64	\$12.37	\$0.00	\$28.01	Ν
	5/26/2021	2557263	20339 Acapulco Cove Dr	Investigate Water System Leak; Saw water on the road and dug around found that the curbstop was leaking made customer contact	\$8.00	\$23.28	\$0.65	\$0.00	\$31.93	N
	5/26/2021	2557264	20427 Woodsong Ct	Investigate Water System Leak; Saw water on the road and dug around found that the curbstop was leaking made customer contact	\$4.00	\$11.64	\$0.65	\$0.00	\$16.29	N
	5/26/2021	2557266	19627 Pinehurst Trail Dr	Investigate Water System Leak; Saw water on the road and dug around found that the curbstop was leaking made customer contact	\$4.00	\$11.64	\$0.65	\$0.00	\$16.29	N
	5/26/2021	2557268	20339 Acapulco Cove Dr	Relocate, Repair, Replace or Recondition Water System Asset; Replaced broken curbstop with a new, used gaskets to connect mtr flushed house and hung tag	\$12.00	\$34.92	\$52.04	\$0.00	\$98.96	N
	5/26/2021	2557269	20427 Woodsong Ct	Relocate, Repair, Replace or Recondition Water System Asset; Replaced broken curbstop with a new, used gaskets to connect mtr flushed house and hung tag	\$8.00	\$23.28	\$52.04	\$0.00	\$83.32	N
	5/26/2021	2557271	19627 Pinehurst Trail Dr	Relocate, Repair, Replace or Recondition Water System Asset; Replaced broken curbstop with a new, used gaskets to connect mtr flushed house and hung tag	\$12.00	\$34.92	\$52.04	\$0.00	\$98.96	N
	5/26/2021	2557273	20339 Acapulco Cove Dr	Repair, Replace or Adjust a Water Meter Box Assembly; Replaced broken meter box with new	\$4.00	\$11.64	\$12.37	\$0.00	\$28.01	N
	5/26/2021	2557275	20427 Woodsong Ct	Repair, Replace or Adjust a Water Meter Box Assembly; Replaced broken meter box with new	\$4.00	\$11.64	\$20.45	\$0.00	\$36.09	Ν

Work Type / Sub Category	Date Complete	WO Number	Address	Task Details	Equipment Costs	Labor Costs	Materials/Other Service Costs	Sales Tax Total	Total Costs	B/C
	5/26/2021	2557277	8139 17th Green Dr	Repair, Replace or Adjust a Water Meter Box Assembly; Replaced broken meter box with a new	\$12.00	\$34.92	\$20.45	\$0.00	\$67.37	N
	5/26/2021	2557278	19627 Pinehurst Trail Dr	Repair, Replace or Adjust a Water Meter Box Assembly; Replaced broken meter box with a new	\$4.00	\$11.64	\$20.45	\$0.00	\$36.09	N
	5/26/2021	2557411	HC132 District Area	Hang Tags in District Area (Delinquent, NSF, customer service notice, boil water notices (active & resend), VWU); District Hc132 Hang Red Bill tags	\$64.00	\$186.47	\$8.28	\$0.00	\$258.75	N
	5/26/2021	2557413	8514 Rebawood Dr	Investigate a Water System Problem; Customer had questions about smart in meter box about leak	\$8.00	\$23.31	\$0.65	\$0.00	\$31.96	N
	5/26/2021	2557438	HC132 District Area	Meet and/or Assist Consultants or Contractors at a Water System; Met with contractor and engineers	\$24.00	\$91.66	\$0.65	\$0.00	\$116.31	N
	5/26/2021	2557439	HC132 District Area	Meet and/or Assist Consultants or Contractors at a Water System; Locate valves for contractors and did a test cut off	\$120.00	\$595.82	\$0.65	\$0.00	\$716.47	N
	5/27/2021	2557549	8610 Pine Shores Dr	Customer Move Out - Read Meter, Disconnect or Turn Off Service;	\$0.00	\$0.00	\$25.00	\$0.00	\$25.00	Ν
	5/27/2021	2557550	8107 12th Fairway Ln	Customer Move Out - Read Meter, Disconnect or Turn Off Service;	\$0.00	\$0.00	\$25.00	\$0.00	\$25.00	Ν
	5/27/2021	2557889	8610 Pine Shores Dr	Customer Move In - Read Meter, Reconnect or Turn On Service;	\$0.00	\$0.00	\$25.00	\$0.00	\$25.00	Ν
	5/27/2021	2557915	8610 Pine Shores Dr	Turn On Water Service After Disconnect for Non Payment; cs email request	\$0.00	\$0.00	\$25.00	\$0.00	\$25.00	N
	5/27/2021	2558475	20314 Atascocita Shores Dr	No Water Call, Investigate Problem; cci no water	\$4.00	\$11.64	\$0.65	\$0.00	\$16.29	N
	5/27/2021	2558497	8107 12th Fairway Ln	Customer Move In - Read Meter, Reconnect or Turn On Service;	\$0.00	\$0.00	\$25.00	\$0.00	\$25.00	Ν
	5/27/2021	2558984	8030 E Club Point Dr	Investigate Water System Leak; Saw water on the road and dug around found that the curbstop was leaking made customer contact	\$4.00	\$11.64	\$0.65	\$0.00	\$16.29	Ν
	5/27/2021	2558988	8030 E Club Point Dr	Relocate, Repair, Replace or Recondition Water System Asset; Replaced broken curbstop with a new, used gaskets to connect mtr flushed house and hung tag	\$12.00	\$34.92	\$52.04	\$0.00	\$98.96	Ν
	5/27/2021	2558989	20255 Sunny Shores Dr	Replace, Adjust or Reset a Water Meter Box Lid; Replaced broken meter box lid with a new	\$4.00	\$11.64	\$12.37	\$0.00	\$28.01	N

Work Type / Sub Category	Date Complete	WO Number	Address	Task Details	Equipment Costs	Labor Costs	Materials/Other Service Costs	Sales Tax Total	Total Costs	B/C
	5/27/2021	2558991	20203 Sunny Shores Dr	Replace, Adjust or Reset a Water Meter Box Lid; Replaced broken meter box lid	\$4.00	\$11.64	\$12.37	\$0.00	\$28.01	N
	5/27/2021	2559068	19300 W Lake Houston Pkwy	Investigate Water System Leak; Leak on irr	\$16.00	\$61.11	\$0.65	\$0.00	\$77.76	N
	5/28/2021	2559069	HC132 District Area	Meet and/or Assist Consultants or Contractors at a Water System; Met with contractor to due another test cut off	\$88.00	\$488.89	\$0.65	\$0.00	\$577.54	N
	5/27/2021	2559070	HC132 District Area	District System Inspection; Search area for possible main break and sewer stoppage	\$100.00	\$336.47	\$1.96	\$0.00	\$438.43	N
	5/27/2021	2559208	HC132 District Area	Meet and/or Assist Consultants or Contractors at a Water System; *7110 fm 1960* assisted with leak	\$32.00	\$98.58	\$1.31	\$0.00	\$131.89	N
	5/28/2021	2559517	HC132 District Area	Investigate a Water System Problem; Investigate district for water main leak	\$12.00	\$53.47	\$0.65	\$0.00	\$66.12	N
	5/28/2021	2560107	HC132 District Area	Meet and/or Assist Consultants or Contractors at a Water System; Met with operators to help locate leak	\$32.00	\$122.22	\$0.65	\$0.00	\$154.87	N
	5/28/2021	2560108	HC132 District Area	Meet and/or Assist Consultants or Contractors at a Water System; Met with contractor to help fill up new lines	\$16.00	\$61.11	\$0.65	\$0.00	\$77.76	N
	5/28/2021	2560786	20314 Spoonwood Dr	Flushing of a Water System; Flushed hydrant for Dylan	\$8.00	\$23.28	\$0.65	\$0.00	\$31.93	N
	5/28/2021	2560788	20347 Allegro Shores Ln	Read Meter Only - Misread, High, Low, Reverse - From Billing Department; Read meter and emailed results to Derek	\$4.00	\$11.64	\$0.65	\$0.00	\$16.29	N
	5/28/2021	2560790	19715 Fairway Island Dr	Read Meter Only - Misread, High, Low, Reverse - From Billing Department; Read meter and emailed results to Derek	\$4.00	\$11.64	\$0.65	\$0.00	\$16.29	N
	5/28/2021	2560792	7811 Lake Mist Ct	Investigate a Water System Problem; Saw a lot of water coming out of the ground and found that main break that we were looking for call Dylan & Laura due to a customer that was saying that her house was flooded due to the main breaker assisted Crew with repairs	\$272.00	\$1,006.86	\$1.96	\$0.00	\$1,280.82	N
				General Maintenance & Repairs Total		\$10,037.61	\$6,026.95	\$0.00	\$18,930.66	
Lab Fees or Laboratory Sampling				Total						
	4/30/2021	2515494	HC132 District Area	Purchase Laboratory Services for Water System Asset;	\$0.00	\$0.00	\$346.50	\$0.00	\$346.50	N

Work Type / Sub Category	Date Complete	WO Number	Address	Task Details	Equipment Costs	Labor Costs	Materials/Other Service Costs	Sales Tax Total	Total Costs	B/C
				Lab Fees or Laboratory Sampling Total	\$0.00	\$0.00	\$346.50	\$0.00	\$346.50	
Subcontract Services										
	2/11/2021	2467340	20402 Perryoak Dr	Purchase Subcontracted Services for Construction; driveway repour	\$0.00	\$0.00	\$4,576.00	\$0.00	\$4,576.00	N
	3/25/2021	2502385	7625 Fm 1960 E	Purchase Subcontracted Services for Construction; parking lot repair	\$0.00	\$0.00	\$4,969.80	\$0.00	\$4,969.80	N
	4/30/2021	2518594	HC132 District Area	Purchase Subcontracted Services for Water System; March and April	\$0.00	\$0.00	\$1,901.22	\$0.00	\$1,901.22	Ν
	4/12/2021	2519248	8019 17th Green Dr	Purchase Subcontracted Services for Construction; Level and sod - driveway removal and repair	\$0.00	\$0.00	\$4,606.80	\$0.00	\$4,606.80	N
	4/22/2021	2526074	8218 Amber Cove Dr	Purchase Subcontracted Services for Construction;	\$0.00	\$0.00	\$1,276.00	\$0.00	\$1,276.00	Ν
				Subcontract Services Total	\$0.00	\$0.00	\$17,329.82	\$0.00	\$17,329.82	
				MW Total	\$11,341.67	\$23,865.67	\$25,166.07	\$0.00	\$60,373.41	
Maintenance, Water										
WP1										
Chemicals										
	4/20/2021	2511674	8502 Rebawood Dr	Purchase Chemicals for Water Plant;	\$0.00	\$0.00	\$1,625.91	\$0.00	\$1,625.91	N
				Chemicals Total	\$0.00	\$0.00	\$1,625.91	\$0.00	\$1,625.91	
General Maintenance & Repairs										
	5/6/2021	2540217	8502 Rebawood Dr	Investigate a Problem at a Water Plant; alarm lights	\$12.00	\$49.26	\$0.65	\$0.00	\$61.91	N
	5/18/2021	2550245	8502 Rebawood Dr	Investigate a Problem at a Water Plant; cl2 residual drop	\$12.00	\$49.26	\$0.65	\$0.00	\$61.91	N
	5/20/2021	2551472	8502 Rebawood Dr	Investigate a Problem at a Water Plant; generator run time	\$16.00	\$65.68	\$0.65	\$0.00	\$82.33	Ν
	5/28/2021	2559119	8502 Rebawood Dr	Investigate a Problem at a Water Plant; investigate increased water usage	\$40.00	\$197.04	\$0.65	\$0.00	\$237.69	N
	5/28/2021	2560278	8502 Rebawood Dr	Investigate a Problem at a Water Plant; special check	\$4.00	\$16.42	\$0.65	\$0.00	\$21.07	N
	5/30/2021	2560297	8502 Rebawood Dr	Investigate a Problem at a Water Plant; plant run time imbalance	\$8.00	\$49.26	\$0.65	\$0.00	\$57.91	N
				General Maintenance & Repairs Total	\$92.00	\$426.92	\$3.93	\$0.00	\$522.85	
Maintenance										
	5/6/2021	2519416	8502 Rebawood Dr	General Repair of a Water Plant Asset; Asset: hpt3 Task: replace probe enclosure for HPT#3	\$192.00	\$471.42	\$600.29	\$0.00	\$1,263.71	N
				Maintenance Total	\$192.00	\$471.42	\$600.29	\$0.00	\$1,263.71	
Predictive Maintenance										

Work Type / Sub Category	Date Complete	WO Number	Address	Task Details	Equipment Costs	Labor Costs	Materials/Other Service Costs	Sales Tax Total	Total Costs	В/
	5/5/2021	2529091	8502 Rebawood Dr	One Month Generator Load Test PM (Mechanical) must verify work type; Sched#: 7311 SchedType: ELEC DateSched: 05/03/21	\$48.00	\$109.12	\$2.49	\$0.00	\$159.61	N
				Predictive Maintenance Total	\$48.00	\$109.12	\$2.49	\$0.00	\$159.61	
Preventative										
Maintenance										
	5/27/2021	2529088	8502 Rebawood Dr	Three Month Communication & Alarm System PM (Electrical); Sched#: 1397 SchedType: ELEC DateSched: 05/03/21	\$64.00	\$171.17	\$12.10	\$0.00	\$247.27	1
				Preventative Maintenance Total	\$64.00	\$171.17	\$12.10	\$0.00	\$247.27	
				WP1 Total	\$396.00	\$1,178.63	\$2,244.72	\$0.00	\$3,819.35	-
WP2										
Chemicals										
	4/23/2021	2511628	19441 W Lake Houston Pkwy	Purchase Chemicals for Water Plant;	\$0.00	\$0.00	\$1,500.95	\$0.00	\$1,500.95	
			,	Chemicals Total	\$0.00	\$0.00	\$1,500.95	\$0.00	\$1,500.95	
General										
Maintenance & Repairs										
	5/10/2021	2542372	19441 W Lake	Investigate a Problem at a Water	\$24.00	\$98.52	\$0.65	\$0.00	\$123.17	
			Houston Pkwy	Plant; remove hpt flange						
	5/11/2021	2543684	19441 W Lake	Investigate a Problem at a Water Plant; take HPT down	\$32.00	\$131.36	\$0.65	\$0.00	\$164.01	
	5/12/2021	2544922	Houston Pkwy 19441 W Lake	Investigate a Problem at a Water	\$12.00	\$73.89	\$0.65	\$0.00	\$86.54	
	5/12/2021	2344922	Houston Pkwy	Plant; 2544921	\$12.00	ψ/ 3.09	\$0.03	φ0.00	400.04	ĺ
	5/18/2021	2550244	19441 W Lake	Meet and/or Assist Consultants or	\$12.00	\$49.26	\$0.65	\$0.00	\$61.91	
			Houston Pkwy	Contractors at a Water Plant; leak affecting plant						ĺ
	5/19/2021	2550249	19441 W Lake	Investigate a Problem at a Water	\$20.00	\$123.15	\$0.65	\$0.00	\$143.80	
			Houston Pkwy	Plant; autodialer called out						
	5/23/2021	2552513	19441 W Lake	Investigate a Problem at a Water	\$8.00	\$49.26	\$0.65	\$0.00	\$57.91	
	E /05 /000 /	0555500	Houston Pkwy	Plant; alarm short	* 10.00	0 05 00	* 2.25	* •••••	* ~~ ~~	L
	5/25/2021	2555538	19441 W Lake Houston Pkwy	Investigate a Problem at a Water Plant; oil dripper malfunction	\$16.00	\$65.68	\$0.65	\$0.00	\$82.33	
	5/25/2021	2555575	19441 W Lake	Cleaning at a Water Plant; Power	\$199.32	\$186.24	\$0.65	\$0.00	\$386.21	
	5/25/2021	2000010	Houston Pkwy	washed concrete and pads at water	ψ133.32	ψ100.2 4	ψ0.00	ψ0.00	ψ500.21	
			5	plant						ĺ.
				General Maintenance & Repairs	\$323.32	\$777.36	\$5.24	\$0.00	\$1,105.92	
Maintenance				Total						\vdash
	5/11/2021	2542831	19441 W Lake	General Repair of a Water Plant	\$165.00	\$332.18	\$17.94	\$0.00	\$515.12	
	5/11/2021	2072001	Houston Pkwy	Asset; Remove manway on HPT2	φ105.00	ψ002.10	ψ17.94	ψ0.00	ψυτυ. ΙΖ	l I
	5/24/2021	2552935	19441 W Lake	General Repair of a Water Plant	\$96.00	\$235.71	\$0.00	\$0.00	\$331.71	
			Houston Pkwy	Asset; Check alarm system						l I
				nuisance alarming						
				Maintenance Total	\$261.00	\$567.89	\$17.94	\$0.00	\$846.83	
Other										ſ
Maintenance										

Work Type / Sub Category	Date Complete	WO Number	Address	Task Details	Equipment Costs	Labor Costs	Materials/Other Service Costs	Sales Tax Total	Total Costs	B/C
	5/14/2021	2546000	19441 W Lake Houston Pkwy	Post Water System Repair Cleanup; Pressure wash inside of HPT #2 for inspections	\$931.25	\$588.78	\$45.29	\$0.00	\$1,565.31	Ν
				Other Maintenance Total	\$931.25	\$588.78	\$45.29	\$0.00	\$1,565.31	
Predictive Maintenance										
	5/6/2021	2529092		One Month Generator Load Test PM (Mechanical) must verify work type; Sched#: 7312 SchedType: ELEC DateSched: 05/03/21	\$64.00	\$145.50	\$2.49	\$0.00	\$211.99	N
				Predictive Maintenance Total	\$64.00	\$145.50	\$2.49	\$0.00	\$211.99	
Preventative Maintenance										
	5/27/2021	2529090	19441 W Lake Houston Pkwy	Three Month Communication & Alarm System PM (Electrical); Sched#: 1398 SchedType: ELEC DateSched: 05/03/21	\$48.00	\$128.37	\$12.10	\$0.00	\$188.47	N
				Preventative Maintenance Total	\$48.00	\$128.37	\$12.10	\$0.00	\$188.47	
				WP2 Total	\$1,627.57	\$2,207.90	\$1,584.01	\$0.00	\$5,419.47	
				WP Total	\$2,023.57	\$3,386.53	\$3,828.73	\$0.00	\$9,238.83	
				Invoice Total	\$31,293.64	\$38,415.10	\$43,415.44	\$0.00	\$113,124.18	

HC 132 Pymts for 1/1/21 - 1/31/21

Web - CC	CC ACH	CC Instapay	IVR - CC	Web - Eck	Instapay - Eck	Bank ACH	IVR - Eck	Uscan	Jreceivable	Walk ins
225	132	33	49	82	4	442	52	388	388	5

Total Payments 1800

HC 132 Pymts for 2/1/21 - 2/28/21

	Web - CC	CC ACH	CC Instapay	IVR - CC	Web - Eck	Instapay - Eck	Bank ACH	IVR - Eck	Uscan	Jreceivable	Walk ins
ſ	211	140	33	44	93	4	444	53	365	367	6

Total Payments 1760

HC 132 Pymts for 3/1/21 - 3/31/21

Web - CC	CC ACH	CC Instapay	IVR - CC	Web - Eck	Instapay - Eck	Bank ACH	IVR - Eck	Uscan	Jreceivable	Walk ins
237	139	28	35	92	11	444	48	421	380	8

Total Payments 1843

1783

HC 132 Pymts for 4/1/21 - 4/30/21

l	Web - CC	CC ACH	CC Instapay	IVR - CC	Web - Eck	Instapay - Eck	Bank ACH	IVR - Eck	Uscan	Jreceivable	Walk ins
	217	138	30	36	87	4	449	47	396	373	6

HC 132 Pymts for 5/1/21 - 5/31/21

W	/eb - CC	CC ACH	CC Instapay	IVR - CC	Web - Eck	Instapay - Eck	Bank ACH	IVR - Eck	Uscan	Jreceivable	Walk ins
	226	140	34	39	89	8	456	55	377	371	9

Total Payments 1804

Total Payments

Web - CC = Customer made a credit card payment online

CC ACH = Customers set up for recurring draft with their credit card

CC Instapay = Customer used the scan code on bill to make a payment with credit card

IVR - CC = Customer made a credit card payment by phone

Web - Eck = Customer made a payment by check online

Instapay Eck Customer used the scan code on bill to make a payment with check

Bank ACH = Customers set up for recurring draft with their bank account

IVR - Eck = Customer made a payment by check by phone

Uscan = Customer mailed in payment to PO Box on remit stub

Ureceivables Customer has set up payment through their bank and it is a wire transfer

Walk-in = Customer came in to one of our payment offices and made payment with check, cashiers check or money order

HC132 - InfraSMART (Scheduled Maintenance Asset Reliability Tracker)

14 Jun 2021 09:39:48AM CST

Go Green! Think before you print.

Sched#	District	Asset ID	Asset Description	Asset Address	Activity Code			Last Comp	Next Sched
	HC132	HC132-LS1	Harris County MUD # 132 - Lift Station # 1	Rd E		Lift Station Cleanup	1-M	5/29/2021	7/1/2021
	HC132	HC132-LS1	Harris County MUD # 132 - Lift Station # 1	Rd E		One Month Generator Load Test PM (Mechanical) must verify	1-M	5/5/2021	7/1/2021
<u>7309</u>	HC132	HC132-LS2	Harris County MUD # 132 - Lift Station # 2	7603 Kings River Pt	PM1MGENLD	One Month Generator Load Test PM (Mechanical) must verify	1-M	5/5/2021	7/1/2021
<u>7310</u>	HC132	HC132-LS3	Harris County MUD # 132 - Lift Station # 3	21310 Atascocita Point Dr	PM1MGENLD	One Month Generator Load Test PM (Mechanical) must verify	1-M	5/5/2021	7/1/2021
	HC132	HC132-WP1	Harris County MUD # 132 - Water Plant # 1	8502 Rebawood Dr		One Month Generator Load Test PM (Mechanical) must verify	1-M	5/5/2021	7/1/2021
<u>7312</u>	HC132	HC132-WP2	Harris County MUD # 132 - Water Plant # 2	19441 W Lake Houston Pkwy	PM1MGENLD	One Month Generator Load Test PM (Mechanical) must verify	1-M	5/6/2021	7/1/2021
	HC132	HC132-LS1	Harris County MUD # 132 - Lift Station # 1	Rd E	PM3MADLR	Three Month Communication & Alarm System PM (Electrical)	3-M	5/27/2021	8/1/2021
	HC132	HC132-LS1	Harris County MUD # 132 - Lift Station # 1	8411 Fm 1960 Rd E		Six Month Check Valve PM (Mechanical) must verify work type	6-M	2/1/2021	8/1/202
	HC132	HC132-LS1	Harris County MUD # 132 - Lift Station # 1	Rd E		Lift Station Cleanup	6-M	1/21/2021	8/1/202
	HC132	HC132-LS2	Harris County MUD # 132 - Lift Station # 2	Pt	PM3MADLR	Three Month Communication & Alarm System PM (Electrical)	3-M	5/27/2021	8/1/202
	HC132	HC132-LS2	Harris County MUD # 132 - Lift Station # 2	Pt		Six Month Check Valve PM (Mechanical) must verify work type	6-M	2/1/2021	8/1/2021
<u>1396</u>	HC132	HC132-LS3	Harris County MUD # 132 - Lift Station # 3	21310 Atascocita Point Dr	PM3MADLR	Three Month Communication & Alarm System PM (Electrical)	3-M	5/27/2021	8/1/202
<u>1397</u>	HC132	HC132-WP1	Harris County MUD # 132 - Water Plant # 1	8502 Rebawood Dr	PM3MADLR	Three Month Communication & Alarm System PM (Electrical)	3-M	5/27/2021	8/1/2021
<u>1398</u>	HC132	HC132-WP2	Harris County MUD # 132 - Water Plant # 2	19441 W Lake Houston Pkwy	PM3MADLR	Three Month Communication & Alarm System PM (Electrical)	3-M	5/27/2021	8/1/2021
<u>2440</u>	HC132	HC132-LS1	Harris County MUD # 132 - Lift Station # 1	8411 Fm 1960 Rd E	PM6MMECHL	Six Month Mechanical Lubrication PM (Mechanical)	6-M	5/26/2021	9/1/2021
<u>5353</u>	HC132	HC132-LS2	Harris County MUD # 132 - Lift Station # 2	7603 Kings River Pt	PM6MMECHL	Six Month Mechanical Lubrication PM (Mechanical)	6-M	3/22/2021	9/1/2021

HC132 - InfraSMART (Scheduled Maintenance Asset Reliability Tracker)

14 Jun 2021 09:39:48AM CST

Go Green! Think before you print.

Sched#	District	Asset ID	Asset Description		Activity Code		Interval	Last Comp	Next Schec
<u>2442</u>	HC132	HC132-LS3	Harris County MUD # 132 - Lift Station # 3	21310 Atascocita Point Dr	PM6MMECHL	Six Month Mechanical Lubrication PM (Mechanical)	6-M	3/22/2021	9/1/2021
	HC132	HC132-WP1	Harris County MUD # 132 - Water Plant # 1	8502 Rebawood Dr	PM6MMECHL	Six Month Mechanical Lubrication PM (Mechanical)	6-M	3/15/2021	9/1/202
	HC132	HC132-WP2	Harris County MUD # 132 - Water Plant # 2	19441 W Lake Houston Pkwy	PM6MMECHL	Six Month Mechanical Lubrication PM (Mechanical)	6-M	3/15/2021	9/1/202
<u>1546</u>	HC132	HC132-WP1	Harris County MUD # 132 - Water Plant # 1	8502 Rebawood Dr	PM3MMCHL	Three Month Mechanical Lubrication PM (Mechanical)	3-M	1/4/2021	9/1/202
<u>1547</u>	HC132	HC132-WP2	Harris County MUD # 132 - Water Plant # 2	19441 W Lake Houston Pkwy	PM3MMCHL	Three Month Mechanical Lubrication PM (Mechanical)	3-M	6/7/2021	9/1/202
	HC132	HC132-LS2	Harris County MUD # 132 - Lift Station # 2	Pt		Lift Station Cleanup	6-M	4/24/2021	10/1/202
	HC132	HC132-LS3	Harris County MUD # 132 - Lift Station # 3	Point Dr		Lift Station Cleanup	6-M	4/28/2021	10/1/202
	HC132	HC132-LS1	Harris County MUD # 132 - Lift Station # 1	Rd E	Y	Annual Infrared Survey PM (Electrical) must verify work type	12-M	11/16/2020	11/1/202
<u>3152</u>	HC132	HC132-LS2	Harris County MUD # 132 - Lift Station # 2	7603 Kings River Pt	Y	Annual Infrared Survey PM (Electrical) must verify work type	12-M	11/16/2020	11/1/202
<u>3153</u>	HC132	HC132-LS3	Harris County MUD # 132 - Lift Station # 3	21310 Atascocita Point Dr	PM12MIFRSR Y	Annual Infrared Survey PM (Electrical) must verify work type	12-M	11/16/2020	11/1/202
<u>3154</u>	HC132	HC132-WP1	Harris County MUD # 132 - Water Plant # 1	8502 Rebawood Dr	PM12MIFRSR Y	Annual Infrared Survey PM (Electrical) must verify work type	12-M	11/24/2020	11/1/202
	HC132	HC132-WP2	Harris County MUD # 132 - Water Plant # 2	19441 W Lake Houston Pkwy	Y	Annual Infrared Survey PM (Electrical) must verify work type	12-M	11/12/2020	11/1/202
<u>5069</u>	HC132	HC132-LS1	Harris County MUD # 132 - Lift Station # 1	8411 Fm 1960 Rd E		Annual Transfer Switch PM (Electrical) must verify work type	12-M	2/7/2020	2/1/202
	HC132	HC132-LS2	Harris County MUD # 132 - Lift Station # 2	Pt		Annual Transfer Switch PM (Electrical) must verify work type	12-M	3/12/2021	2/1/202
<u>5071</u>	HC132	HC132-LS3	Harris County MUD # 132 - Lift Station # 3	21310 Atascocita Point Dr		Annual Transfer Switch PM (Electrical) must verify work type	12-M	3/12/2021	2/1/202
<u>5072</u>	HC132	HC132-WP1	Harris County MUD # 132 - Water Plant # 1	8502 Rebawood Dr	PM12MTRSW	Annual Transfer Switch PM (Electrical) must verify work type	12-M	3/12/2021	2/1/202

HC132 - InfraSMART (Scheduled Maintenance Asset Reliability Tracker)

14 Jun 2021 09:39:48AM CST

Go Green! Think before you print.

Sched#	District	Asset ID	Asset Description	Asset Address	Activity Code	Activity Description	Interval	Last Comp	Next Sched
<u>5073</u>	HC132	HC132-WP2	Harris County MUD # 132 - Water Plant # 2	19441 W Lake Houston Pkwy	PM12MTRSW	Annual Transfer Switch PM (Electrical) must verify work type	12-M	3/12/2021	2/1/2022
<u>2713</u>	HC132	HC132-LS1	Harris County MUD # 132 - Lift Station # 1	8411 Fm 1960 Rd E	PM12MSUBP M	Annual Submersible Pump PM (Mechanical) must verify work type	12-M	4/14/2021	3/1/2022
<u>3635</u>	HC132	HC132-LS1	Harris County MUD # 132 - Lift Station # 1	8411 Fm 1960 Rd E	PM12MMCHL		12-M	5/26/2021	3/1/2022
<u>3645</u>	HC132	HC132-LS1	Harris County MUD # 132 - Lift Station # 1	8411 Fm 1960 Rd E	PM12MGENL DEL	Annual Generator Electrical Load Test for a Generator	12-M	3/25/2020	3/1/2022
<u>3115</u>	HC132	HC132-LS2	Harris County MUD # 132 - Lift Station # 2	7603 Kings River Pt	PM12MSUBP M	Annual Submersible Pump PM (Mechanical) must verify work type	12-M	3/15/2021	3/1/2022
<u>3636</u>	HC132	HC132-LS2	Harris County MUD # 132 - Lift Station # 2	7603 Kings River Pt	PM12MMCHL	Annual Mechanical Lubrication PM (Mechanical)	12-M	3/24/2021	3/1/2022
<u>3646</u>	HC132	HC132-LS2	Harris County MUD # 132 - Lift Station # 2	7603 Kings River Pt	PM12MGENL DEL		12-M	3/30/2021	3/1/2022
<u>3118</u>	HC132	HC132-LS3	Harris County MUD # 132 - Lift Station # 3	21310 Atascocita Point Dr	PM12MSUBP M	Annual Submersible Pump PM (Mechanical) must verify work type	12-M	3/15/2021	3/1/2022
<u>3637</u>	HC132	HC132-LS3	Harris County MUD # 132 - Lift Station # 3	21310 Atascocita Point Dr	PM12MMCHL	Annual Mechanical Lubrication PM (Mechanical)	12-M	3/24/2021	3/1/2022
<u>3647</u>	HC132	HC132-LS3	Harris County MUD # 132 - Lift Station # 3	21310 Atascocita Point Dr	PM12MGENL DEL	Annual Generator Electrical Load Test for a Generator	12-M	3/30/2021	3/1/202
<u>3638</u>	HC132	HC132-WP1	Harris County MUD # 132 - Water Plant # 1	8502 Rebawood Dr	PM12MMCHL	Annual Mechanical Lubrication PM (Mechanical)	12-M	3/23/2021	3/1/2022
	HC132	HC132-WP1	Harris County MUD # 132 - Water Plant # 1	8502 Rebawood Dr	PM12MGENL DEL	Annual Generator Electrical Load Test for a Generator	12-M	3/29/2021	3/1/2022
<u>3639</u>	HC132	HC132-WP2	Harris County MUD # 132 - Water Plant # 2	19441 W Lake Houston Pkwy	PM12MMCHL	Annual Mechanical Lubrication PM (Mechanical)	12-M	3/23/2021	3/1/2022
<u>3651</u>	HC132	HC132-WP2	Harris County MUD # 132 - Water Plant # 2	19441 W Lake Houston Pkwy	PM12MGENL DEL	Annual Generator Electrical Load Test for a Generator	12-M	3/26/2021	3/1/2022
<u>3101</u>	HC132	HC132-LS1	Harris County MUD # 132 - Lift Station # 1	8411 Fm 1960 Rd E	PM12MESCN	Annual Electrical System & MCC PM (Electrical)	12-M	4/15/2021	4/1/2022
<u>3102</u>	HC132	HC132-LS2	Harris County MUD # 132 - Lift Station # 2		PM12MESCN	Annual Electrical System & MCC PM (Electrical)	12-M	4/2/2021	4/1/2022

HC132 - InfraSMART (Scheduled Maintenance Asset Reliability Tracker)

14 Jun 2021 09:39:48AM CST

Go Green! Think before you print.

Sched#	District	Asset ID	Asset Description	Asset Address	Activity Code	Activity Description	Interval	Last Comp	Next Sched
<u>3103</u>	HC132	HC132-LS3	Harris County MUD # 132 - Lift	21310 Atascocita	PM12MESCN	Annual Electrical System	12-M	4/2/2021	4/1/2022
			Station # 3	Point Dr		& MCC PM (Electrical)			
<u>3104</u>	HC132	HC132-WP1	Harris County MUD # 132 -	8502 Rebawood	PM12MESCN	Annual Electrical System	12-M	4/13/2021	4/1/2022
			Water Plant # 1	Dr		& MCC PM (Electrical)			
<u>3291</u>	HC132	HC132-WP1	Harris County MUD # 132 -	8502 Rebawood	PM12MCHMF	Annual Chemical Feed	12-M	5/4/2021	4/1/2022
			Water Plant # 1	Dr	D	System PM			
						(Chlorination) must verify			
<u>3105</u>	HC132	HC132-WP2	Harris County MUD # 132 -	19441 W Lake	PM12MESCN	Annual Electrical System	12-M	4/14/2021	4/1/2022
			Water Plant # 2	Houston Pkwy		& MCC PM (Electrical)			
<u>3292</u>	HC132	HC132-WP2	Harris County MUD # 132 -	19441 W Lake	PM12MCHMF	Annual Chemical Feed	12-M	5/4/2021	4/1/2022
			Water Plant # 2	Houston Pkwy	D	System PM			
						(Chlorination) must verify			

Harris County Munic	ipal Utility Dist	rict No. 13	32
DISPOSITION	First Call Resolution	Number of Calls	Percentage
Do Not Select	1	40	2.50%
MVI	8	15	53.33%
Service Outages/Leaks	8	14	57.14%
Billing Inquiries	1	10	10.00%
Water Quality Concern	7		87.50%
Delinquency	1	5	20.00%
MVO	1	5	20.00%
General Account Inquires	2	4	50.00%
Call Back no Answer	1	3	33.33%
MVI/MVO	0	3	0.00%
New Service/Follow-Up	1	3	33.33%
IVR/AVR Payment Inquiries	1	1	100.00%
Miscellaneous	1	1	100.00%
Reread	0	1	0.00%
Smart Meter Inquiries	1	1	100.00%
Adjustment Requests			
Escalation			
Misapplied Payment			
Password Reset			
Policy Dispute			
Tax Assessor			
Trash Inquiry			
[None]	15	36	41.67%
TOTAL	49	150	32.67%

Sample ID	PWSID	PWS Name	Sample Site	County	Collection Date	Collection Time	Collector	Analysis Time	System Type	Sample Type	Source	Chlorine mg/L	Total Coliform	E. coli
5210529	1010616	HC MUD 132	7722 Twelth Fairway	Harris	05/05/21	12:24	RD	18:00	Public	Distribution	Well	2.30	not found	not found
5210530	1010616	HC MUD 132	20327 Sunny Shore	Harris	05/05/21	12:31	RD	18:00	Public	Distribution	Well	1.43	not found	not found
5210531	1010616	HC MUD 132	20335 Atascocita Shores	Harris	05/05/21	12:39	RD	18:00	Public	Distribution	Well	1.69	not found	not found
5210532	1010616	HC MUD 132	8338 Bunker Bend	Harris	05/05/21	12:46	RD	18:00	Public	Distribution	Well	1.56	not found	not found
5210533	1010616	HC MUD 132	8702 Summit Pines	Harris	05/05/21	12:53	RD	18:00	Public	Distribution	Well	1.59	not found	not found
5212149	1010616	HC MUD 132	7722 Twelfth Fairway	Harris	05/17/21	11:07	RD	18:00	Public	Distribution	Well	1.40	not found	not found
5212150	1010616	HC MUD 132	Woods on Fairway 16	Harris	05/17/21	11:15	RD	18:00	Public	Distribution	Well	1.73	not found	not found
5212151	1010616	HC MUD 132	8602 Pine Shores	Harris	05/17/21	11:23	RD	18:00	Public	Distribution	Well	1.67	not found	not found
5212152	1010616	HC MUD 132	8702 Summit Pines	Harris	05/17/21	11:31	RD	18:00	Public	Distribution	Well	1.72	not found	not found
5212161	1010616	HC MUD 132	7068 FM 1960 24 Fitness	Harris	05/17/21	12:43	RD	18:00	Public	Distribution	Well	1.71	not found	not found



ENGINEER'S REPORT

Date: June 16, 2021

To: Harris County MUD No. 132 Board of Directors

From: Nicholas N. Bailey, P.E. BGE, Inc.

- 6. Approve Engineer's Report:
- a. Annual Tank Evaluations: Update

Tank	Next	Age/Last	Comments
	Evaluation	Recoat	
WP2 welded GST	N/A	2011/2012	2020: Interior and exterior inspected. Consider full rehab in winter 2021-2022.
WP1 HPT1	Aug-21	1997/2018	2020: Exterior and interior. Good overall condition.
WP1 HPT3	Aug-21	2010/2018	2020: Exterior and interior. Good overall condition.
WP1 bolted GST	Aug-21	1996/2018	2020: Exterior and interior. Fair overall condition.
WP2 HPT1	Oct-21	2014/2014	2020: Exterior and interior. Fair overall condition. No corrective action recommended at this time.
WP1 HPT2	N/A	1998/2010	2020: Exterior and interior. Fair overall condition. Consider full rehab within next three years.
WP2 bolted GST	Sep-21	1994/Unknown	2020: Overall fair exterior condition with mild corrosion present. Exterior inspection only.
WP1 welded GST	Sep-21	2010/2010	2020: Exterior only. Fair overall condition.
WP2 HPT2	TBD	2019	Installed in October 2019

We will begin performing the annual tank inspections this summer. We are also moving forward on design of rehabilitation of the WP2 welded GST and WP1 HPT2.

b. Capital Improvement Projects:

A schedule for the current projects is attached.

Engineer's Report Harris County MUD No. 132 June 16, 2021 Page 2 of 4

i. Waterline Replacement, Phase 2: ACTION ITEM

The contractor, Android Construction Services, LLC, continues waterline installation on Atascocita Shores Drive. We are presenting and recommending payment of Pay Estimate No. 2 in the amount of **\$66,228.20** to Android Construction Services, LLC (copy attached).

The scope of Phase 2 includes replacement of the waterlines in the Pinehurst of Atascocita Sect 2, Atascocita Villas Sect 1, Club Point at Pinehurst of Atascocita Sect 3, and Atascocita Shores Section 2 platted subdivision sections.

ii. Waterline Replacement, Phase 3: Update

We have submitted the construction plans to Harris County and City of Houston for review. Their review and approval should take several months. The scope of Phase 3 includes Pinehurst of Atascocita Section 1, Pinehurst of Atascocita Section 9, and Golf Villas of Atascocita (Pinehurst of Atascocita Section 3, Reserve A).

iii. Rehabilitation of Lift Station Nos. 2 and 3: Update

The contractor (T. Gray Utility & Rehab) has started bypass pumping at Lift Station No. 3 and is moving forward with the rehab work, including replacement of the control panel. We do not have a pay estimate to present this month.

iv. Rehabilitation of Water Plant Facilities: Update

We have started design work on the rehabilitation of the Welded Ground Storage Tank (GST) at Water Plant No. 2 (WP2) and the Hydropneumatic Tank No. 2 (HPT2) at Water Plant No. 1 (WP1). We anticipate being ready to advertise the project for bids this fall so that the work can be performed this upcoming winter.

v. Auxiliary Generator at Lift Station No. 1: ACTION ITEM

We are still holding the bids received on March 31, with the lowest bid submitted by C.F. McDonald Electric in the amount of \$278,469.00. They have told us that they will honor their bid amount through June. The scope includes a new natural gas generator and automatic transfer switch, as well as removal and replacement of the concrete pad. Engineer's Report Harris County MUD No. 132 June 16, 2021 Page 3 of 4

c. Additional Drainage Areas: Update

Below is our list of areas of potential drainage improvements:

- Pinehurst of Atascocita Sect 1 Drainage Improvements As discussed last month, we will move forward with advertising for bids the project for drainage improvements involving swales (no pipe) across Point Holes 8 and 9, which will help take flow out of the Sunny Shores drainage system. The improvements would require removal of trees at a couple of locations, and we need to coordinate this with Ryan and Ken from the golf course. We should also consider making improvements to the downstream areas, including cleaning out and mowing the channel east of Point Hole 2, and upsizing the culvert pipe at the golf cart crossing to its south.
- Storm Sewer on Kings River Point WadeCon, LLC performed their investigation last month on the outfall pipe into the lake. Their opinion is that the bottom of the corrugated metal outfall pipe has eroded and should be replaced. I am confirming that this would cause the issue being reported, which mostly consists of sinkholes above the outfall pipe near the manhole.
- 3. Golf Course at Spoonwood Drive and Atascocita Shore Stuckey's mobilized last week to start the work on the east side (Pinehurst Hole 6) and west side (Pinehurst Hole 7) of Spoonwood as previously approved. The golf course has removed the dead trees along the berm behind the Pinehurst Hole 6 green.
- 4. Shores Hole Nos. 4 and 5 Last year, Stuckey's provided the attached proposal in the amount of \$3,176.24 for removal of a line of trees and vegetation along both sides of Shores Hole No. 5, behind the houses on the east side of Kings Crown Ct. Don has expressed concern about drainage around the pond and existing inlet to its east during heavy rainfall events. That inlet drains to the east (to Tamarron Drive) through a 30" storm sewer pipe, which has limited capacity.

d. AWIA 2018 Requirements: Update

Following approval at last month's meeting, we will certify to the EPA completion of the Risk and Resilience Assessment (RRA) by the June 30 deadline. as part of the AWIA 2018 requirements.

e. Atascocita Joint Operations Board: Update

The board met on Tuesday. Design on rehabilitation work on the WWTP continues, and it was recommended that the board approve a revised Storm Water Pollution Prevention Plan.

Engineer's Report Harris County MUD No. 132 June 16, 2021 Page 4 of 4

- f. Development Plan Reviews: No Update
- g. Review and Authorize Capacity Commitments: No Update

ACTION ITEMS:

- 1. Approve Pay Estimate No. 2 to Android Construction Services, LLC for the Waterline Replacement, Phase 2.
- 2. Consider bids received from Auxiliary Generator at Lift Station No. 1.



June 7, 2021

Harris County MUD No. 132 c/o Myrtle Cruz Inc 3401 Louisiana Street, Suite 400 Houston, Texas 77002

Attention: Karrie Kay

Re: Pay Estimate No. 2 Harris County MUD 132 Waterline Replacement Phase 2 BGE Job No. 7587-00

Dear Ms. Kay:

Enclosed herewith is Pay Estimate No. 2 from Android Construction Services, LLC for work performed on the referenced project for the period indicated. I have reviewed the quantities completed and submitted for payment, and recommend that this estimate be processed for payment. The enclosed estimate is for your further handling and processing.

Should you have any questions regarding this pay estimate, please contact me at 281-558-8700.

Sincerely,

Gary L. Goessler, PE Project Manager, Construction Management

TBPE Registration No. F-1046

cc: Joe Gordin – Android Construction Services, LLC Kathleen Ellison – Norton Rose Fulbright US LLP Jane Maher – Norton Rose Fulbright US LLP Nick Bailey, PE – BGE Kyle Adams, PE – BGE

G:\TXH\Projects\Districts\HCMUD132\7587-00_WL_Replacement_PH2\LD\03_Constr\07_Pay_Est\PE2.dock

Waterline Replacement Phase 2

Owner:	Harris County MUD No. 132 c/o Myrtle Cruz Inc 3401 Louisiana Street, Suite 400 Houston, Texas 77002		Contractor:	Android Cor 16195 S Hw Angleton, Te				
	Attention:	Kar	пе Кау			Attention:	Joe Gord	in
Pay Estima	ite No.	2			BGE Job No		7587-00	
Original Co	ntract Amount:	\$	1,875,397.00		Estimate Per	iod:	04/12/21	- 05/31/21
Change On	ders:	\$	-		Contract Dat	e:	March 29	, 2021
Current Co	ntract Amount:	\$	1,875,397.00		Notice to Pro	ceed:	April 12, 2	2021
Completed	to Date:	\$	126,723.00		Contract Tim	e:		210 Calendar Days
Retainage	10%	\$	12,672.30		Time Charge	d:		50 Calendar Days
Balance:		\$	114,050.70		Approved Ex	tensions:		0 Calendar Days
Less Materi	ials on Hand;	\$	(47,822.50)		Time Remain	ning:		160 Calendar Days
Current Pay	ment Due:	\$	66,228.20					

Recommended for Approval:

6/7/21

Gary L. Goessler, PE Project Manager, Construction Management TBPE Registration No. F-1046



PROPOSAL Kings Crown Ct. Back Lot Easement

August 20, 2020

HC MUD 132 C/O: Norton Rose Fulbright 1301 McKinney St, STE 5100 Houston, TX 77010 - 3031

Total	\$3,176.24
Sales Tax (Not Included)	N/A

Sincerely,

SHANE STUCKEY President

> EXCLUDING ACTS OF UNCONTROLLABLE WEATHER, AND ASSUMING PROPER MAINTENANCE AFTER THE JOB, WE GUARANTEE OUR CLIENTS A SUCCESSFUL STAND OF GRASS

> > *This proposal assumes ONE free mobilization, additional mobilizations at \$300,00* **Proposal does not include long-term watering or maintenance of the project unless otherwise noted**

THIS PROPOSAL WILL BE HONORED BY STUCKEY'S IF ACCEPTED WITHIN THIRTY (30) CALENDAR DAYS

Accepted this	day of	2020
Firm:		
Signature:		

TAX EXEMPT	YES	NO
Title:		
Print Name:		

P.O. Box 1204 Magnolia, Texas 77353

www.4stuckeys.com

